PLAN SET 7 TYPICAL CROSS SECTION

	EAST WEST LINK DRAWING REGISTER						
DWG NUMBER	DRAWING TITLE	CURRENT REVISION	DA	ΓE Αľ	ND RI	EVIS	ION
			1/12/2016	14/12/2016	7/04/2017	23/05/2017	27/06/2017
	PLAN SET 7 - TYPICAL CROSS SECTION						
AEE-C-002	ROAD ALIGNMENT - TYPICAL CROSS SECTION - DRAWING INDEX	2	0	1			2
AEE-C-300	ROAD ALIGNMENT - TYPICAL CROSS SECTION - SECTION MARKER	2	0	1			2
AEE-C-301	ROAD ALIGNMENT - TYPICAL CROSS SECTION - SHEET 1	1	0				1
AEE-C-302	ROAD ALIGNMENT - TYPICAL CROSS SECTION - SHEET 2	1	0				1
AEE-C-303	ROAD ALIGNMENT - TYPICAL CROSS SECTION - SHEET 3	1	0				1
AEE-C-304	ROAD ALIGNMENT - TYPICAL CROSS SECTION - SHEET 4	1	0				1
AEE-C-305	ROAD ALIGNMENT - TYPICAL CROSS SECTION - SHEET 5	1	0				1
AEE-C-306	ROAD ALIGNMENT - TYPICAL CROSS SECTION - SHEET 6	1	0				1
AEE-C-307	ROAD ALIGNMENT - TYPICAL CROSS SECTION - SHEET 7	1	0				1
AEE-C-308	ROAD ALIGNMENT - TYPICAL CROSS SECTION - SHEET 8	1	0				1
AEE-C-309	ROAD ALIGNMENT - TYPICAL CROSS SECTION - SHEET 9	1	0				1
AEE-C-310	ROAD ALIGNMENT - TYPICAL CROSS SECTION - SHEET 10	1	0				1
AEE-C-311	ROAD ALIGNMENT - TYPICAL CROSS SECTION - SHEET 11	1	0				1
AEE-C-312	ROAD ALIGNMENT - TYPICAL CROSS SECTION - SHEET 12	1	0				1
AEE-C-313	ROAD ALIGNMENT - TYPICAL CROSS SECTION - SHEET 13	1	0				1
AEE-C-314	ROAD ALIGNMENT - TYPICAL CROSS SECTION - SHEET 14	1	0				1
AEE-C-315	ROAD ALIGNMENT - TYPICAL CROSS SECTION - CAPTAIN SPRINGS ROAD - SHEET 15	1	0				1
AEE-C-316	ROAD ALIGNMENT - TYPICAL CROSS SECTION - PORTS LINK - SHEET 16	1	0				1
AEE-C-317	ROAD ALIGNMENT - TYPICAL CROSS SECTION - GREAT SOUTH ROAD INTERSECTION - SHEET 17	1		0			1
AEE-C-321	GEOTECHNICAL - EMBANKMENT TYPICAL CROSS SECTION - SHEET 1	1	0				1
AEE-C-322	GEOTECHNICAL - EMBANKMENT TYPICAL CROSS SECTION - SHEET 2	1	0				1
AEE-C-323	GEOTECHNICAL - EMBANKMENT TYPICAL CROSS SECTION - SHEET 3	1	0				1
AEE-C-324	GEOTECHNICAL - EMBANKMENT TYPICAL CROSS SECTION - SHEET 4	1	0				1

2	BOARD OF INQUIRY	RT	NN	JC	27.06.2017
1	ISSUED FOR CONSENT - GSR GRADE SEPARATION	AR	NN*	PK*	14.12.2016
0	ISSUED FOR CONSENT	AR	NN*	PK*	01.12.2016
No.	Issued Status	Drawn	Check'd	App'd	Date

DISCLAIMER
This drawing is for the purpose of supporting applications under the RMA for resource consents and designations. All information shown is subject to final design. Areas and measurements are subject to survey.

Where the designs conflict with conditions the conditions we prevail. This Drawing must not be used for construction.



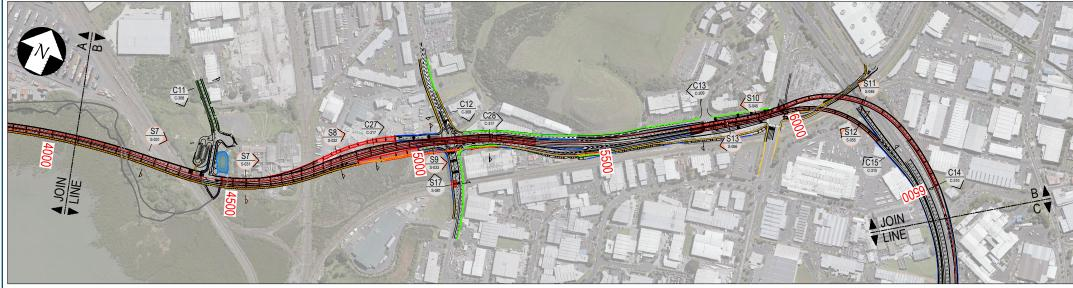
East West Link

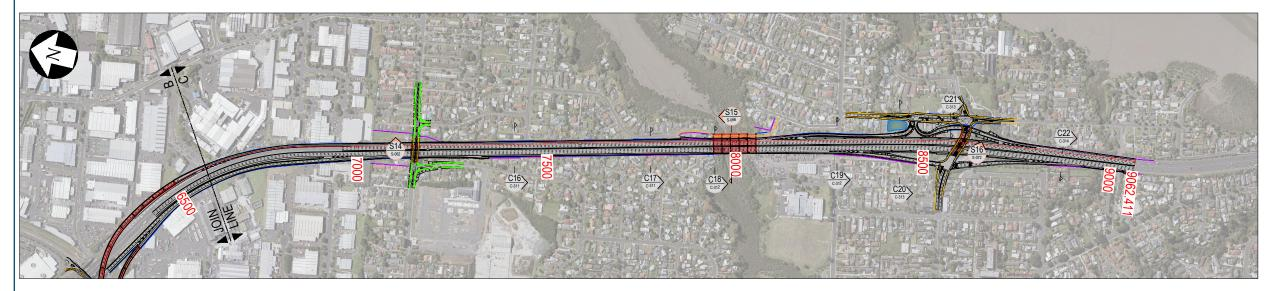
Drawn	A RAM	Drafting Check J MURA	AHIDY	Reviewed Design Manager		Approved Alliance Manager
Design		Design Check	ALUDY	N NANCEKIV	ELL.	J CALDWELL
	A RAM	J MUR/	AHIDY	27.06.17		27.06.17
Scale:	Original Scale (A1)	Reduced Scale (A3)	AS SH	HOWN	Contra	PA4014

* TYPICAL CROSS SECTION DRAWING INDEX

AEE-C-002







| 2 | BOARD OF INQUIRY | RT | NN | JC | 27.06.2017 | | 1 | ISSUED FOR CONSENT - GSR GRADE SEPARATION | AR | NN* | PK* | 14.12.2016 | | 0 | ISSUED FOR CONSENT | AR | NN* | PK* | 01.12.2016 | | No. | Issued Status | Drawn | Check'd | App'd | Date |

DISCLAIMER

This drawing is for the purpose of supporting applications under the RMA for resource consents and designations.

All information shown is subject to final design.

Areas and measurements are subject to survey.

Where the designs conflict with conditions the conditions will prevail. This Drawing must not be used for construction

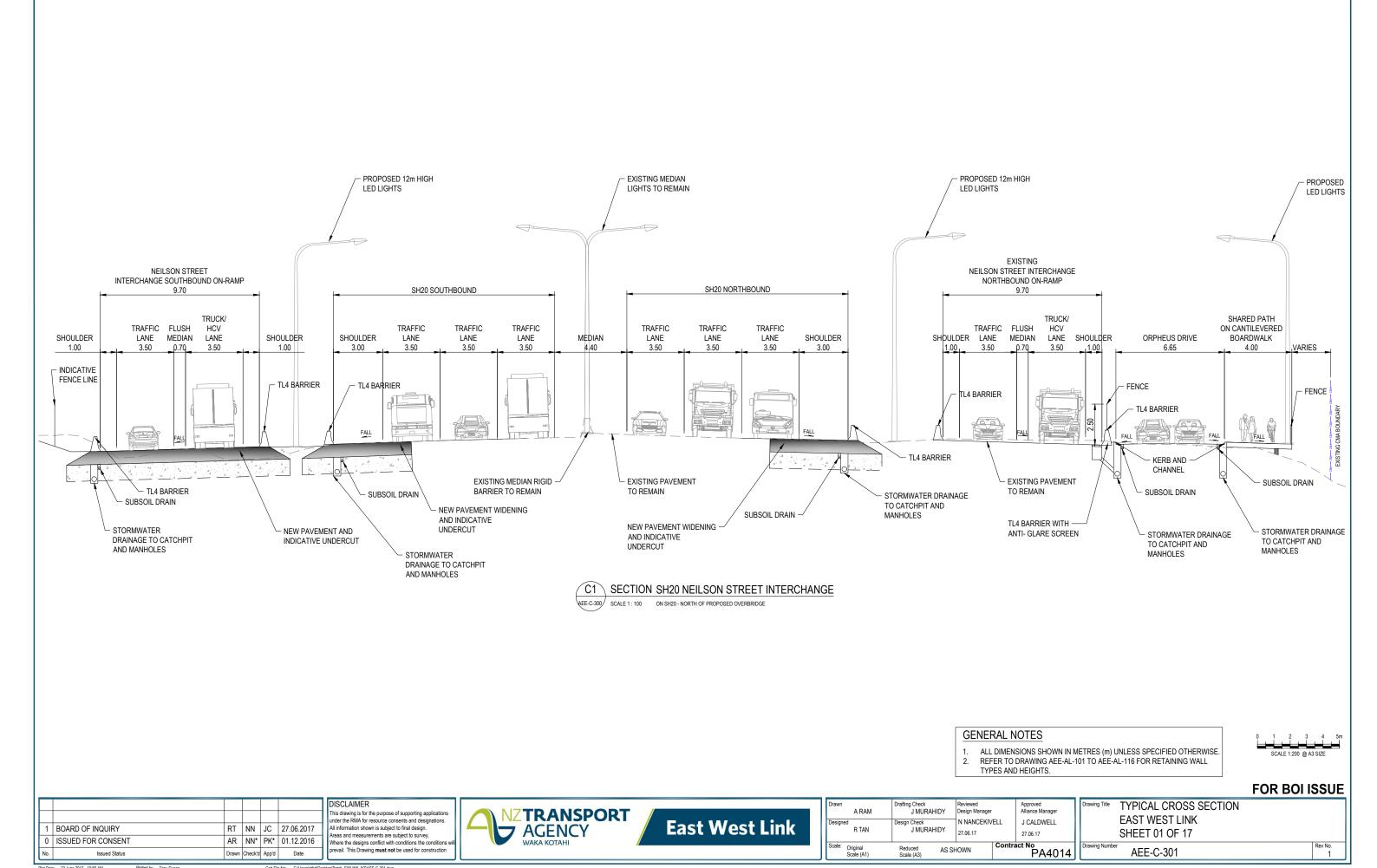


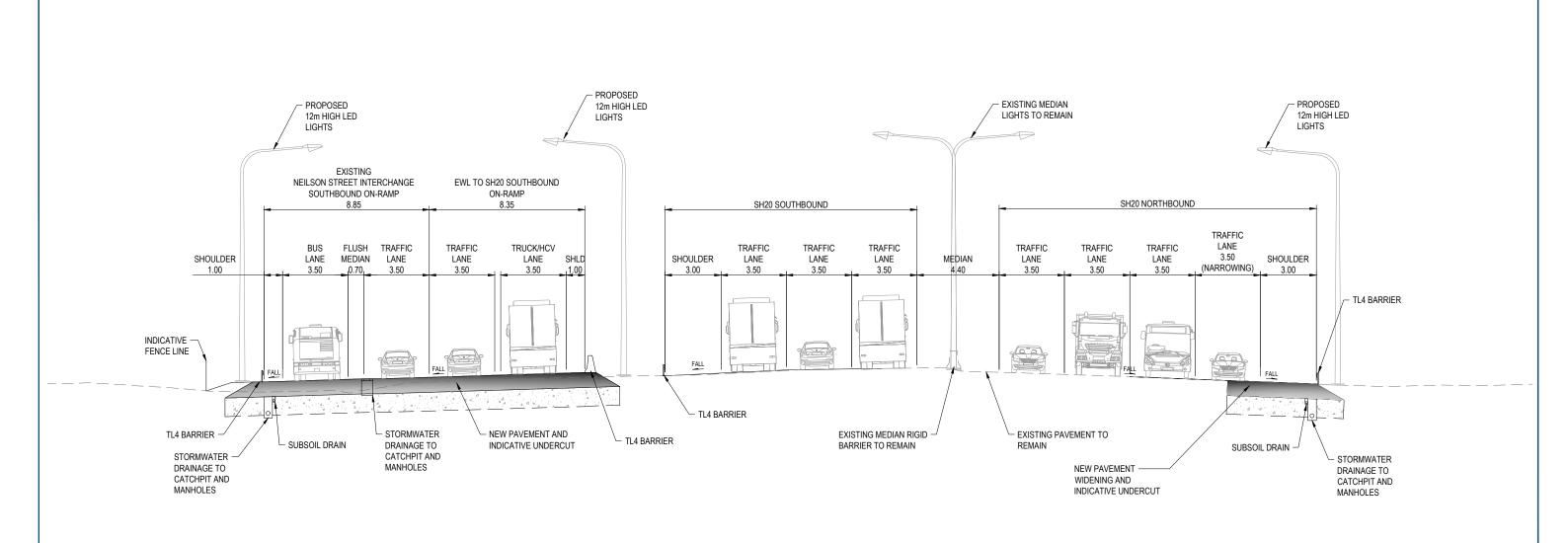
East West Link

awn	Drafting Check J MURAHIDY	Reviewed	Approved
A RAM		Design Manager	Alliance Manager
esigned	Design Check J MURAHIDY	N NANCEKIVELL	J CALDWELL
R TAN		27.06.17	27.06.17
cale: Original Scale (A1)	Reduced AS SI Scale (A3)	HOWN	PA4014

Drawing Title TYPICAL CROSS SECTION SECTION MARKER

Drawing Number AEE-C-300 Rev No. 2







 ALL DIMENSIONS SHOWN IN METRES (m) UNLESS SPECIFIED OTHERWISE.
 REFER TO DRAWING AEE-AL-101 TO AEE-AL-116 FOR RETAINING WALL TYPES AND HEIGHTS.



FOR BOI ISSUE

						1
]
1	BOARD OF INQUIRY	RT	NN	JC	27.06.2017	1
0	ISSUED FOR CONSENT	AR	NN*	PK*	01.12.2016	
No.	Issued Status	Drawn	Check'd	App'd	Date	

This drawing is for the purpose of supporting applications under the RMA for resource consents and designations. All information shown is subject to final design.

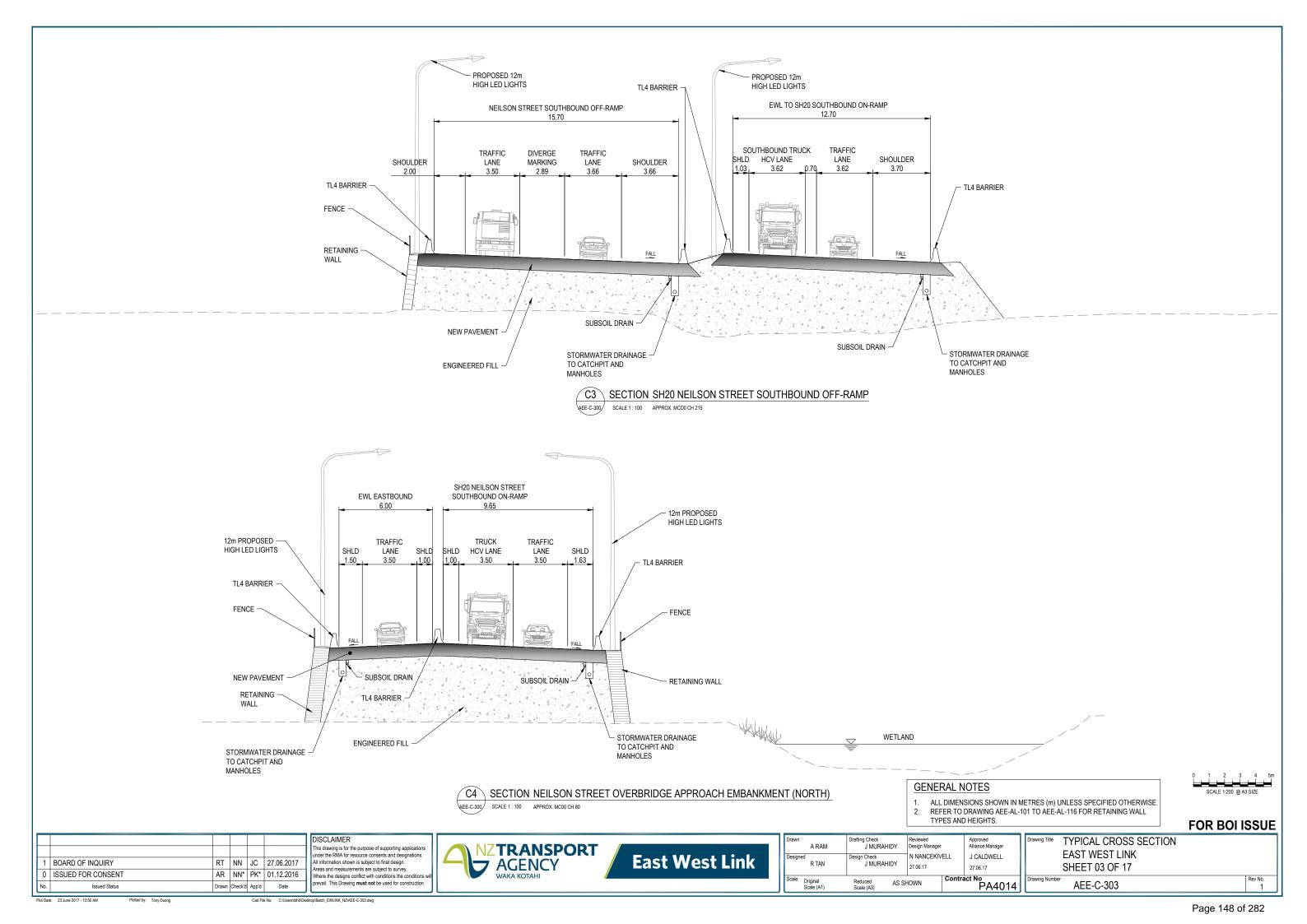
Areas and measurements are subject to survey.

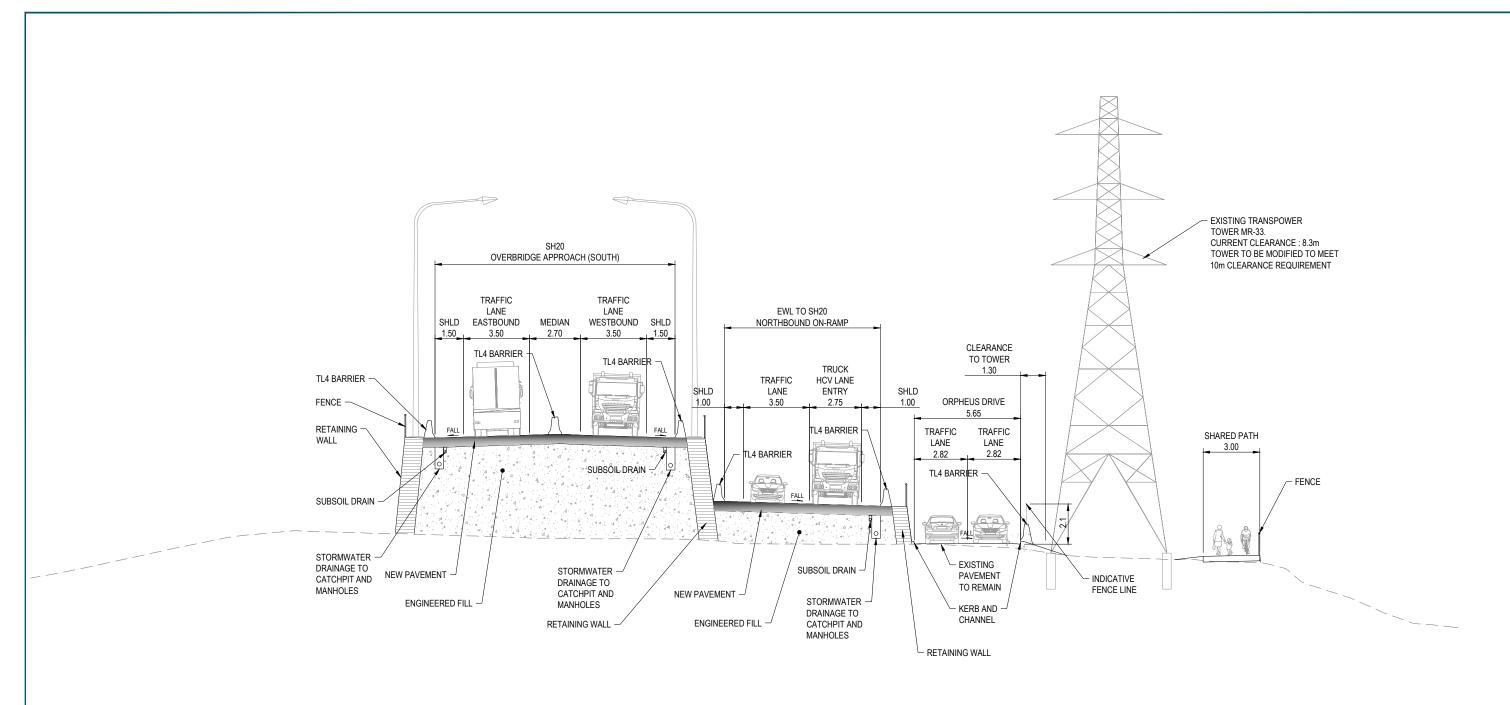
Where the designs conflict with conditions the conditions will prevail. This Drawing must not be used for construction



Drawn	Drafting Check J MURAHIDY	Reviewed	Approved
A RAM		Design Manager	Alliance Manager
Designed	Design Check	N NANCEKIVELL	J CALDWELL
R TAN	J MURAHIDY	27.06.17	27.06.17
Scale: Original Scale (A1)	Reduced AS SH Scale (A3)	OMN	PA4014

	I OIL DO
Drawing Title TYPICAL CROSS SECTION	
EAST WEST LINK	
SHEET 02 OF 17	
Drawing Number AEE-C-302	





C5 SECTION NEILSON STREET OVERBRIDGE APPROACH EMBANKMENT (SOUTH) AEE-C-300 SCALE 1:100 APPROX. MC00 CH 330

GENERAL NOTES

ALL DIMENSIONS SHOWN IN METRES (m) UNLESS SPECIFIED OTHERWISE. REFER TO TYPES AN

TO DRAWING AEE-AL-101 TO AEE-AL-116 FOR RETAINING WALL	
AND HEIGHTS.	

FOR BOI ISSUE

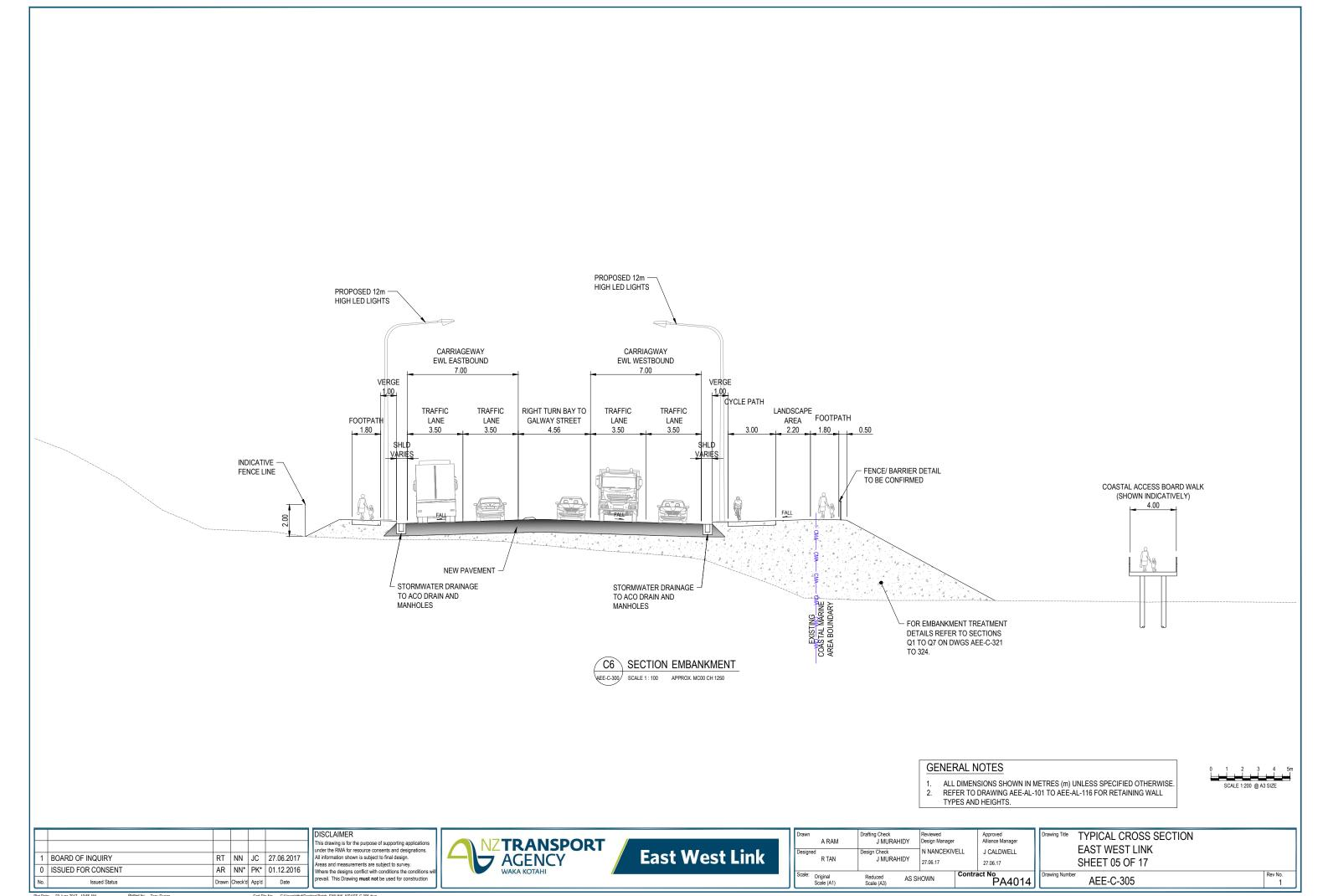
1	BOARD OF INQUIRY	RT	NN	JC	27.06.2017
0	ISSUED FOR CONSENT	AR	NN*	PK*	01.12.2016
No.	Issued Status	Drawn	Check'd	App'd	Date

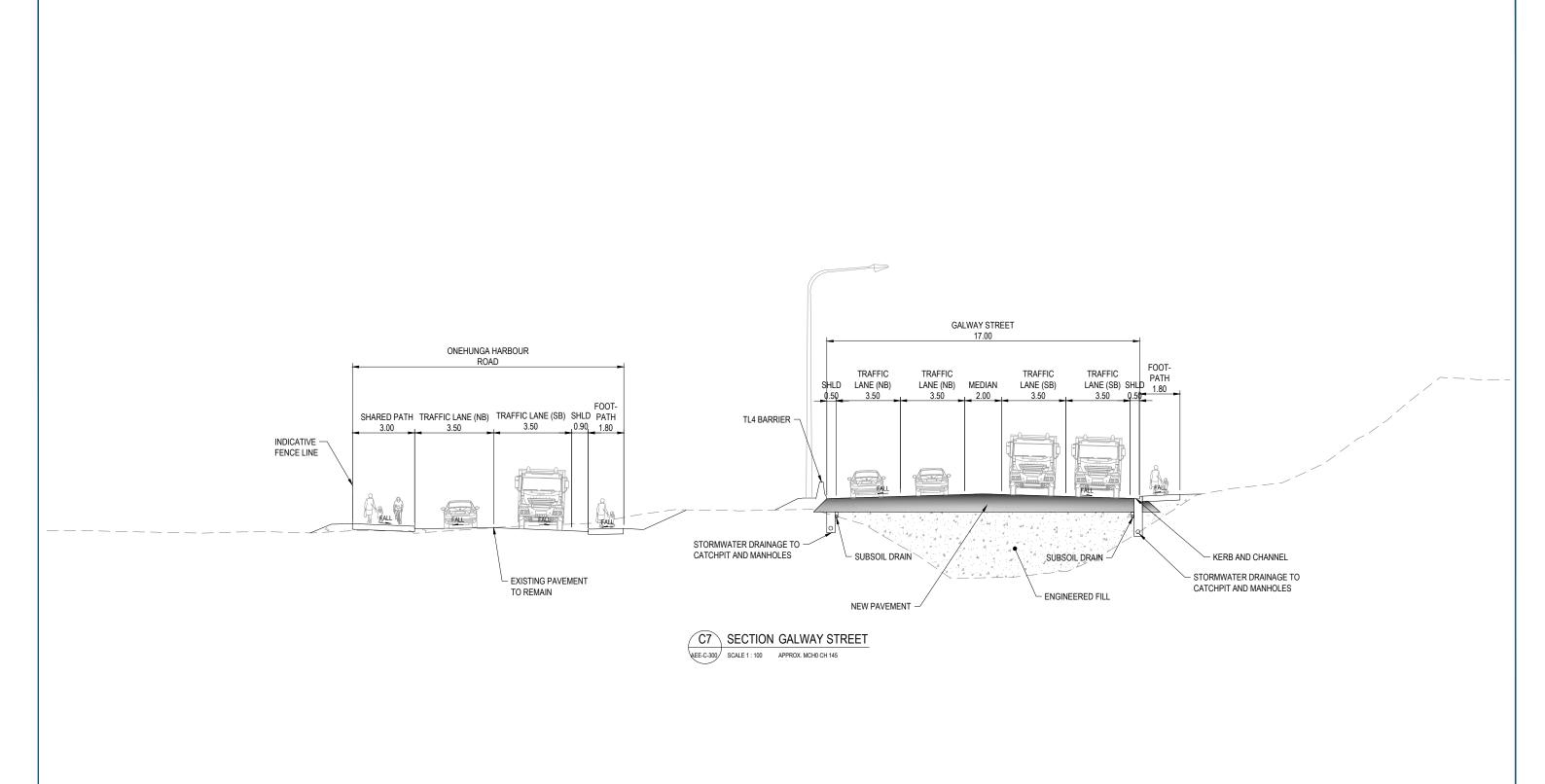
DISCLAIMER DISCLAIMER
This drawing is for the purpose of supporting applications under the RMA for resource consents and designations.
All information shown is subject to final design.
Areas and measurements are subject to survey.
Where the designs conflict with conditions the conditions wi prevail. This Drawing must not be used for construction



Scale: Original Scale (A1)	Reduced AS SH Scale (A3)	IOWN	Contract No PA4014
Designed R TAN	Design Check J MURAHIDY	N NANCEKIVE 27.06.17	LL J CALDWELL 27.06.17
A RAM	J MURAHIDY	Design Manager	Alliance Manager

Drawing Title	TYPICAL CROSS SECTION
	EAST WEST LINK
	SHEET 04 OF 17
Drawing Number	" ΔΕΕ_C_30 <i>I</i>





VISE.

1.	ALL DIMENSIONS SHOWN IN METRES (m) UNLESS SPECIFIED OTHERW
2.	REFER TO DRAWING AEE-AL-101 TO AEE-AL-116 FOR RETAINING WALL
	TYPES AND HEIGHTS.

FOR BOI ISSUE

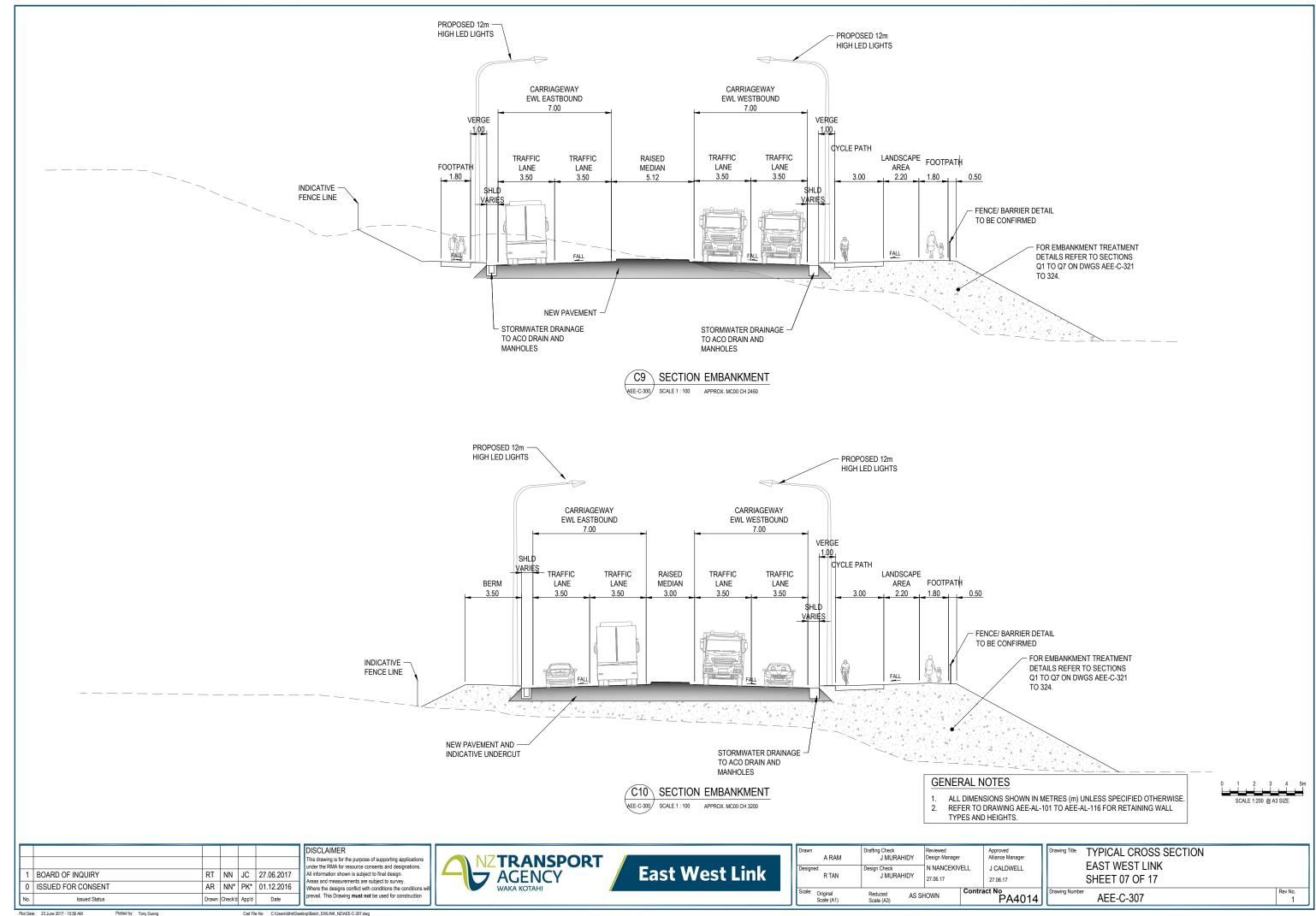
ı						
ı						
l						
ı	1	BOARD OF INQUIRY	RT	NN	JC	27.06.2017
ı	0	ISSUED FOR CONSENT	AR	NN*	PK*	01.12.2016
l	No.	Issued Status	Drawn	Check'd	App'd	Date

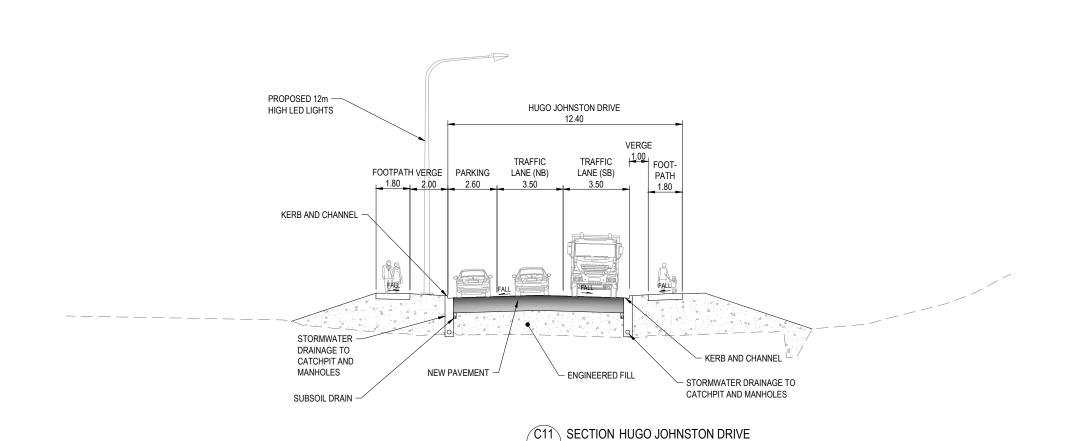
DISCLAIMER
This drawing is for the purpose of supporting applications under the RMA for resource consents and designations. All information shown is subject to final design. Areas and measurements are subject to survey. Where the designs conflict with conditions the conditions with prevail. This Drawing must not be used for construction



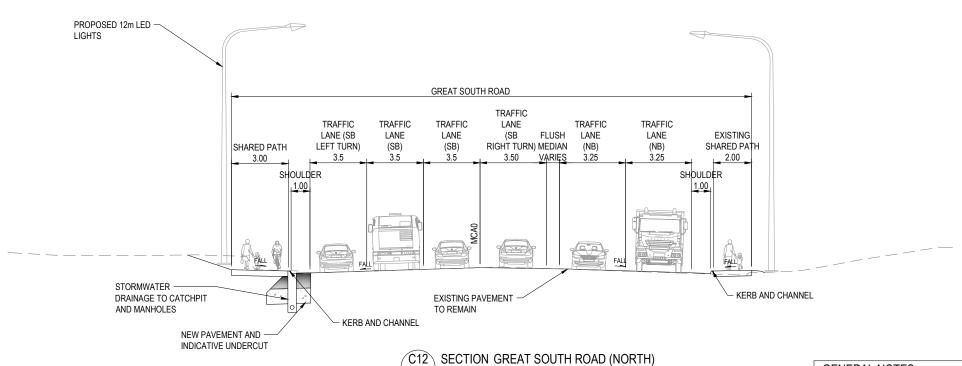
Drawn A RAM	Drafting Check J MURAHIDY	Reviewed Design Manager	Approved Alliance Manager
Designed R TAN	Design Check J MURAHIDY	N NANCEKIVELL 27.06.17	J CALDWELL 27.06.17
Scale: Original	Reduced AS	SHOWN Cont	ract No

Drawing Title	TYPICAL CROSS SECTION	
	EAST WEST LINK	
	SHEET 06 OF 17	
Drawing Number	AEE-C-306	





AEE-C-300 SCALE 1:100 APPROX. MCB0 CH 30



AEE-C-300 SCALE 1 : 100 APPROX. MCA0 CH 210

GENERAL NOTES

- ALL DIMENSIONS SHOWN IN METRES (m) UNLESS SPECIFIED OTHERWISE. REFER TO DRAWING AEE-AL-101 TO AEE-AL-116 FOR RETAINING WALL
- TYPES AND HEIGHTS.



F	O	R	B	Ol	IS	S	U	Ε

1	BOARD OF INQUIRY	RT	NN	JC	27.06.2017
0	ISSUED FOR CONSENT	AR	NN*	PK*	01.12.2016
No.	Issued Status	Drawn	Check'd	App'd	Date

DISCLAIMER
This drawing is for the purpose of supporting applications under the RMA for resource consents and designations.
All information shown is subject to final design.
Areas and measurements are subject to survey. Where the designs conflict with conditions the conditions w prevail. This Drawing **must not** be used for construction

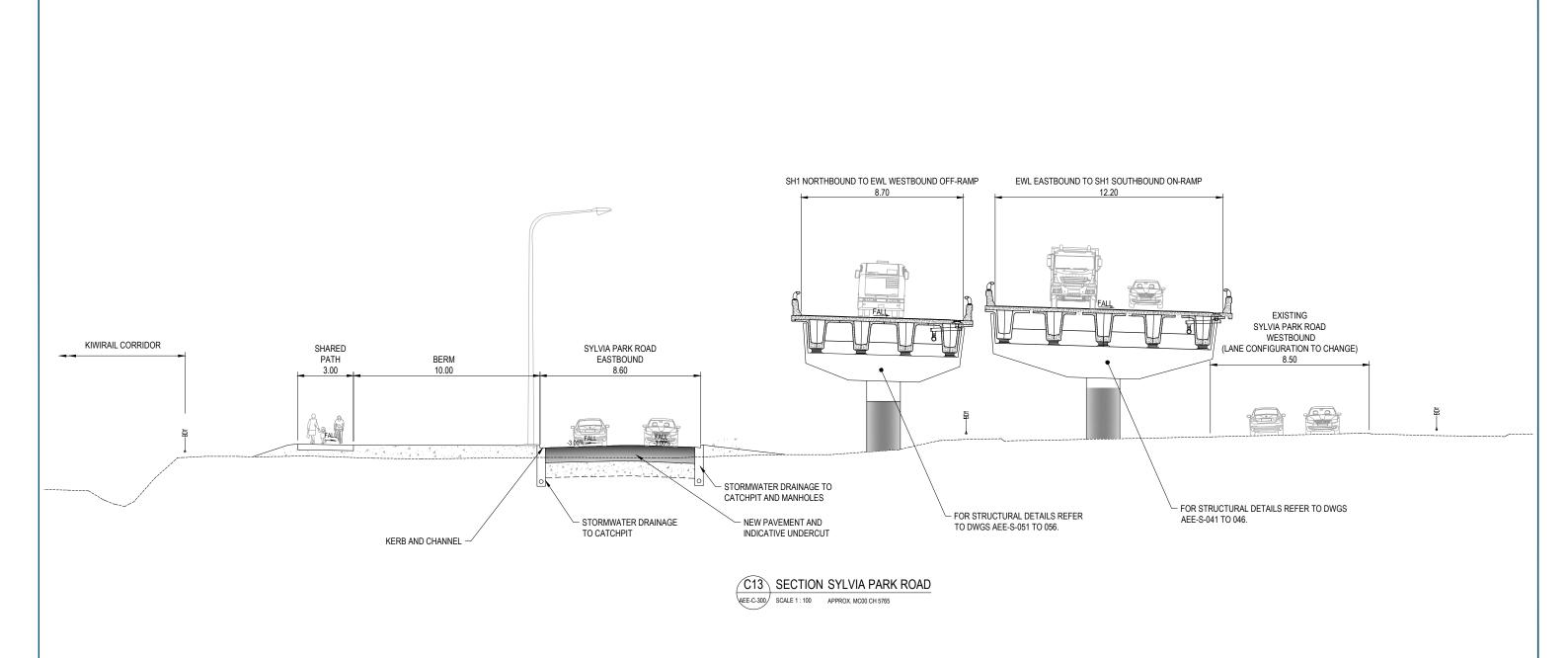


East West Link

Scale: Original	Reduced AS SH	HOWN	PA4014
Designed	Design Check J MURAHIDY	N NANCEKIVELL	J CALDWELL
R TAN		27.06.17	27.06.17
Drawn		Reviewed	Approved
A RAM		Design Manager	Alliance Manager

awing Title TYPICAL CROSS SECTION EAST WEST LINK **SHEET 08 OF 17**

AEE-C-308



- ALL DIMENSIONS SHOWN IN METRES (m) UNLESS SPECIFIED OTHERWISE.
- REFER TO DRAWING AEE-AL-101 TO AEE-AL-116 FOR RETAINING WALL TYPES AND HEIGHTS.



OR	BOI	ISSUE	

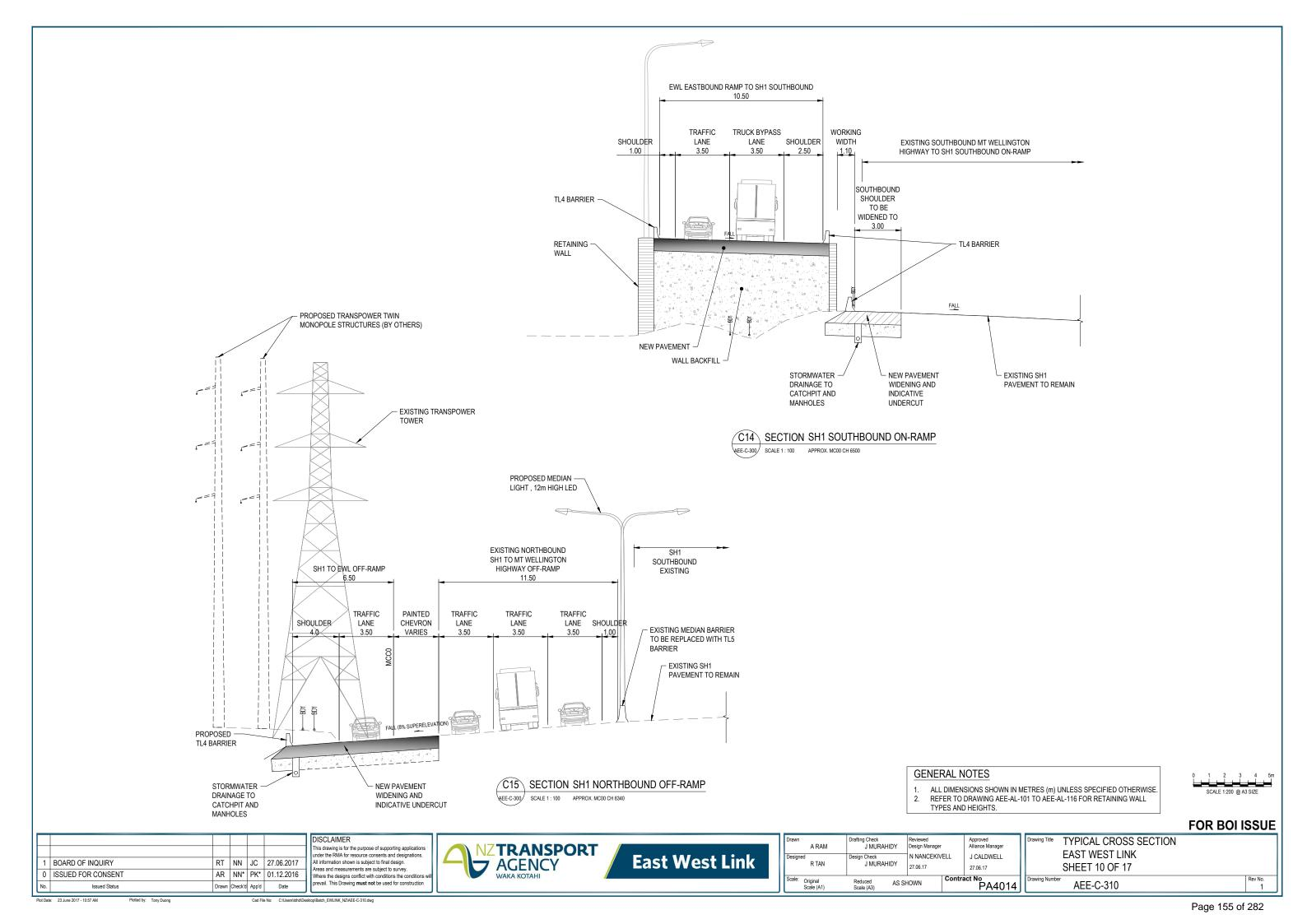
1	BOARD OF INQUIRY	RT	NN	JC	27.06.2017
0	ISSUED FOR CONSENT	AR	NN*	PK*	01.12.2016
No	Issued Status	Drawn	Check'd	Ann'd	Date

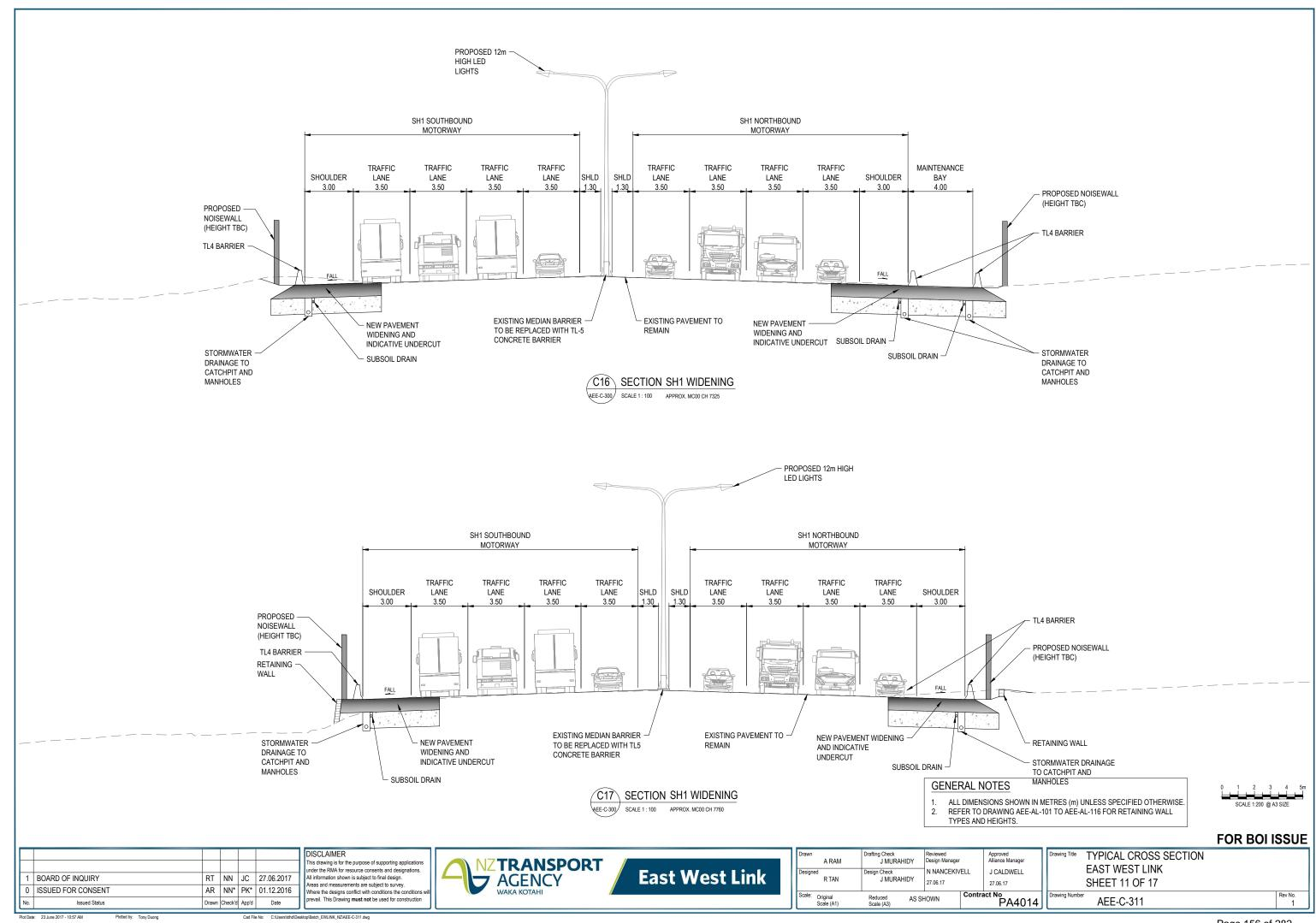
DISCLAIMER
This drawing is for the purpose of supporting applications under the RMA for resource consents and designations. All information shown is subject to final design. Areas and measurements are subject to survey. Where the designs conflict with conditions the conditions wi prevail. This Drawing must not be used for construction

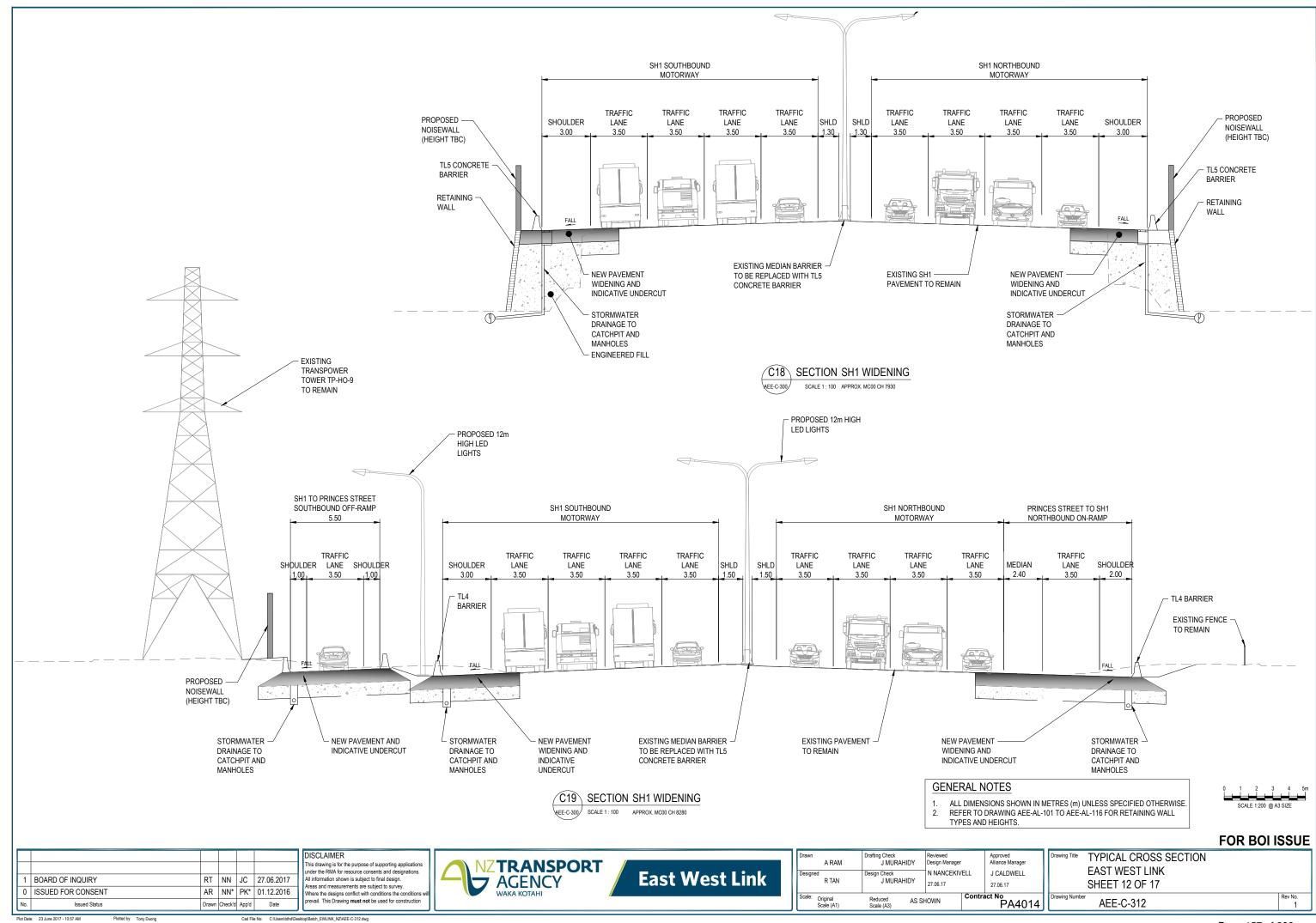


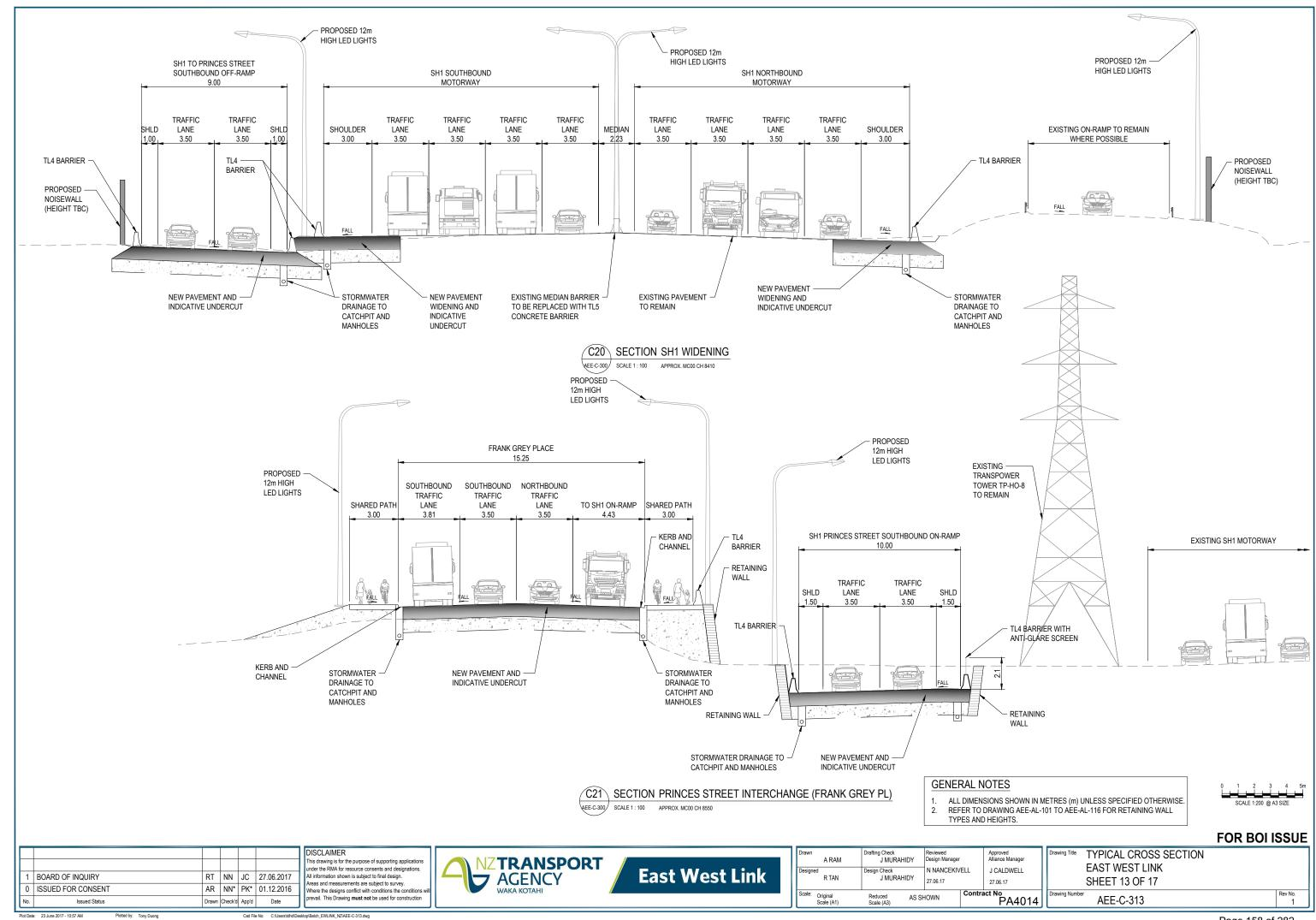
Drawn A RAM Designed R TAN		Drafting Check J MURAHIDY	Reviewed Design Manager	Approved Alliance Manager		
		Design Check J MURAHIDY	N NANCEKIVELL 27.06.17	J CALDWELL 27.06.17		
	Scale: Original Scale (A1)	Reduced AS SI Scale (A3)	HOWN	ract No PA4014		

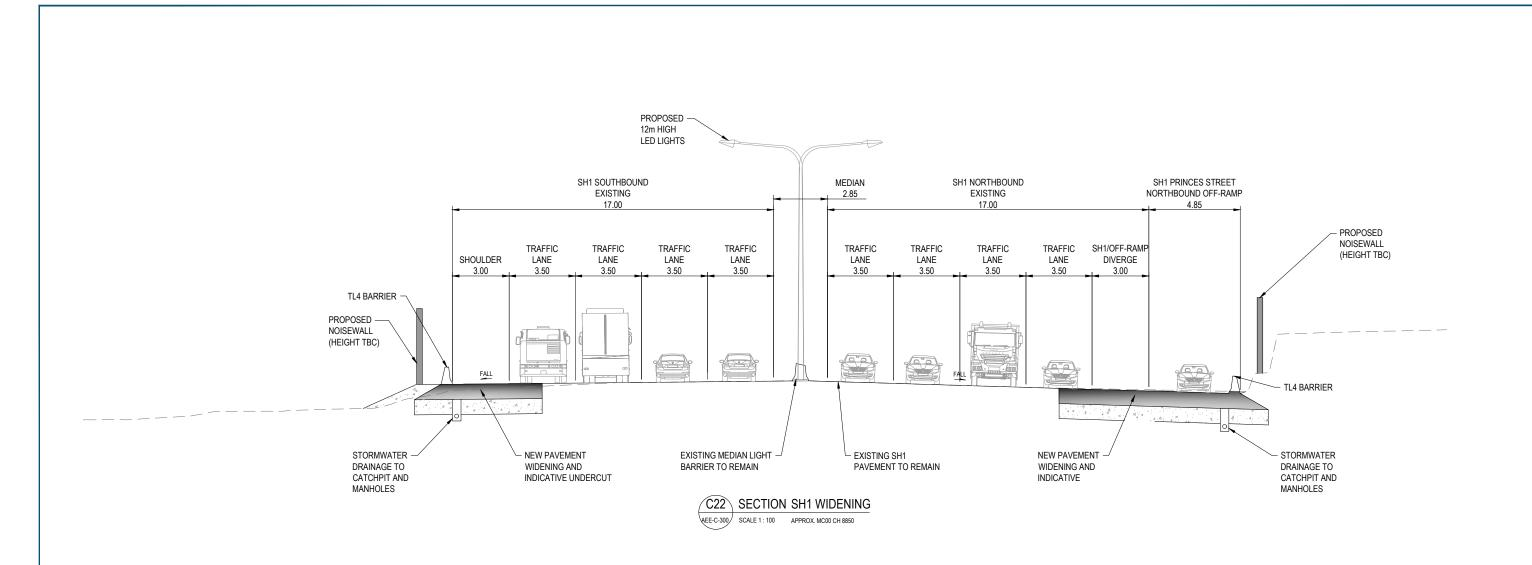
Drawing Title	TYPICAL CROSS SECTION	
	EAST WEST LINK	
	SHEET 9 OF 17	
Drawing Numbe	AEE-C-309	











- . ALL DIMENSIONS SHOWN IN METRES (m) UNLESS SPECIFIED OTHERWISE.
- REFER TO DRAWING AEE-AL-101 TO AEE-AL-116 FOR RETAINING WALL TYPES AND HEIGHTS.

ı							
							П
l]
	1	BOARD OF INQUIRY	RT	NN	JC	27.06.2017	11
	0	ISSUED FOR CONSENT	AR	NN*	PK*	01.12.2016	11
	No.	Issued Status	Drawn	Check'd	App'd	Date	11

DISCLAIMER
This drawing is for the purpose of supporting applications under the RNA for resource consents and designations. All information shown is subject to final design. Areas and measurements are subject to survey. Where the designs conflict with conditions the conditions we prevail. This Drawing must not be used for construction



East West Link

Drawn A RAM Designed R TAN		Drafting Check J MURA				Approved Alliance Manager	
					'ELL	J CALDWELL	
		J MURA				27.06.17	
Scale:	Original Scale (A1)	Reduced Scale (A3)	AS SI	HOWN	Contra	PA4014	

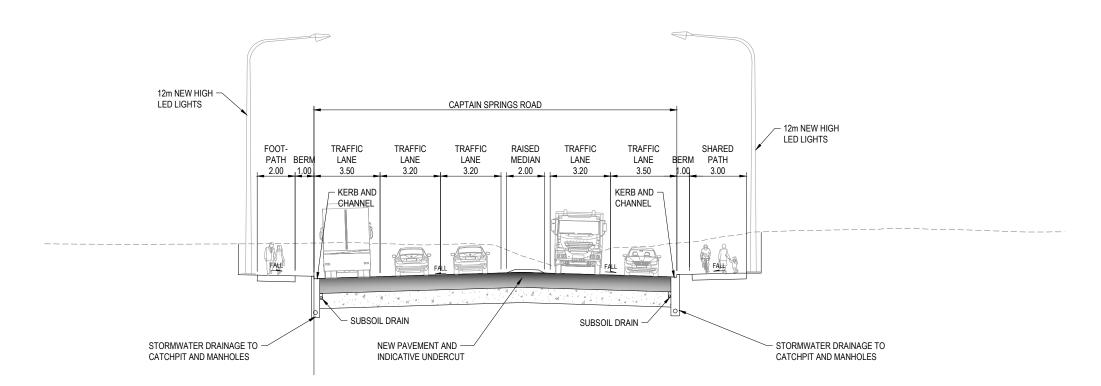
		FOR B	OI ISSUE
Drawing Title	TYPICAL CROSS SECTION		
	EAST WEST LINK		
	SHEET 14 OF 17		
Drawing Number	* AFF-C-314		Rev No.

Plot Date: 23 June 2017 - 10:57 AM

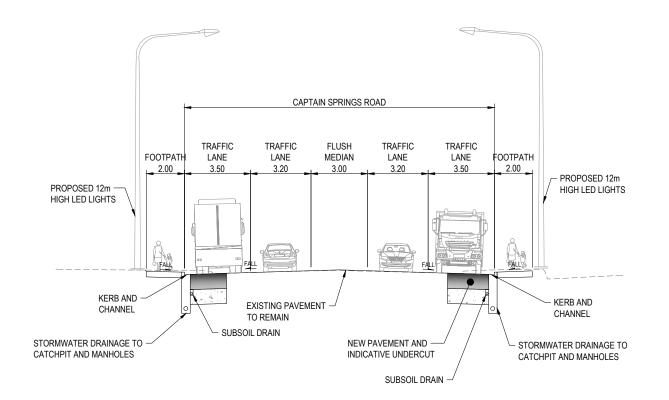
Plotted by: Tony Duong

Cad File No: C:\Users\tdhd\Desktop\Batch_EWLIN

SCALE 1:200 @ A3 SIZE



C23 SECTION CAPTAIN SPRINGS ROAD AEE-C-300 SCALE 1:100 APPROX. MCP0 CH 70



C24 SECTION CAPTAIN SPRINGS ROAD

SCALE 1:100 APPROX. MCP0 CH 460

GENERAL NOTES

TYPES AND HEIGHTS.

ALL DIMENSIONS SHOWN IN METRES (m) UNLESS SPECIFIED OTHERWISE. REFER TO DRAWING AEE-AL-101 TO AEE-AL-116 FOR RETAINING WALL

Date

DISCLAIMER RT NN JC 27.06.2017

Drawn Check'd App'd

his drawing is for the purpose of supporting application under the RMA for resource consents and designations.
All information shown is subject to final design.
Areas and measurements are subject to survey. AR NN* PK* 01.12.2016 Where the designs conflict with conditions the conditions prevail. This Drawing must not be used for construction



East West Link

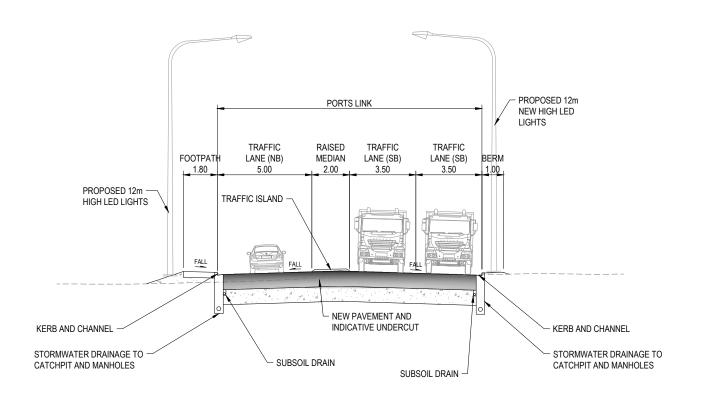
Drawn A RAM				Reviewed Design Manager		Approved Alliance Manager	
Designe	ed R TAN	Design Check J MURA	HIDY	N NANCEKIVELL 27.06.17		J CALDWELL 27.06.17	
Scale:	Original Scale (A1)	Reduced Scale (A3)	AS SH	HOWN		PA4014	

FOR BOI ISSUE awing Title TYPICAL CROSS SECTION CAPTAIN SPRINGS ROAD SHEET 15 OF 17 AEE-C-315

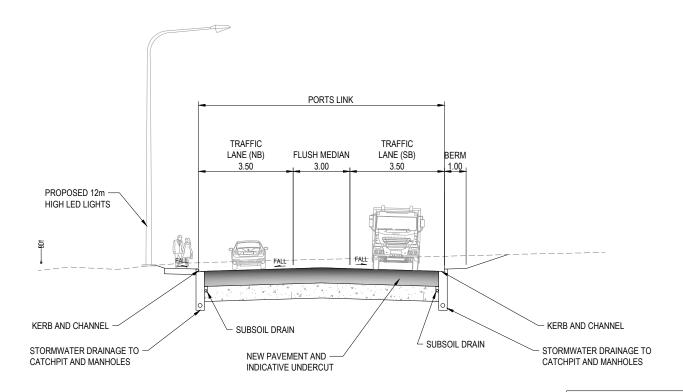
BOARD OF INQUIRY

0 ISSUED FOR CONSENT

Issued Status







(C26) SECTION PORTS LINK AEE-C-300 SCALE 1:100 APPROX. MCR0 CH 70

GENERAL NOTES

- ALL DIMENSIONS SHOWN IN METRES (m) UNLESS SPECIFIED OTHERWISE. REFER TO DRAWING AEE-AL-101 TO AEE-AL-116 FOR RETAINING WALL
- TYPES AND HEIGHTS.



|--|

						11
1	BOARD OF INQUIRY	RT	NN	JC	27.06.2017	11
0	ISSUED FOR CONSENT	AR	NN*	PK*	01.12.2016	
No	Inquired Chatun	Droum	Chook'd	Ann'd	Data	11

DISCLAIMER DISCLAIMER
This drawing is for the purpose of supporting applications under the RMA for resource consents and designations. All information shown is subject to final design.

Areas and measurements are subject to survey.

Where the designs conflict with conditions the conditions will prevail. This Drawing must not be used for construction

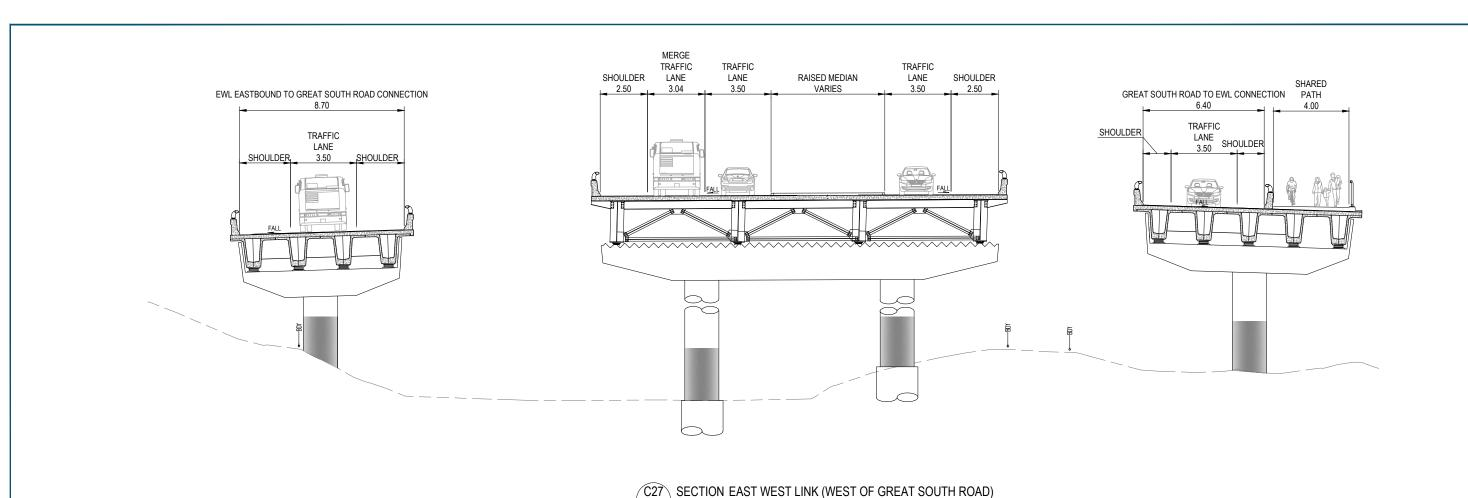


East West Link

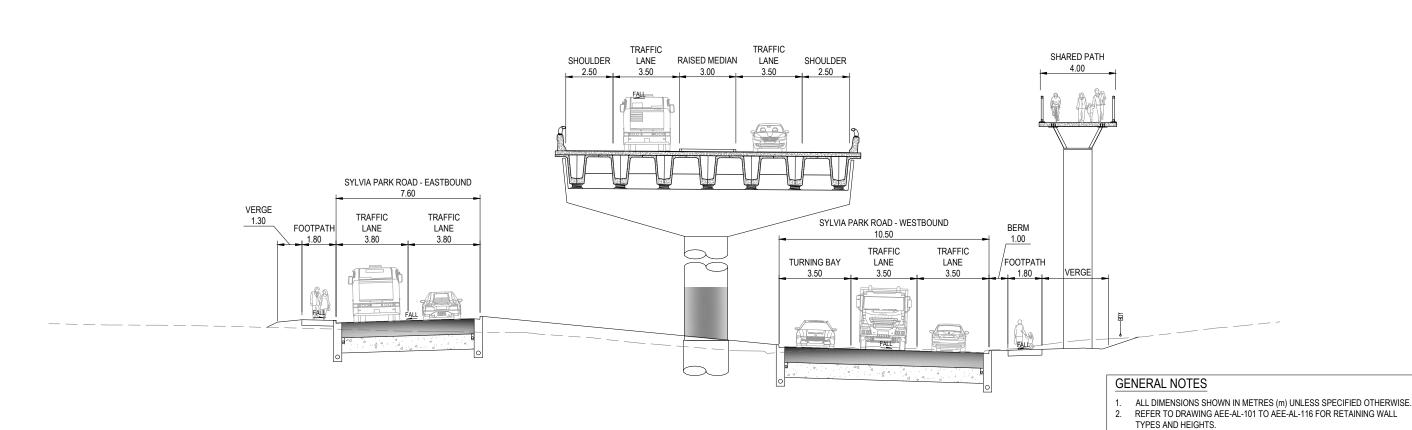
Drawn	A RAM	Drafting Check J MUR	Drafting Check Reviewed Approved Alliance Mo			
Designe	R TAN	Design Check J MUR	AHIDY	N NANCEKIVELL 27.06.17		J CALDWELL 27.06.17
Scale:	Original Scale (A1)	Reduced Scale (A3)	AS SI	HOWN	Contra	PA4014

Orawing Title	TYPICAL CROSS SECTION
	PORTS LINK
	SHEET 16 OF 17

AEE-C-316



AEE-C-300 SCALE 1:100 APPROX. MC00 CH 4900



AEE-C-300 SCALE 1 : 100 APPROX. MC00 CH 5200

VZTRANSPORT

AGENCY

C28\ SECTION EAST WEST LINK/ SYLVIA PARK ROAD (EAST OF GREAT SOUTH ROAD)

East West Link

Drafting Check J MURAHIDY

Reduced Scale (A3)

J MURAHIDY

A RAM

R TAN

Scale: Original Scale (A1)

Approved Alliance Manager

J CALDWELL

27.06.17 Contract No PA4014

N NANCEKIVELL

27.06.17

AS SHOWN

rawing Title TYPICAL CROSS SECTION

SHEET 17 OF 17

AEE-C-317

GREAT SOUTH ROAD INTERSECTION

Drawn Check'd App'd Date

RT NN JC 27.06.2017

AR NN* PK* 01.12.2016

BOARD OF INQUIRY

0 ISSUED FOR CONSENT

Issued Status

DISCLAIMER

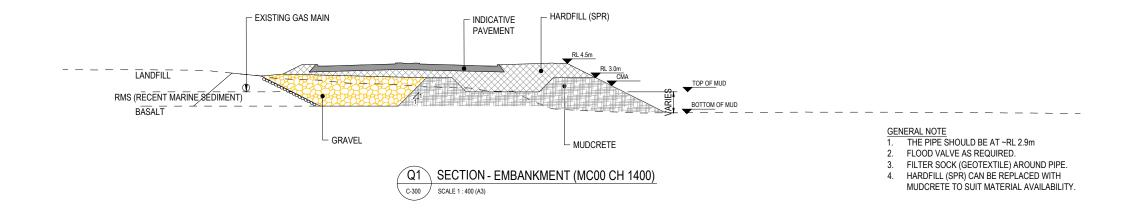
his drawing is for the purpose of supporting applications

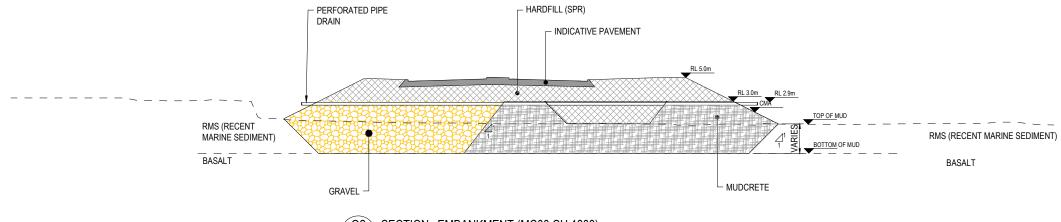
under the RMA for resource consents and designations.
All information shown is subject to final design.
Areas and measurements are subject to survey.

Where the designs conflict with conditions the conditions

prevail. This Drawing must not be used for construction

FOR BOI ISSUE





Q2 SECTION - EMBANKMENT (MC00 CH 1800) SCALE 1:400 (A3)

- GENERAL NOTE

 1. THE PIPE SHOULD BE AT ~RL 2.9m

- FLOOD VALVE AS REQUIRED.
 FILTER SOCK (GEOTEXTILE) AROUND PIPE.
 HARDFILL (SPR) CAN BE REPLACED WITH
 MUDCRETE TO SUIT MATERIAL AVAILABILITY.



FOR BOI ISSUE

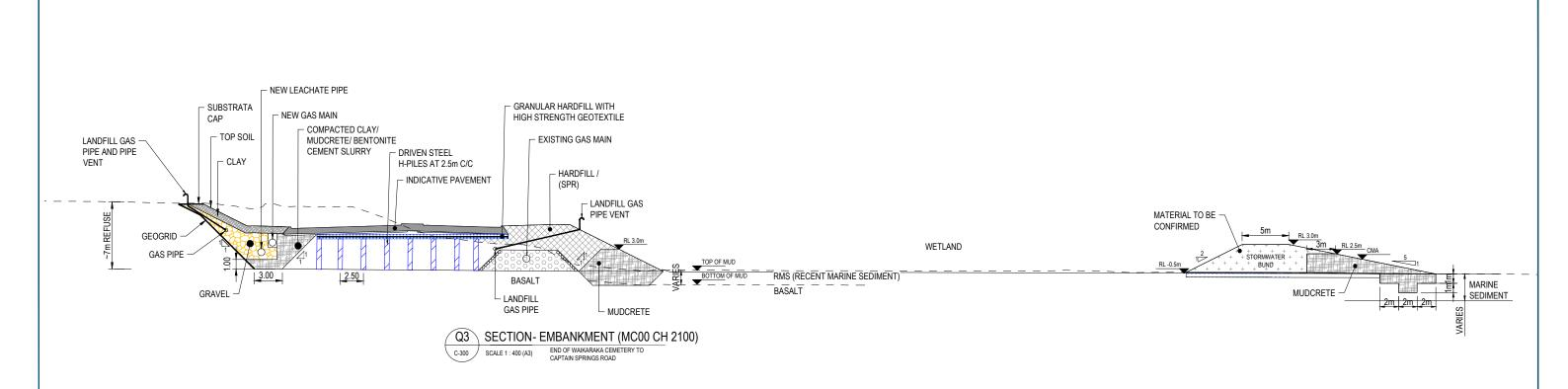
1	BOARD OF INQUIRY	RT	NN	JC	27.06.2017
0	ISSUED FOR CONSENT	AR	NN*	PK*	01.12.2016
No.	Issued Status	Drawn	Check'd	App'd	Date

DISCLAIMER
This drawing is for the purpose of supporting applications under the RMA for resource consents and designations. All information shown is subject to final design. Areas and measurements are subject to survey.
Where the designs conflict with conditions the conditions we prevail. This Drawing must not be used for construction

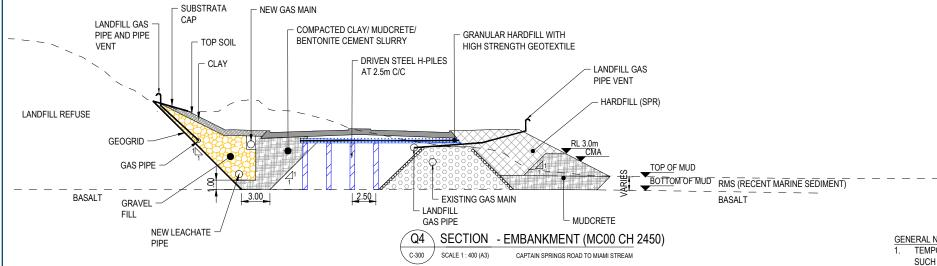


Drawn A RAM Designed D AVANIDOU		Drafting Check J MURAHIDY Design Check J MURAHIDY	Reviewed Design Manager N NANCEKIVELL 27.06.17		Approved Alliance Manager J CALDWELL 27.06.17
Scale: Original		Reduced AS SH	HOWN		PΔΛΩ1Λ


Drawing Title	TYPICAL CROSS SECTION	
	EMBANKMENT TYPICAL CROSS SECTION	
	SHEET 01 OF 04	
Drawing Number	AEE-C-321	Rev No



- TEMPORARY EXCAVATION MAY NEED SUPPORT DURING CONSTRUCTION SUCH AS TRENCH SHIELDS.
- LEACHATE PIPE ELEVATION SUBJECT TO DETAILED HYDRAULIC DESIGN.
- GAS COLLECTION SYSTEM REQUIRED WHERE FILL IS PLACED OVER LANDFILL.
- HARDFILL (SPR) CAN BE REPLACED WITH MUDCRETE TO SUIT MATERIAL AVAILABILITY.
- LEACHATE COLLECTION SYSTEM WILL BE DEVELOPED IN CONJUNCTION WITH AUCKLAND COUNCIL AS THE ASSET OWNER.
 CHAINAGE 1650 TO 2000, MINIMUM THICKNESS OF 0.5m GRAVEL TO BE PLACED
- BENEATH MUDCRETE LANDFORM.



- TEMPORARY EXCAVATION MAY NEED SUPPORT DURING CONSTRUCTION SUCH AS TRENCH SHIELDS.
- LEACHATE PIPE ELEVATION SUBJECT TO DETAILED HYDRAULIC DESIGN.
- CONTAMINATED LAND TEAM TO CONFIRM DESIGN/ SLOPE CUT IN LANDFILL.
- GAS COLLECTION SYSTEM REQUIRED WHERE FILL IS PLACED OVER
- LANDFILL.
- LEACHATE COLLECTION SYSTEM WILL BE DEVELOPED IN CONJUNCTION WITH AUCKLAND COUNCIL AS THE ASSET OWNER.



FOR BOI ISSUE

1	BOARD OF INQUIRY	RT	NN	JC	27.06.2017
0	ISSUED FOR CONSENT	AR	NN*	PK*	01.12.2016
No.	Issued Status	Drawn	Check'd	App'd	Date

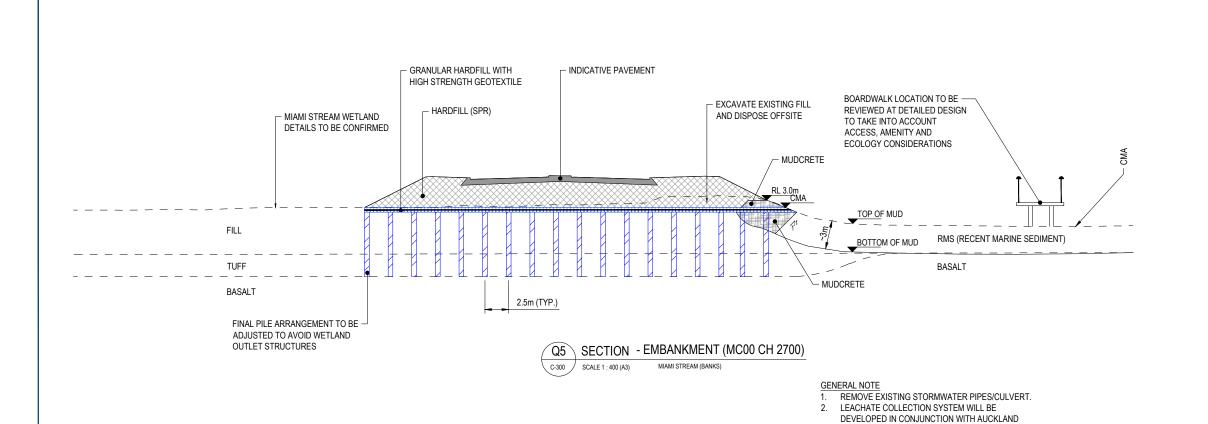
DISCLAIMER his drawing is for the purpose of supporting application under the RMA for resource consents and designations. All information shown is subject to final design. reas and measurements are subject to survey Where the designs conflict with conditions the conditions evail. This Drawing must not be used for construction

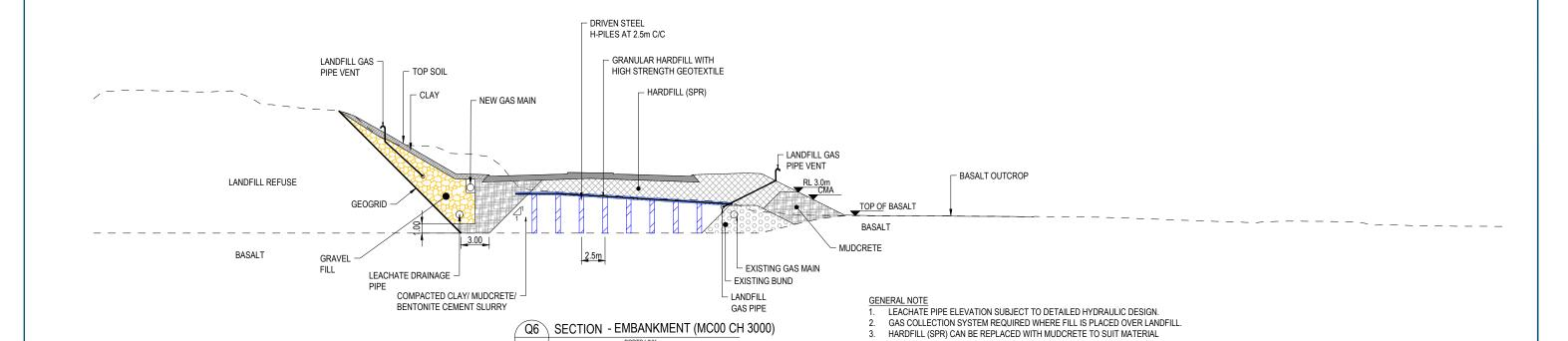


East West Link

Drawn					Approved Alliance Manager	
Design	D AVANIDOU	Design Check J MUR/	AHIDY	N NANCEKIVELL 27.06.17		J CALDWELL 27.06.17
Scale:	cale: Original Reduced AS SH Scale (A1) Scale (A3)		HOWN	Contra	PA4014	

awing Title TYPICAL CROSS SECTION EMBANKMENT TYPICAL CROSS SECTION SHEET 02 OF 04 AEE-C-322





COUNCIL AS THE ASSET OWNER.

AVAILABILITY.

DISCLAIMER

This drawing is for the purpose of supporting applications under the RMA for resource consents and designations.
All information shown is subject to final design.

Areas and measurements are subject to survey.

Where the designs conflict with conditions the conditions will prevail. This Drawing must not be used for construction



PORTS LINK

SCALE 1: 400 (A3)

East West Link

Drawn A RAM		Drafting Check J MURAHIDY		Reviewed Design Manager N NANCEKIVELL 27.06.17		Approved Alliance Manager J CALDWELL 27.06.17	
Designed D AVANIDOU		Design Check J MURAHIDY					
Scale:	Original Scale (A1)	Reduced Scale (A3)	AS SH	IOWN	Contra	PA4014	

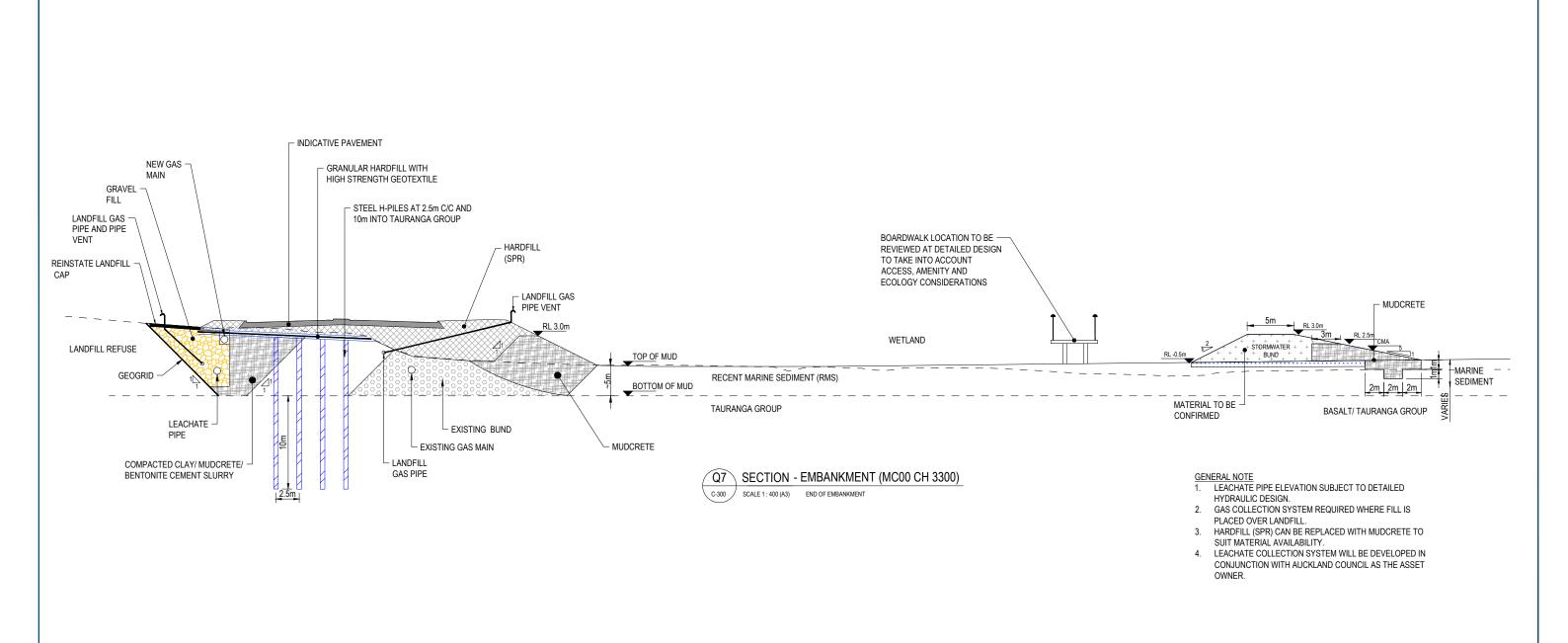
LEACHATE COLLECTION SYSTEM WILL BE DEVELOPED IN CONJUNCTION WITH AUCKLAND COUNCIL AS THE ASSET OWNER.

TYPICAL CROSS SECTION
EMBANKMENT TYPICAL CROSS SECTION
SHEET 03 OF 04

Drawing Number
AEE-C-323

Rev No. 1

SCALE 1:400 @ A3 SIZE





FOR BOI ISSUE

l						
l						
l	1	BOARD OF INQUIRY	RT	NN	JC	27.06.2017
l	0	ISSUED FOR CONSENT	AR	NN*	PK*	01.12.2016
l	No.	Issued Status	Drawn	Check'd	App'd	Date

DISCLAIMER
This drawing is for the purpose of supporting applications under the RMA for resource consents and designations.
All information shown is subject to final design.
Areas and measurements are subject to survey.
Where the designs conflict with conditions the conditions will prevail. This Drawing must not be used for construction



Drawn A RAM		Drafting Check J MURAHIDY		Reviewed Design Manager		Approved Alliance Manager		0
Design	D AVANIDOU	Design Check J MURA	AHIDY	N NANCEKIV 27.06.17	ELL.	J CALDWELL 27.06.17		
Scale:	Original Scale (A1)	Reduced AS SH Scale (A3)		HOWN	Contra	PA4014		D

١		
	Drawing Title TYPICAL CROSS SECTION	
	EMBANKMENT TYPICAL CROSS SECTION	
	SHEET 04 OF 04	
	Drawing Number	Rev No.