PLAN SET 8 **STRUCTURAL**

	EAST WEST LINK DRAWING REGISTER							
DWG NUMBER	DRAWING TITLE	CURRENT REVISION	DAT	DATE AND REVISION				
			1/12/2016	14/12/2016	7/04/2017	23/05/2017	27/06/2017	
	PLAN SET 8 - STRUCTURAL							
AEE-S-001	STRUCTURAL - EAST WEST LINK - DRAWING INDEX, NOTES AND LEGEND	2	0	1			2	
AEE-S-010	STRUCTURAL - KEY PLAN	2	0	1			2	
AEE-S-011	STRUCTURAL - SH20/ NEILSON ST INTERCHANGE OVERBRIDGE - PLAN AND LONG SECTION	1	0				1	
AEE-S-012	STRUCTURAL - SH20/ NEILSON ST INTERCHANGE OVERBRIDGE - TYPICAL CROSS SECTION	1	0				1	
AEE-S-014	STRUCTURAL - ONEHUNGA HARBOUR ROAD PEDESTRIAN/CYCLE BRIDGE - PLAN	1	0				1	
AEE-S-015	STRUCTURAL - ALFRED STREET PEDESTRIAN/CYCLE BRIDGE - PLAN	1	0				1	
AEE-S-016	STRUCTURAL - NEILSON STREET/ ONEHUNGA WHARF TRENCH - PLAN AND LONG SECTION	1	0				1	
AEE-S-017	STRUCTURAL - NEILSON STREET/ ONEHUNGA WHARF TRENCH - TYPICAL CROSS SECTIONS - SHEET 1	1	0				1	
AEE-S-018	STRUCTURAL - NEILSON STREET/ ONEHUNGA WHARF TRENCH - TYPICAL CROSS SECTIONS - SHEET 2	1	0				1	
AEE-S-021	STRUCTURAL - ANNS CREEK VIADUCT - WEST - PLAN AND LONG SECTION - SHEET 1	1	0				1	
AEE-S-022	STRUCTURAL - ANNS CREEK VIADUCT - WEST - PLAN AND LONG SECTION - SHEET 2	1	0				1	
AEE-S-023	STRUCTURAL - ANNS CREEK VIADUCT - WEST - PLAN AND LONG SECTION - SHEET 3	1	0				1	
AEE-S-024	STRUCTURAL - ANNS CREEK VIADUCT - EAST - PLAN AND LONG SECTION - SHEET 4	2	0	1			2	
AEE-S-025	STRUCTURAL - ANNS CREEK VIADUCT - EAST - PLAN AND LONG SECTION - SHEET 5	2	0	1			2	
AEE-S-031	STRUCTURAL - ANNS CREEK VIADUCT - TYPICAL CROSS SECTION - CONCRETE - SHEET 1	1	0				1	
AEE-S-032	STRUCTURAL - ANNS CREEK VIADUCT - TYPICAL CROSS SECTION - CONCRETE - SHEET 2	2	0	1			2	
AEE-S-033	STRUCTURAL - ANNS CREEK VIADUCT - TYPICAL CROSS SECTION - STEEL	2	0	1			2	
AEE-S-041	STRUCTURAL - EWLINK EB TO SH1 SB ON RAMP PLAN AND LONG SECTION - SHEET 1	2	0	1			2	
AEE-S-042	STRUCTURAL - EWLINK EB TO SH1 SB ON RAMP PLAN AND LONG SECTION - SHEET 2	2	0	1			2	
AEE-S-043	STRUCTURAL - EWLINK EB TO SH1 SB ON RAMP PLAN AND LONG SECTION - SHEET 3	2	0	1			2	
AEE-S-045	STRUCTURAL - EWLINK EB TO SH1 SB ON RAMP TYPICAL CROSS SECTION - CONCRETE	2	0	1			2	
AEE-S-046	STRUCTURAL - EWLINK EB TO SH1 SB ON RAMP TYPICAL CROSS SECTION - STEEL	2	0	1			2	
AEE-S-051	STRUCTURAL - SH1 NB TO EWLINK WB OFF RAMP - PLAN AND LONG SECTION - SHEET 1	2	0	1			2	
AEE-S-052	STRUCTURAL - SH1 NB TO EWLINK WB OFF RAMP - PLAN AND LONG SECTION - SHEET 2	2	0	1			2	
AEE-S-055	STRUCTURAL - SH1 NB TO EWLINK WB OFF RAMP - TYPICAL CROSS SECTION - SHEET 1	2	0	1			2	
AEE-S-056	STRUCTURAL - SH1 NB TO EWLINK WB OFF RAMP - TYPICAL CROSS SECTION - SHEET 2	2	0	1			2	

DISCLAIMER

Cad File No: C:\pwwork\pwv8iss4ocxx\ratan\dms76145\AEE-S-001.dwg

DISOLCAINER This drawing is for the purpose of supporting applications under the RMA for resource consents and designations. All information shown is subject to final design. Areas and measurements are subject to survey. Where the designs conflict with conditions the conditions wi prevail. This Drawing **must not** be used for construction

AGENCY Waka kotahi

East W

		EAST WEST LINK DRAWING REGISTER
DWG NUM		DRAWING TITLE
AEE-S	S-061	STRUCTURAL - PANAMA ROAD OVERBRIDGE - PLAN AND LONG SECTION
AEE-S	S-062	STRUCTURAL - PANAMA ROAD OVERBRIDGE - TYPICAL CROSS SECTION
AEE-S	S-065	STRUCTURAL - OTAHUHU CREEK - PLAN AND LONG SECTION
AEE-S	S-066	STRUCTURAL - OTAHUHU CREEK - TYPICAL CROSS SECTION
AEE-S	S-071	STRUCTURAL - PRINCES STREET OVERBRIDGE - PLAN AND LONG SECTION
AEE-S	S-072	STRUCTURAL - PRINCES STREET OVERBRIDGE - TYPICAL CROSS SECTION
AEE-S	S-081	STRUCTURAL - GREAT SOUTH ROAD RAIL OVERBRIDGE WIDENING - PLAN AND CROSS SECTION

LEGEND: STRUC	TURAL										
PROPOSED FEATURE	PROPOSED FEATURES										
	< CUT SLOPES < ROAD ALIGNMENT < FILL SLOPES BRIDGE STRUCTURE		DESIGNATION BOUNDARY OCCUPATION OF COASTAL MARINE AREA (PERMANENT) RETAINING WALL								
EXISTING FEATURES											
	PROPERTY BOUNDARY		EXISTING COASTAL MARINE BOUNDARY								

						FOR BOI	ISSUE
est Link	Drawn A RAM Designed O LUMB		Reviewed Design Manager N NANCEKIVE	Approved Alliance Manager ELL J CALDWELL	Drawing Title	STRUCTURAL DRAWING INDEX, NOTES AND LEGEND	
	Scale: Original Scale (A1)	Reduced AS SH Scale (A3)	HOWN	Contract No PA4014	Drawing Numbe	ar AEE-S-001	Rev No. 2

2 BOARD OF INQUIRY

No.

0 ISSUED FOR CONSENT

1 ISSUED FOR CONSENT - GSR GRADE SEPARATION AR NN* PK* 14.12.2016

RT NN JC 27.06.2017

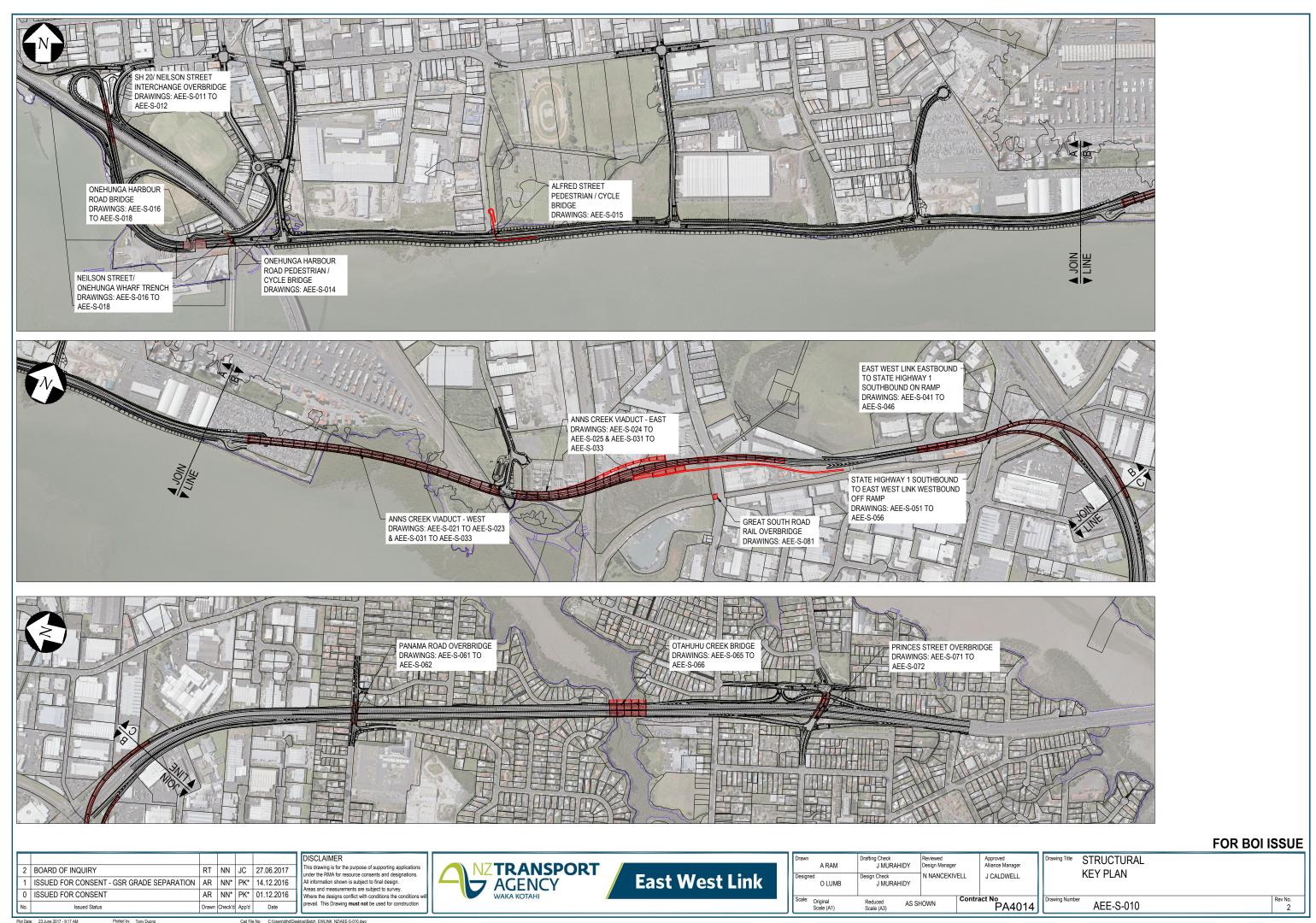
AR NN* PK* 01.12.2016

Drawn Check'd App'd Date

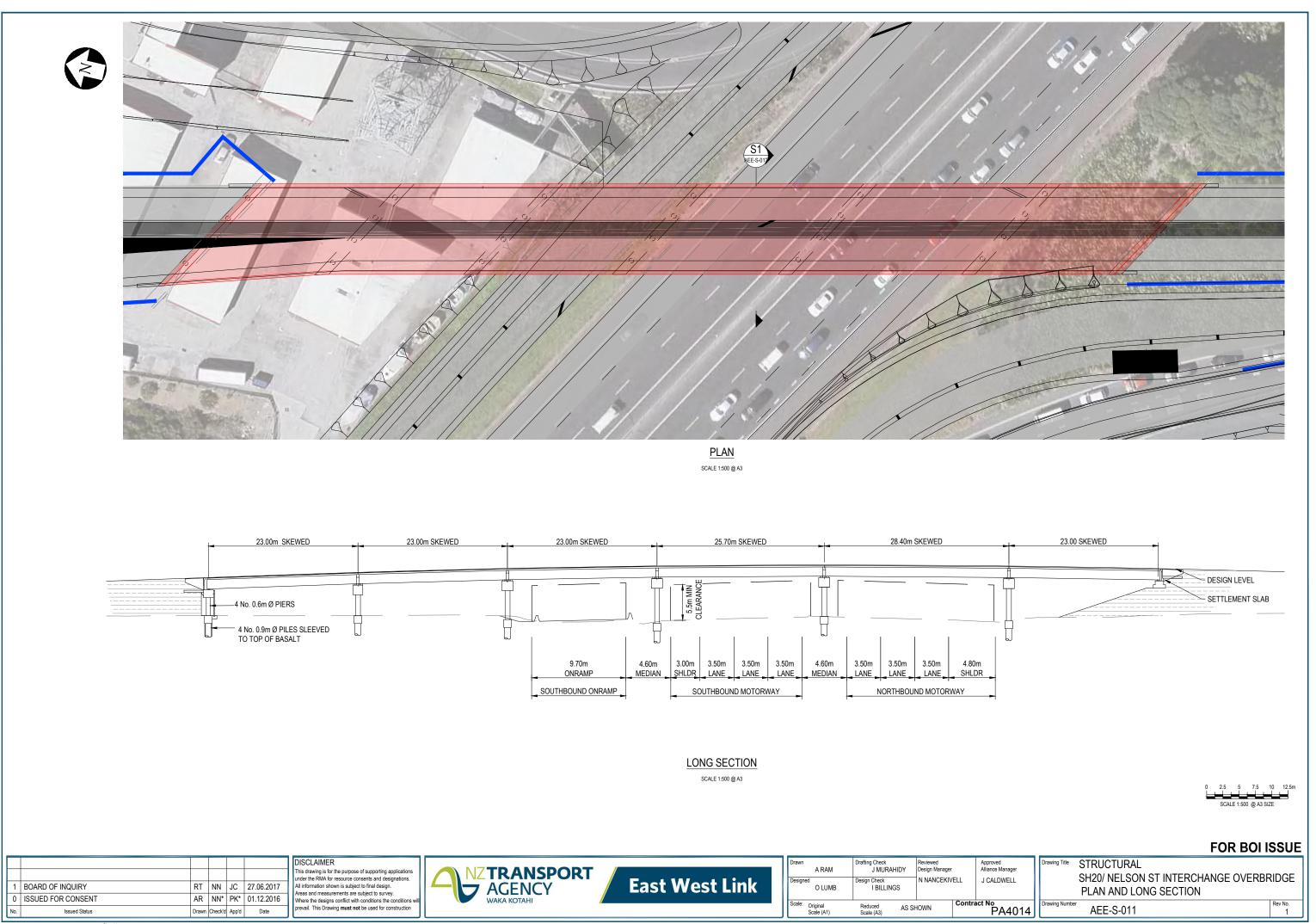
CURRENT REVISION	DATE AND REVISION								
	1/12/2016	14/12/2016	7/04/2017	23/05/2017	27/06/2017				
1	0				1				
1	0				1				
1	0				1				
1	0				1				
1	0				1				
1	0				1				
1	0	1			1				



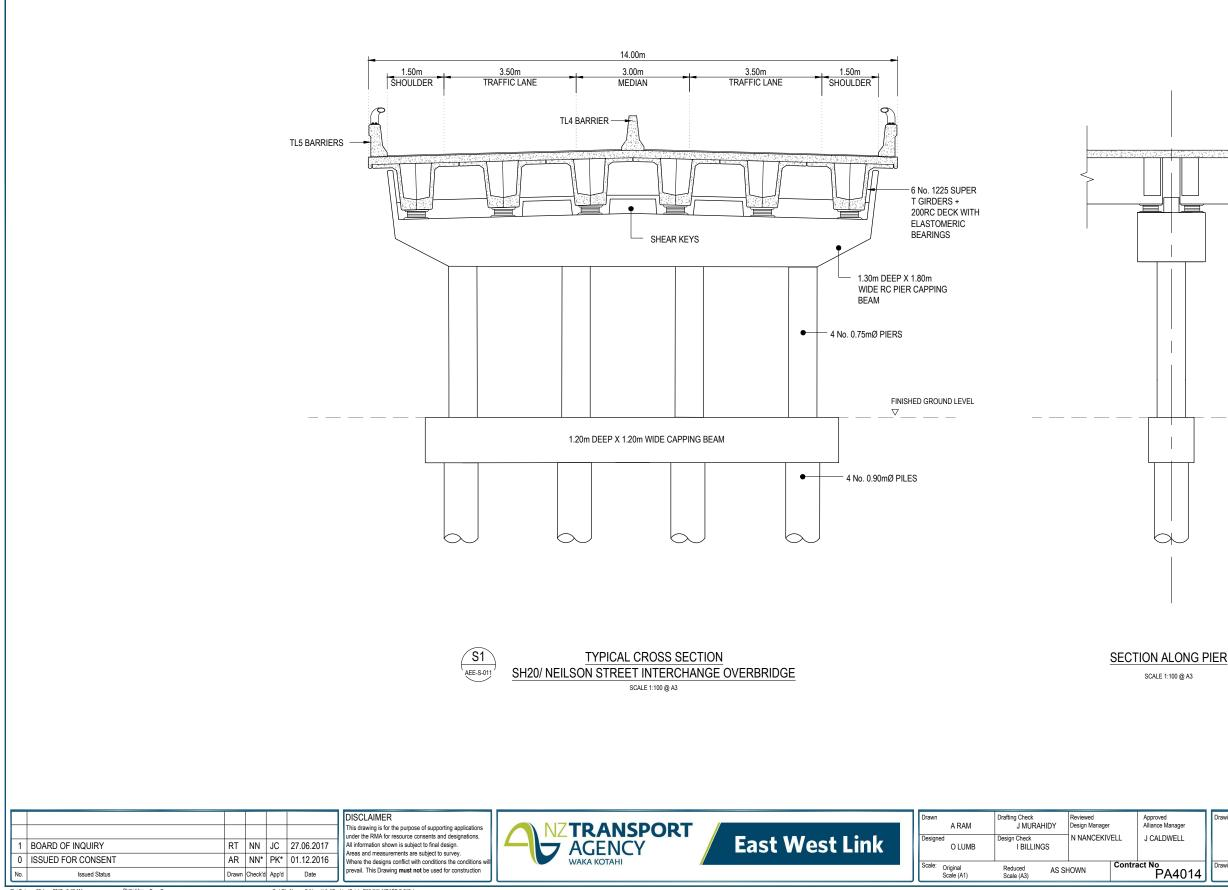
Page 167 of 282

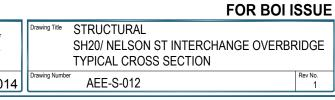


Plot Date:	23 June 2017 - 9:17 AM	Plotted by:	Tony Duong	Cad File No:	C:\Users\tdhd\Desktop\Batch_E
------------	------------------------	-------------	------------	--------------	-------------------------------



Page 169 of 282



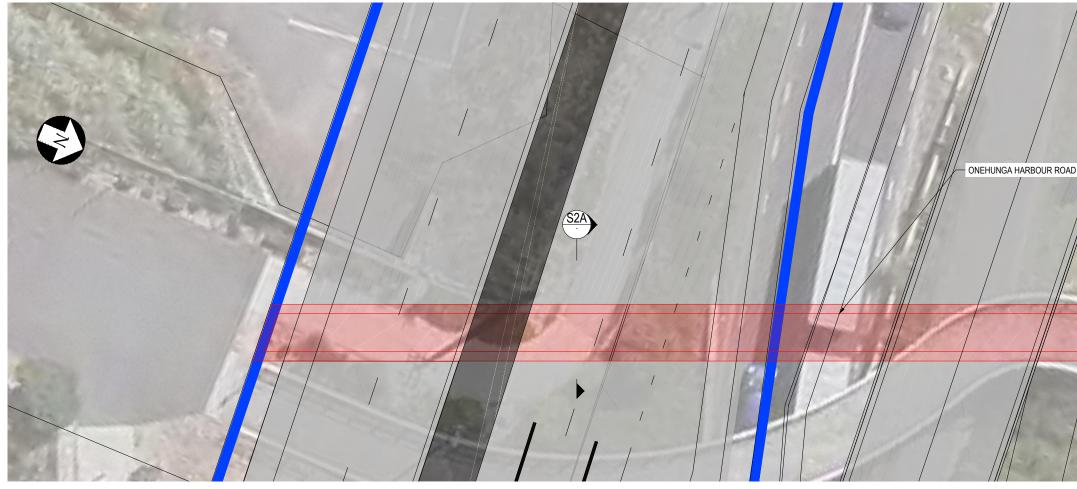


FINISHED GROUND LEVEL

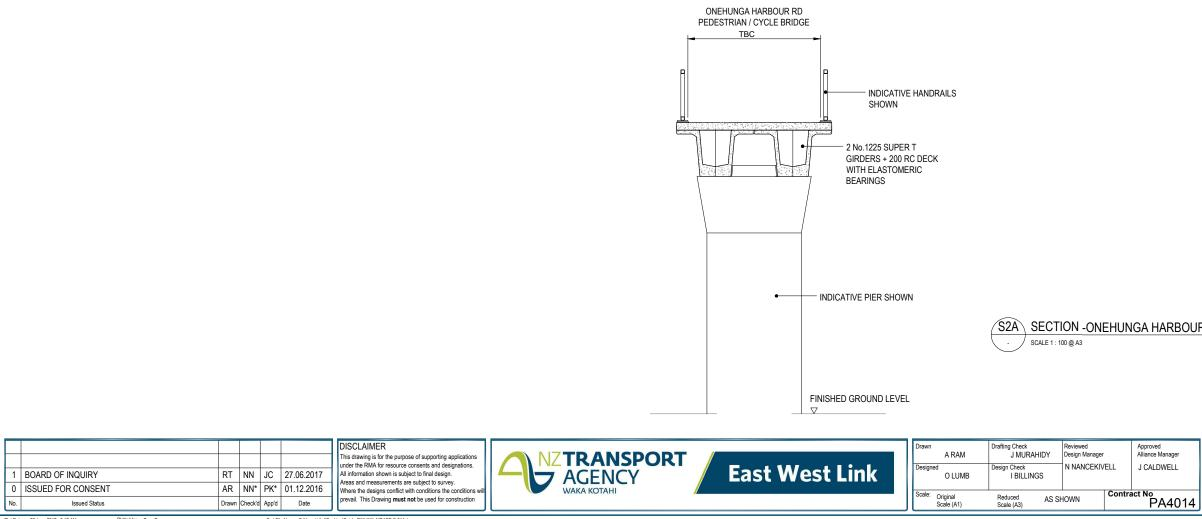
 ∇

Page 170 of 282

0 0.5 1.0 1.5 2.0 2.5n SCALE 1:100 @ A3 SIZE



PLAN SCALE 1:500 @ A3



Issued Status

Drawn Check'd App'd Date

) PEDESTRIAN / CYCLE BRIDGE

(S2A) SECTION -ONEHUNGA HARBOUR ROAD PEDESTRIAN / CYCLE BRIDGE

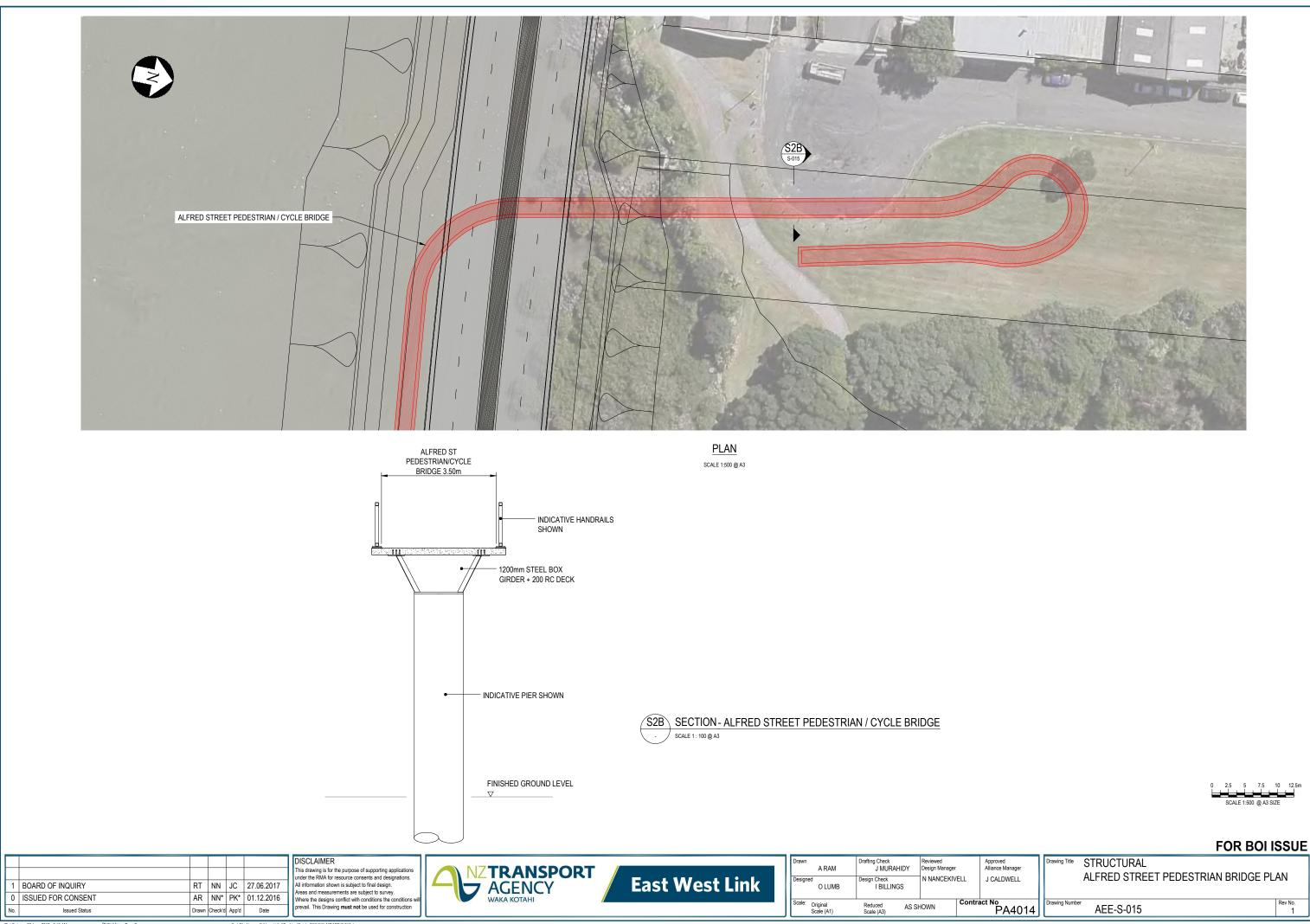
0 2.5 5 7.5 10 12.5m SCALE 1:500 @ A3 SIZE

Drawing Title STRUCTURAL ONEHUNGA HARBOUR ROAD PEDESTRIAN BRIDGE PLAN rawing Number AEE-S-014

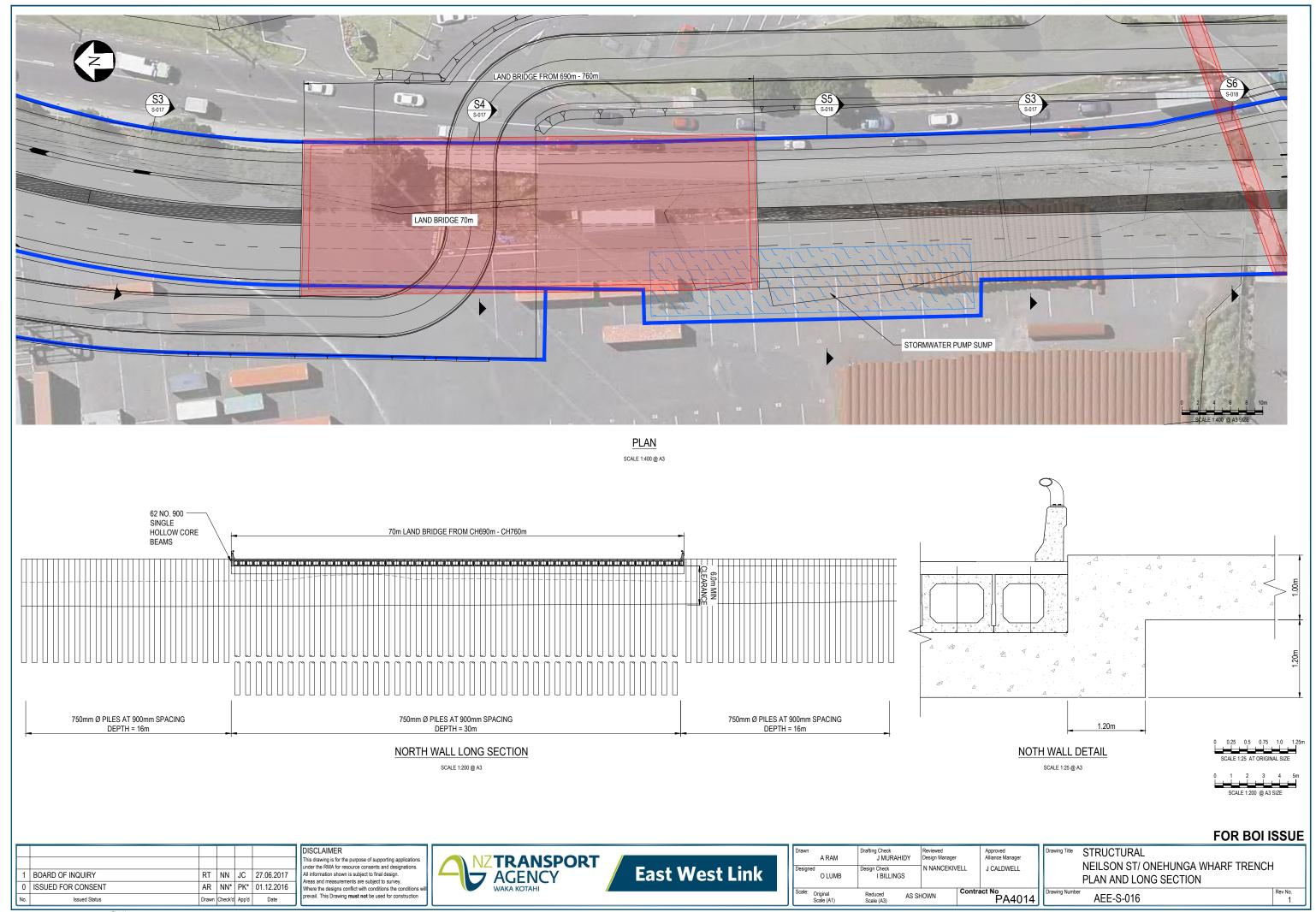
FOR BOI ISSUE

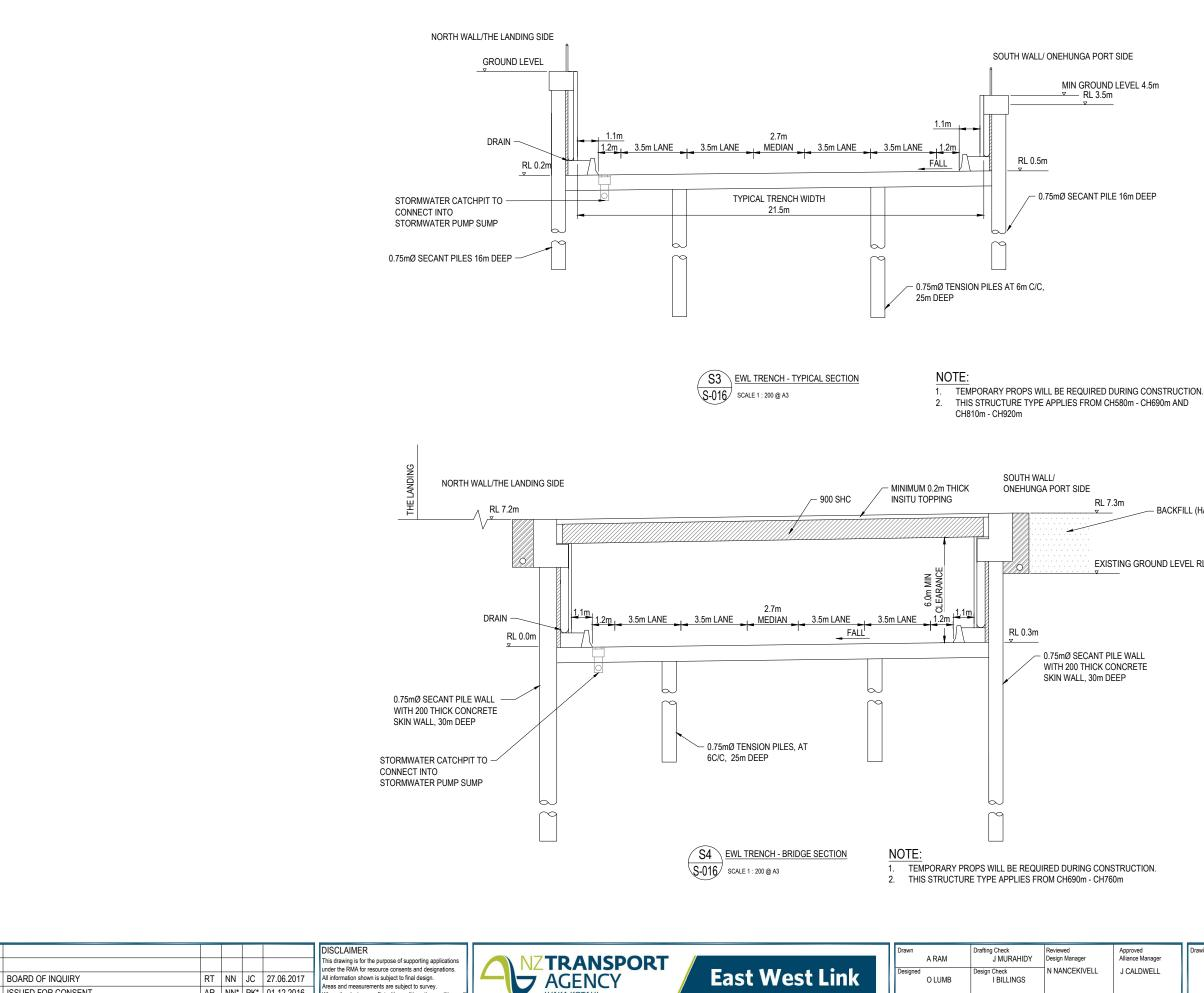
Rev No. 1

Page 171 of 282



Page 172 of 282





WAKA KOTAH

		Di u li			
Plot Date:	23 June 2017 - 3:56 PM	Plotted by:	Tony Duong	Cad File No:	C:\Users\tdhd\Desktop\Batch_EWLINK_NZ\AEE-S-017.dwg

AR NN* PK* 01.12.2016

Date

Drawn Check'd App'd

Where the designs conflict with conditions the conditions w prevail. This Drawing **must not** be used for construction

0 ISSUED FOR CONSENT

Issued Status

- BACKFILL (HARDFILL)

EXISTING GROUND LEVEL RL 3.85m

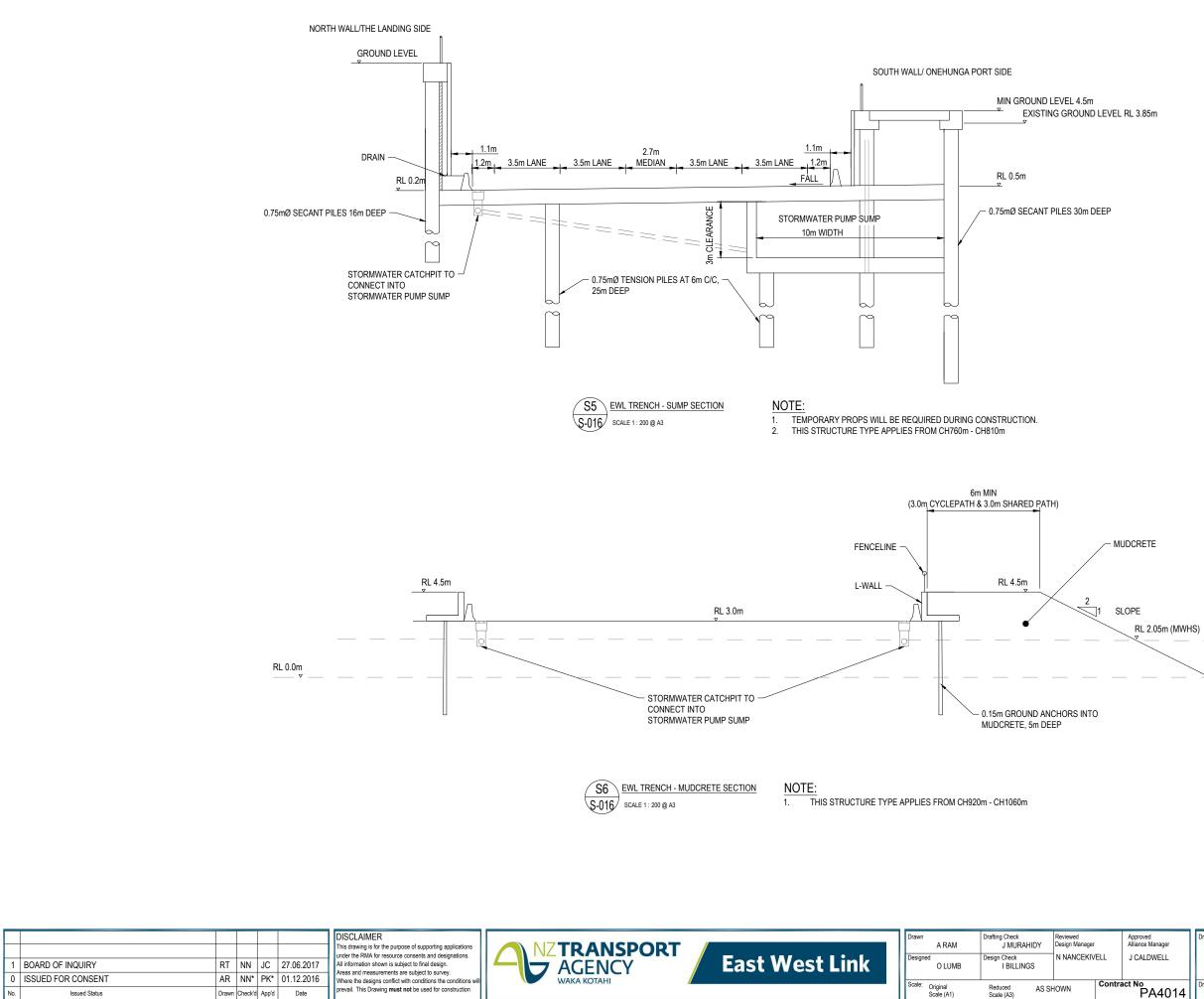
Scale: Original Scale (A1)

Reduced Scale (A3)

AS SHOWN

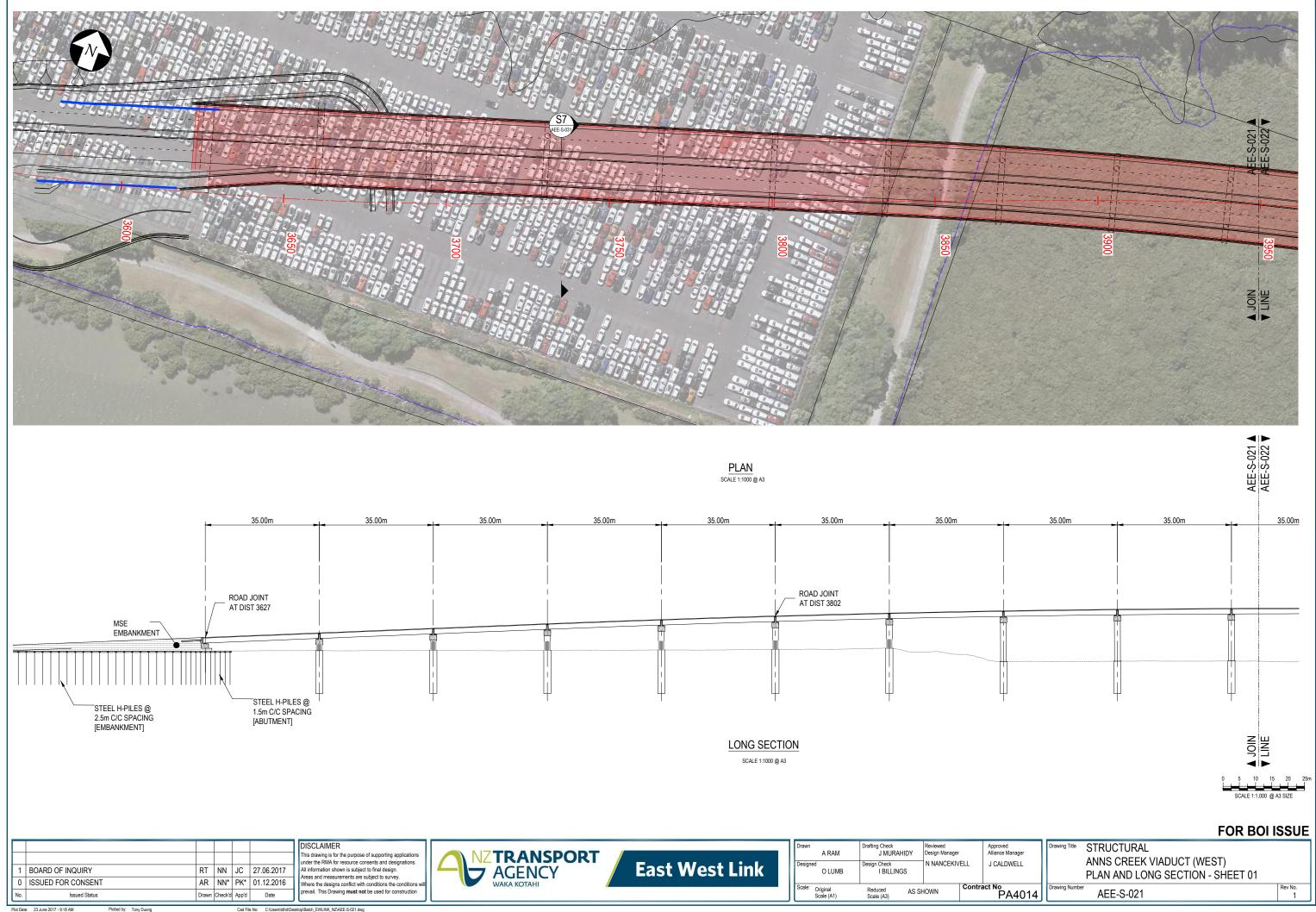
╔┥╻┥┥╻┥┥╻┥┥ SCALE 1:200 @ A3 SIZE FOR BOI ISSUE Drawing Title STRUCTURAL NEILSON ST/ ONEHUNGA WHARF TRENCH **TYPICAL CROSS SECTION - SHEET 01** Contract No PA4014 awing Numbe AEE-S-017

Page 174 of 282



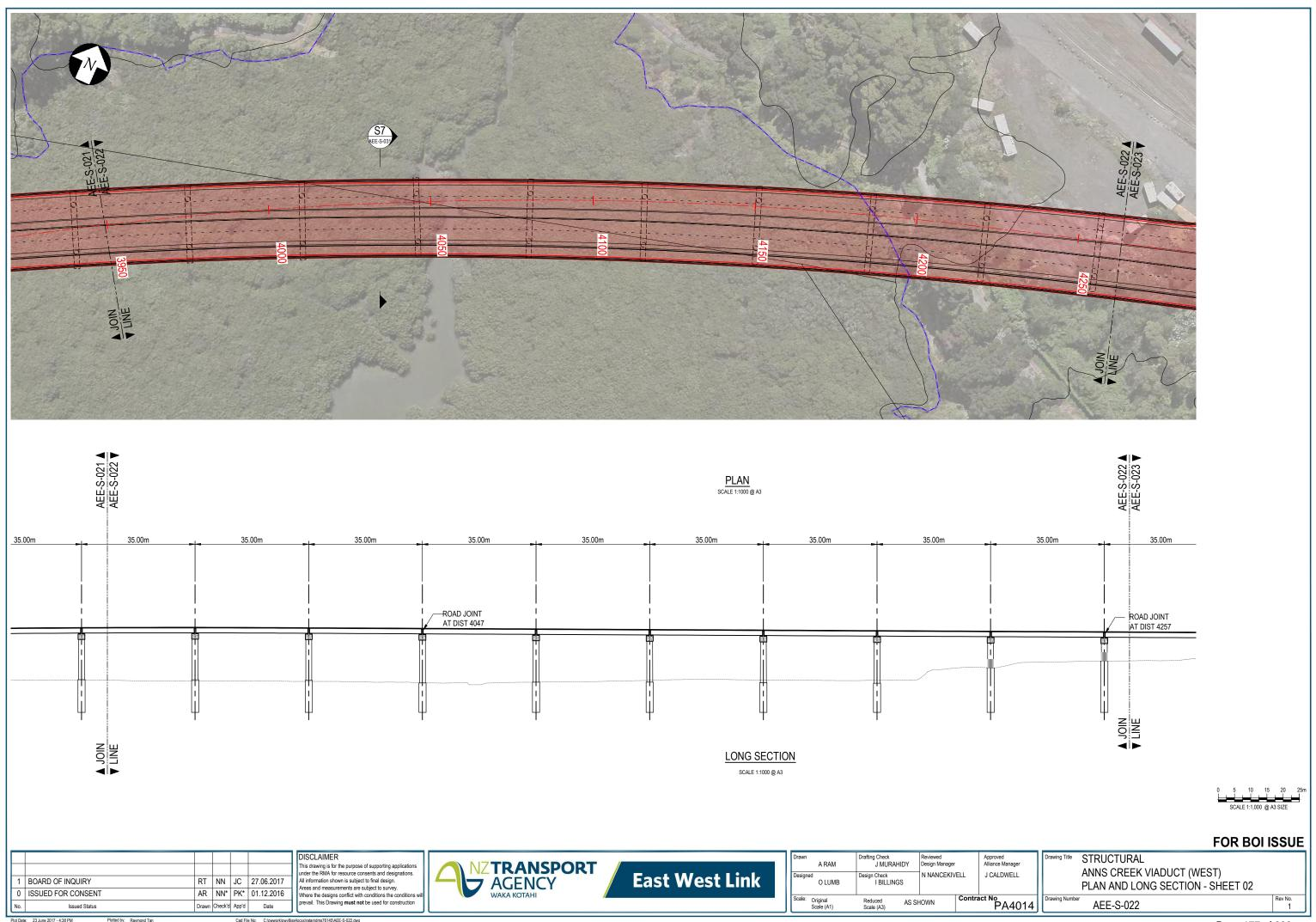
Page 175 of 282

		0 1 2 3	4 5m ZE
		FOR BOI I	SSUE
Manager	Drawing Title	STRUCTURAL	
WELL		NEILSON ST/ ONEHUNGA WHARF TRENCH	ł
		TYPICAL CROSS SECTION - SHEET 02	
44014	Drawing Number	AEE-S-018	Rev No. 1

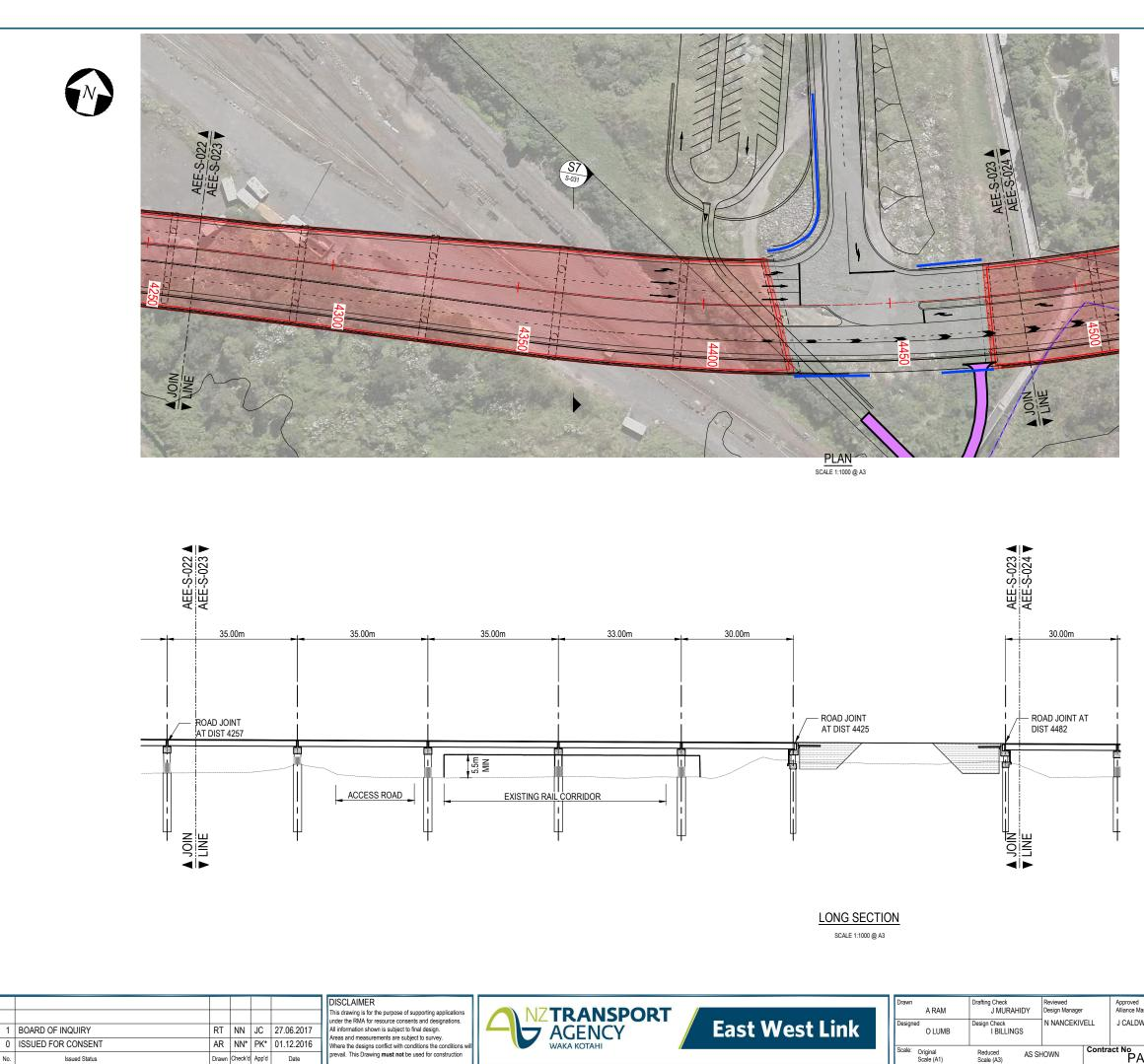


Page 176 of 282





Page 177 of 282



Plot Date: 23 June 2017 - 4:41 PM Plotted by: Raymond Tan

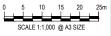
Cad File No: C:\pwwork\pwv8iss4o

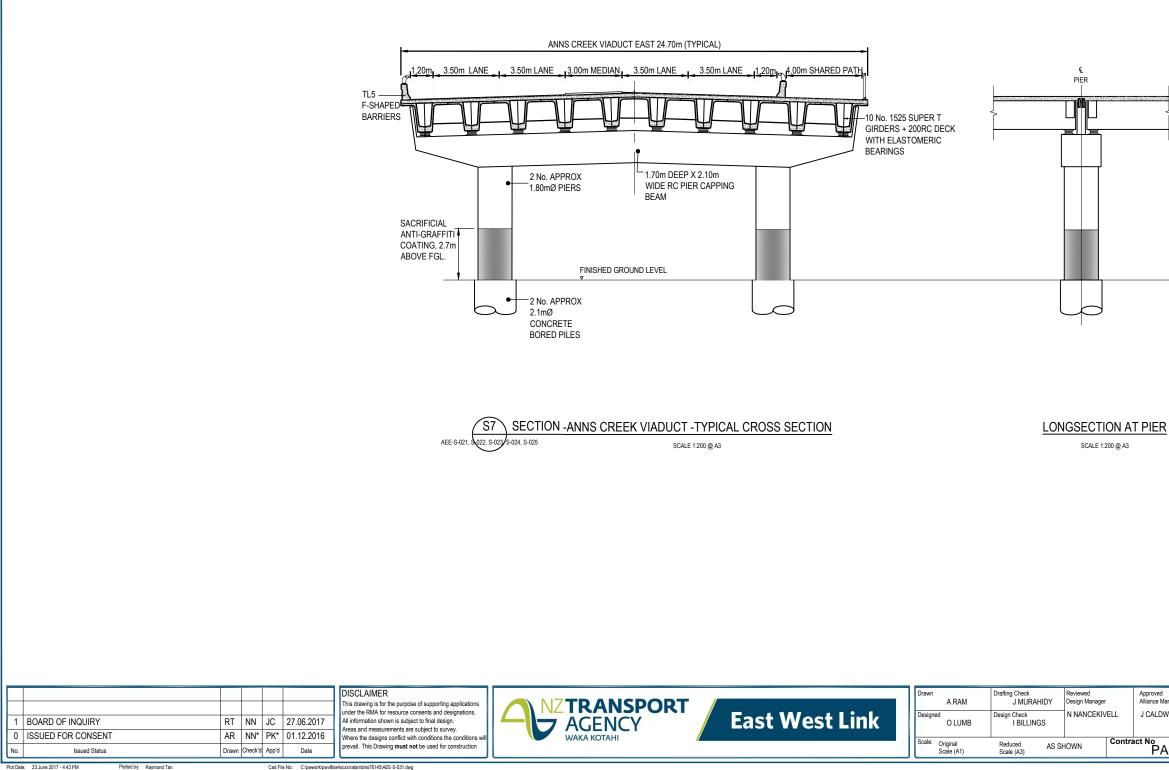
ratan\dms76145\AEE-S-023.dwg

Page 178 of 282

		OOOL
anager	Drawing Title STRUCTURAL	
VELL	ANNS CREEK VIADUCT (WEST)	
	PLAN AND LONG SECTION - SHEET 03	
4014	Drawing Number AEE-S-023	Rev No. 1
4014	AEE-S-023	Rev No. 1

FOR BOI ISSUE

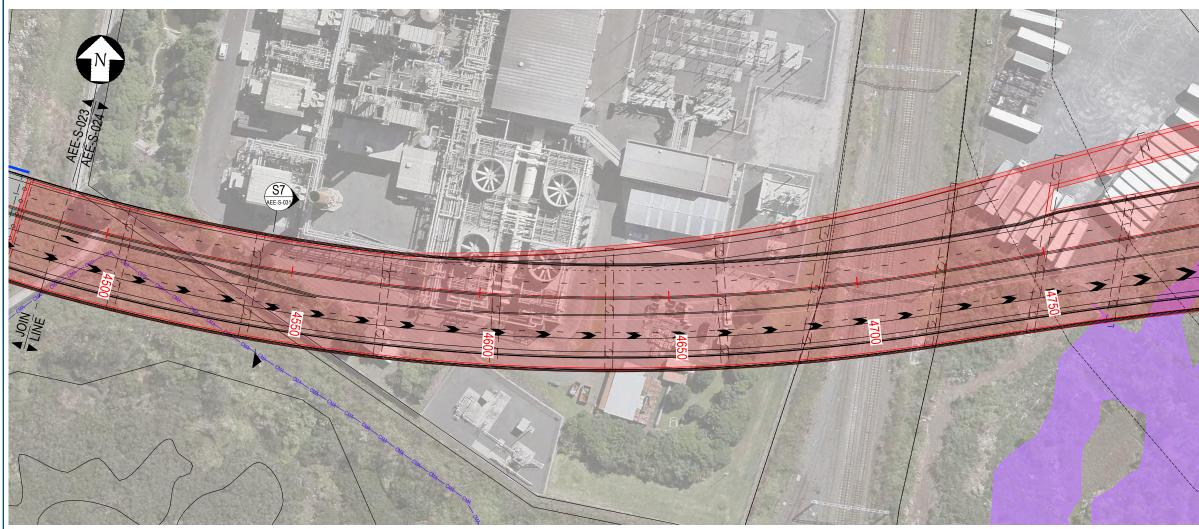


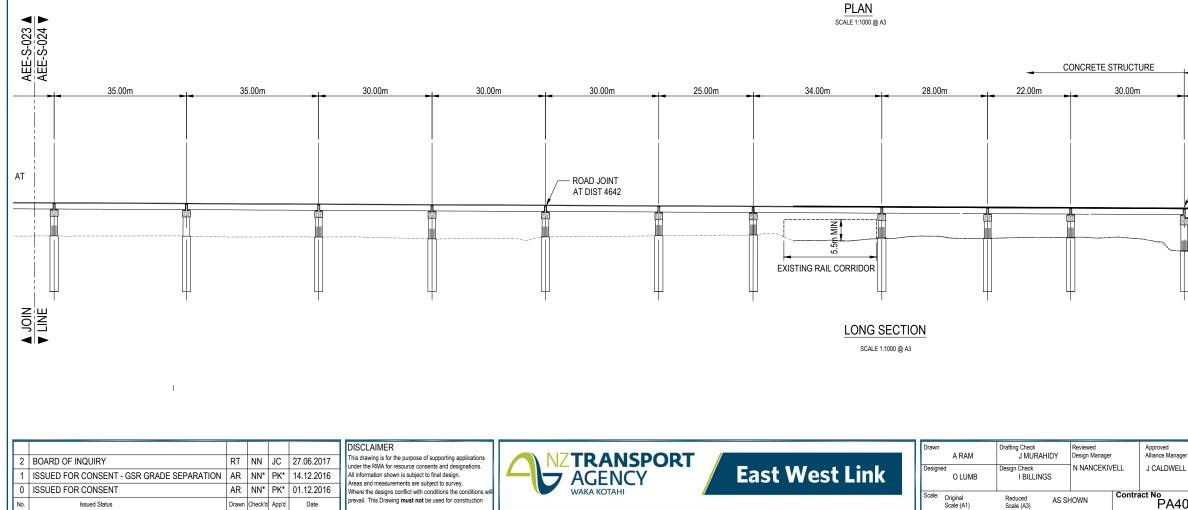


Page 179 of 282

		FOR BOI I	SSUE
inager	Drawing Title	STRUCTURAL	
VELL		ANNS CREEK VIADUCT	
		TYPICAL CROSS SECTION - SHEET 01	
4014	Drawing Number	AEE-S-031	Rev No. 1

SCALE 1:200 @ A3 SIZE





WAKA KOTAHI

Scale: Original Scale (A1)

Reduced Scale (A3)

AS SHOWN

23 June 2017 - 9:19 AM Cad File No

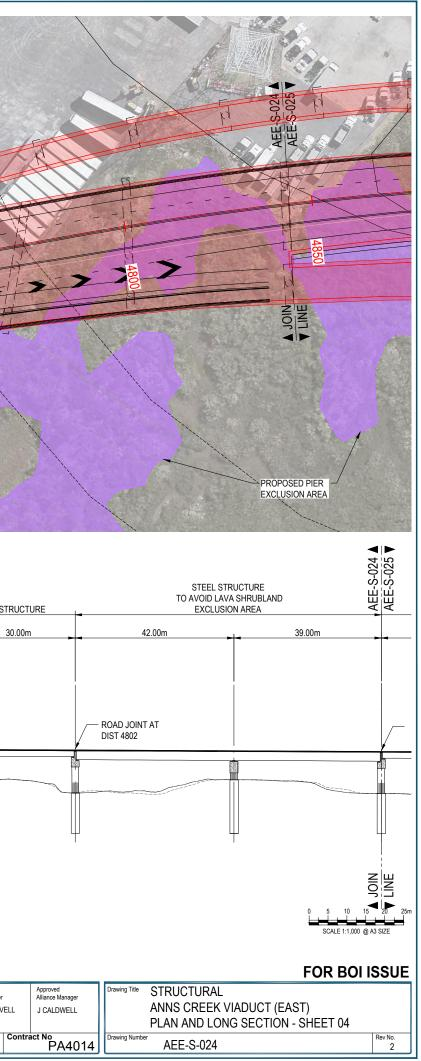
0 ISSUED FOR CONSENT

Issued Status

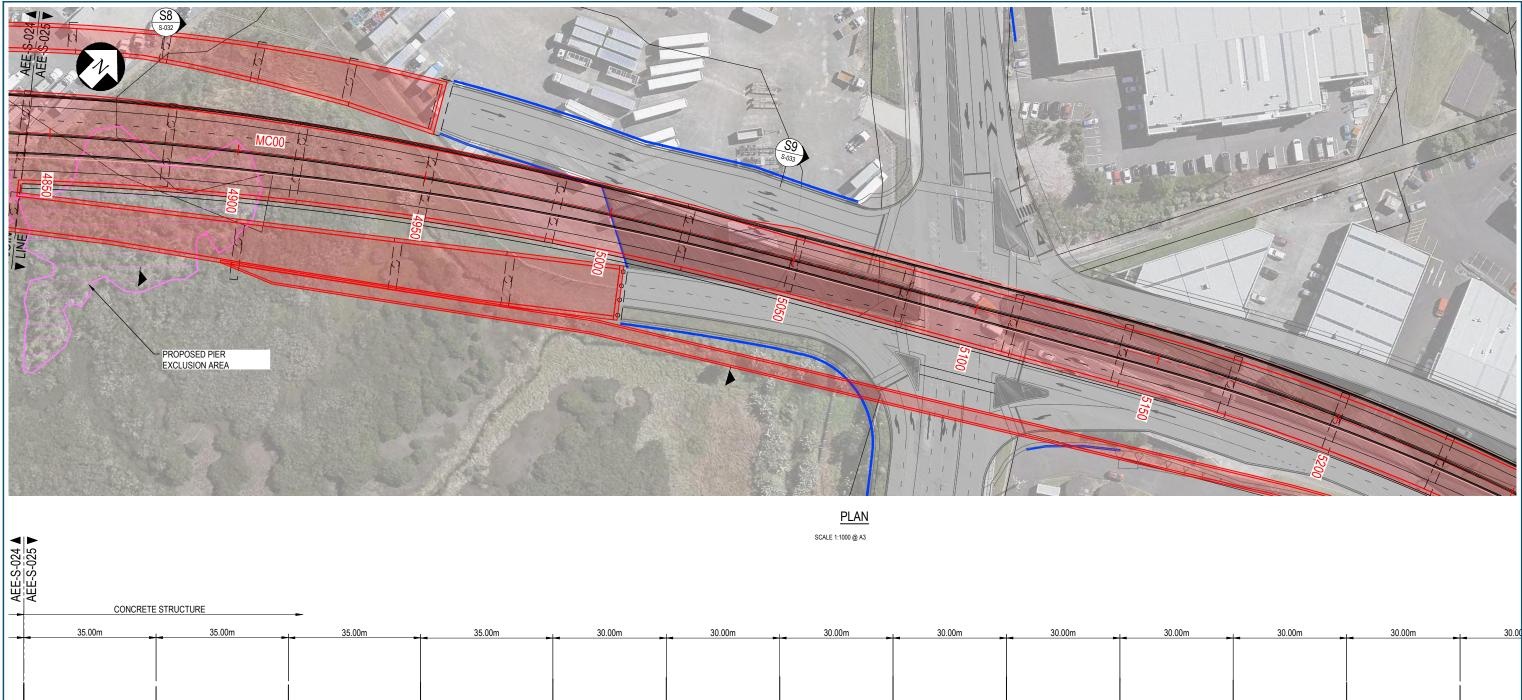
AR NN* PK* 01.12.2016

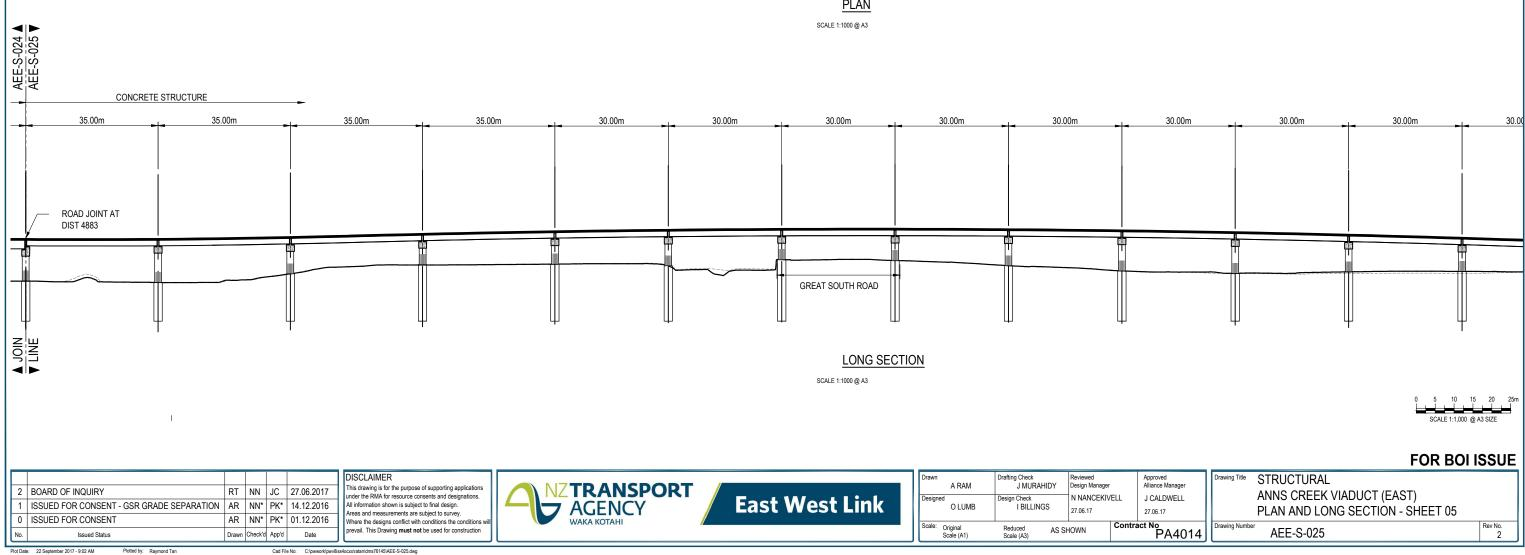
Date

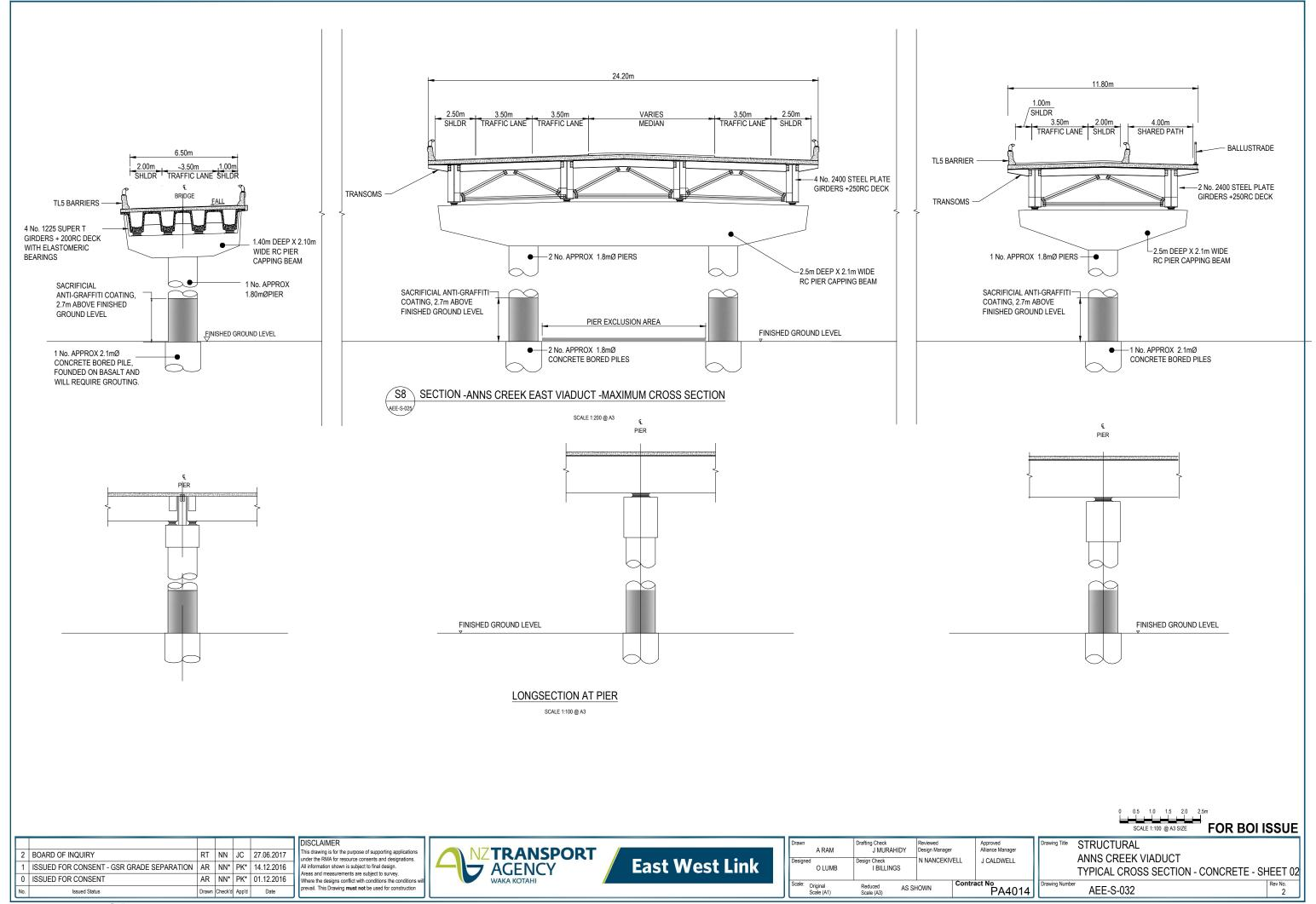
Drawn Check'd App'd

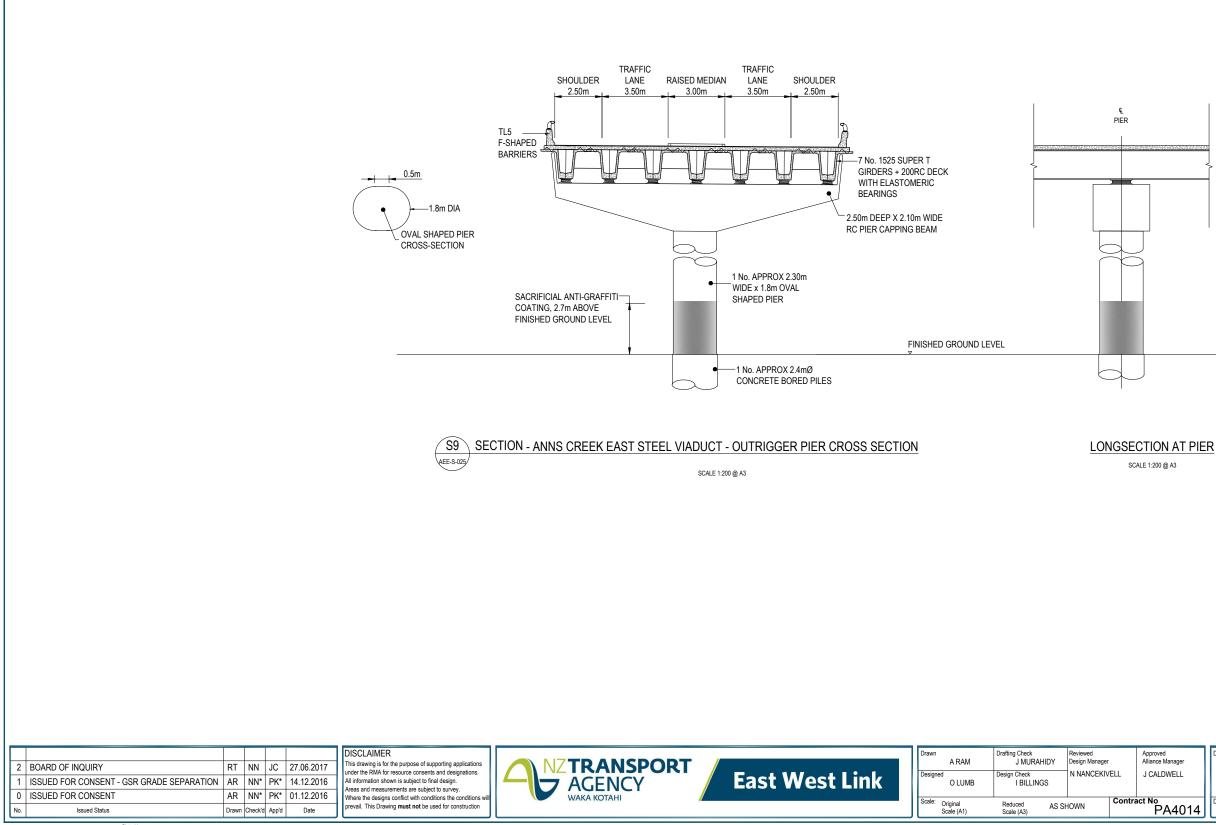


Page 180 of 282







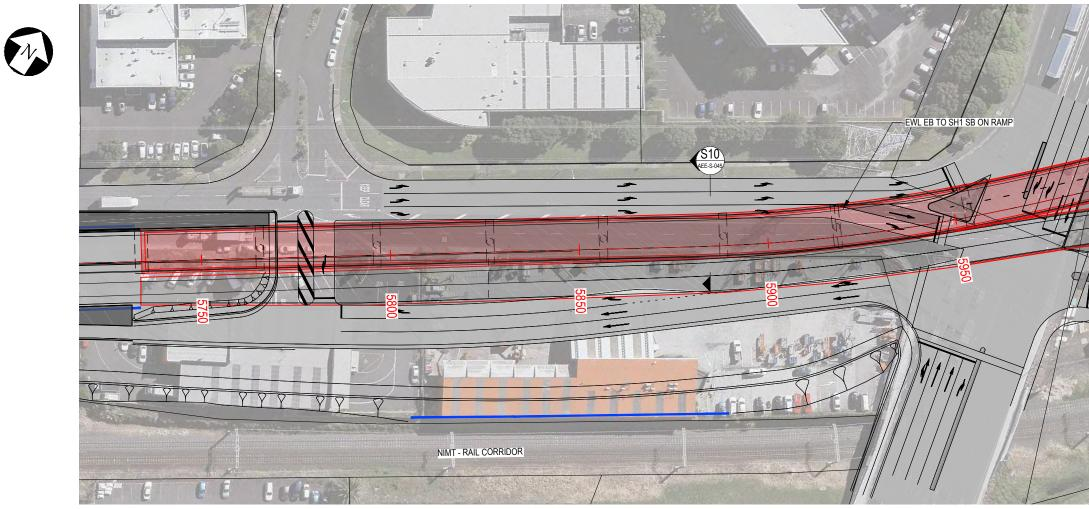


SCALE 1:200 @ A3 SIZE

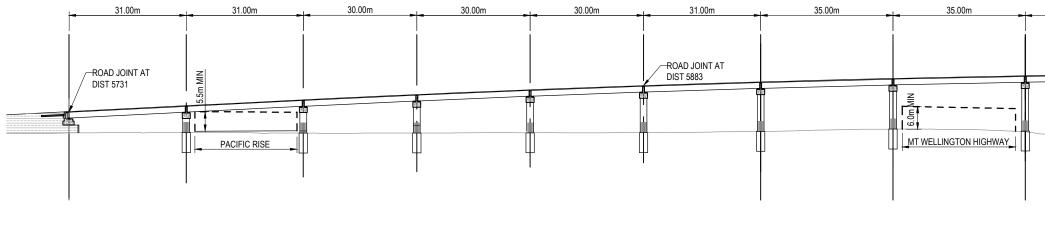
FOR BOI ISSUE

Drawing Title STRUCTURAL ANNS CREEK VIADUCT TYPICAL CROSS SECTION rawing Number AEE-S-033

Rev No. 2



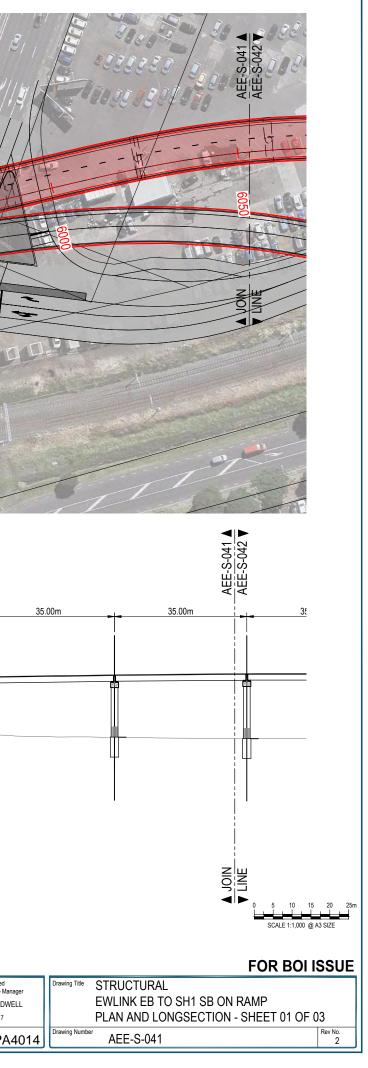
PLAN SCALE 1:1000 @ A3

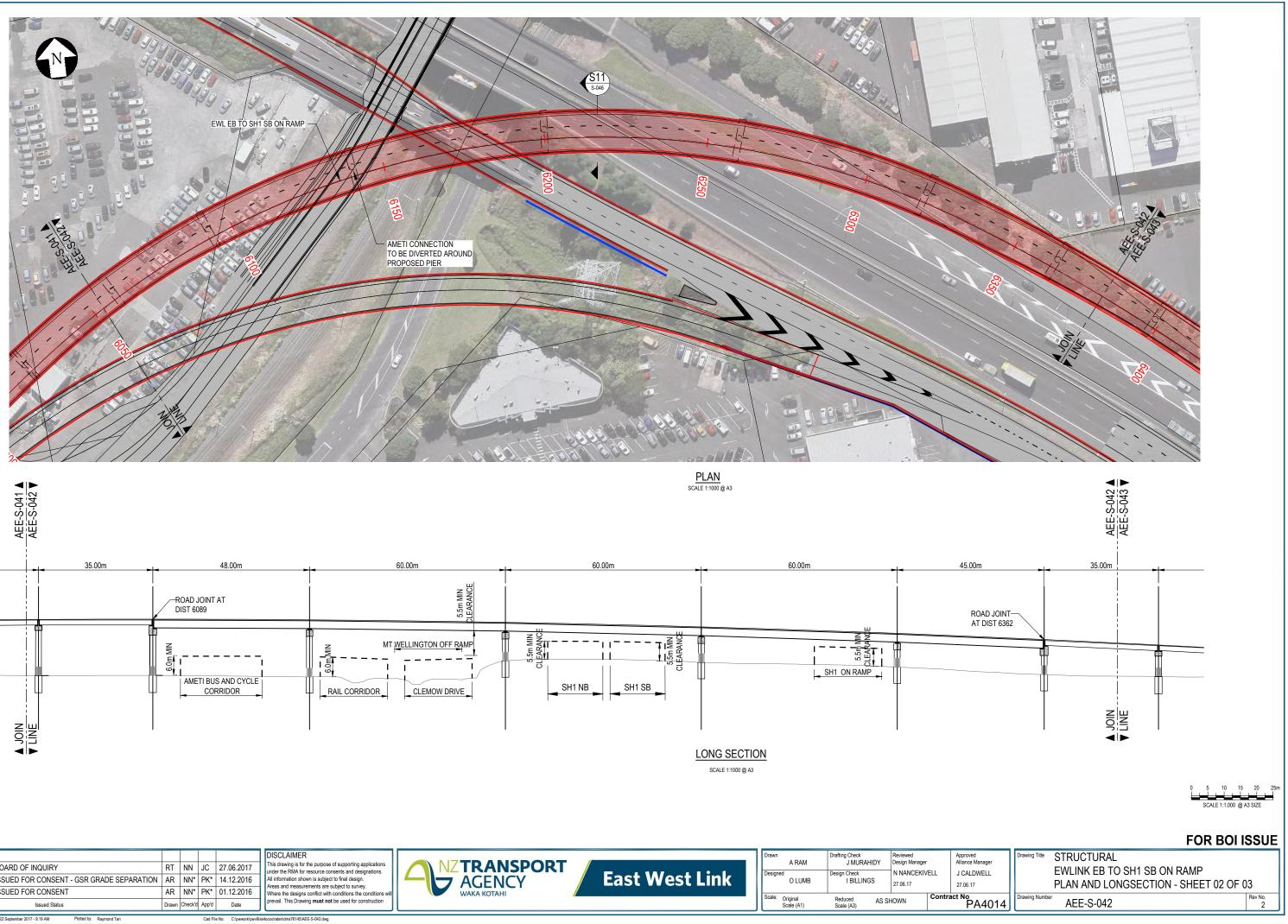


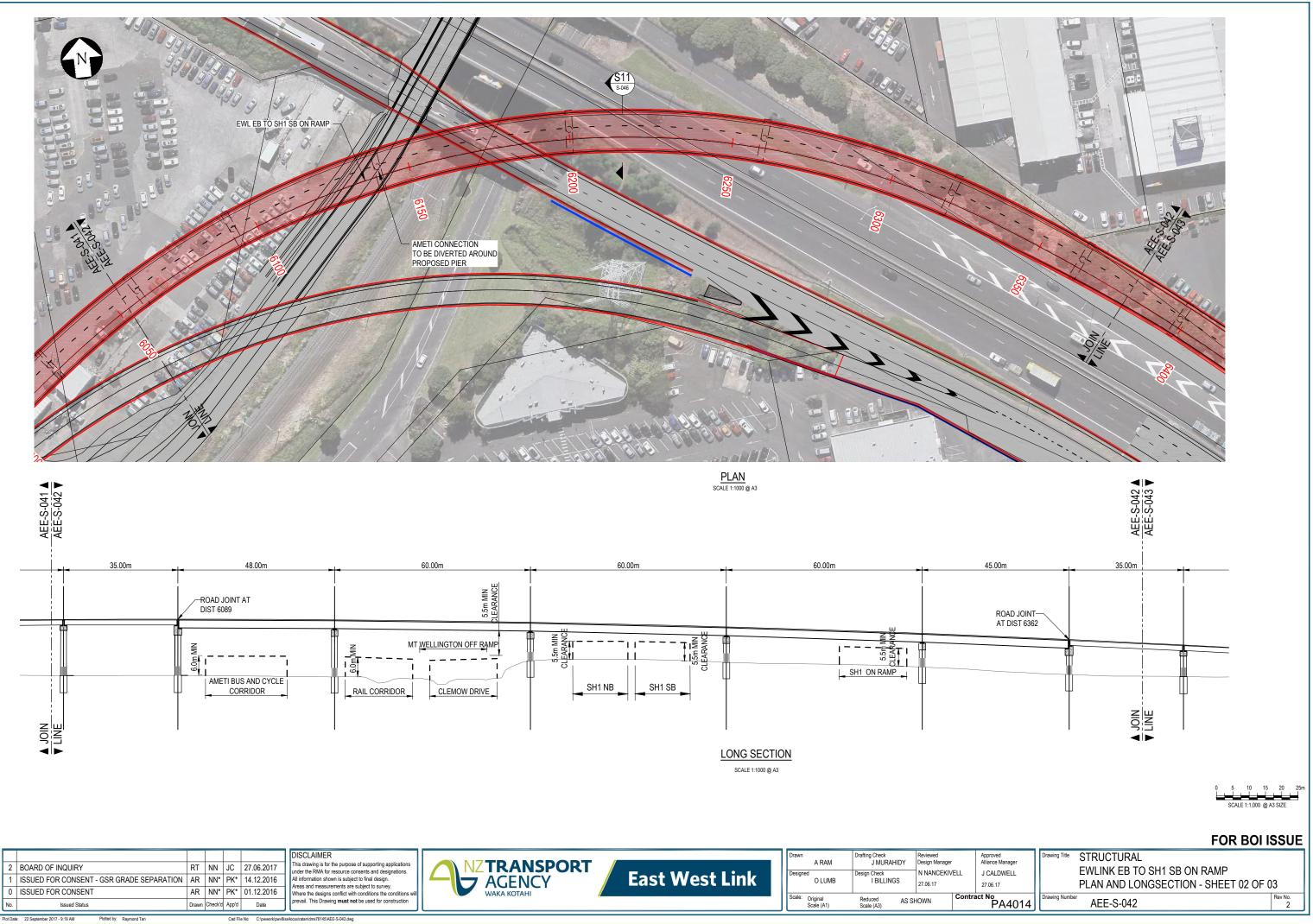
LONG SECTION

SCALE 1:1000 @ A3

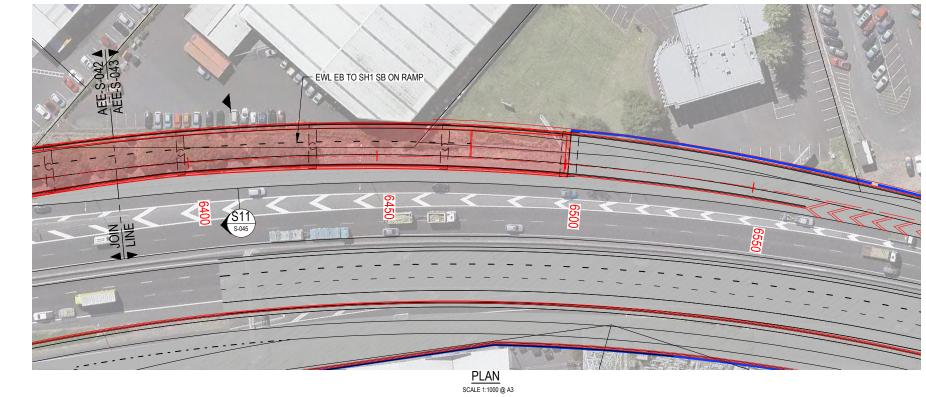
						DISCLAIMER This drawing is for the purpose of supporting applications	-		Drav	vn A RAM	Drafting Check J MURAHIDY	Reviewed Design Manager	Approved Alliance Man
2	BOARD OF INQUIRY	RT	NN	JC	27.06.2017	under the RMA for resource consents and designations.			Des	innod	Design Check	N NANCEKIVELI	L J CALDW
1	ISSUED FOR CONSENT - GSR GRADE SEPARATION	AR	NN*	PK*		All information shown is subject to final design. Areas and measurements are subject to survey.		East West Link	Des	O LUMB	I BILLINGS	27.06.17	27.06.17
0	ISSUED FOR CONSENT	AR	NN*	PK*	04 40 0040	Where the designs conflict with conditions the conditions will			502	0			ontract No
No.	Issued Status	Drawn	Check'd	App'd	Date	prevail. This Drawing must not be used for construction				e: Original Scale (A1)	Reduced AS Scale (A3)	SHOWN	PA

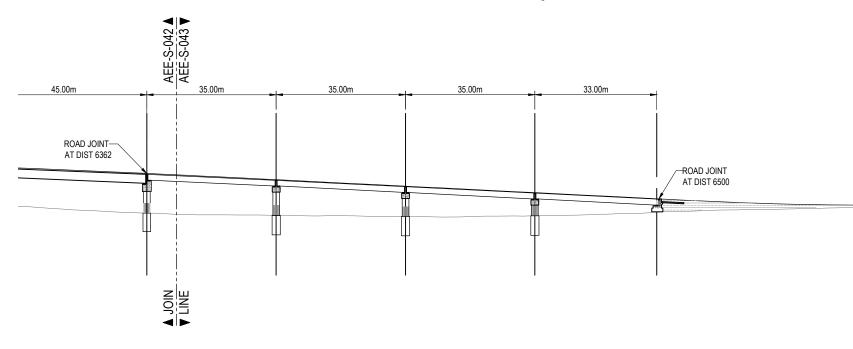








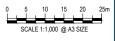




LONG SECTION

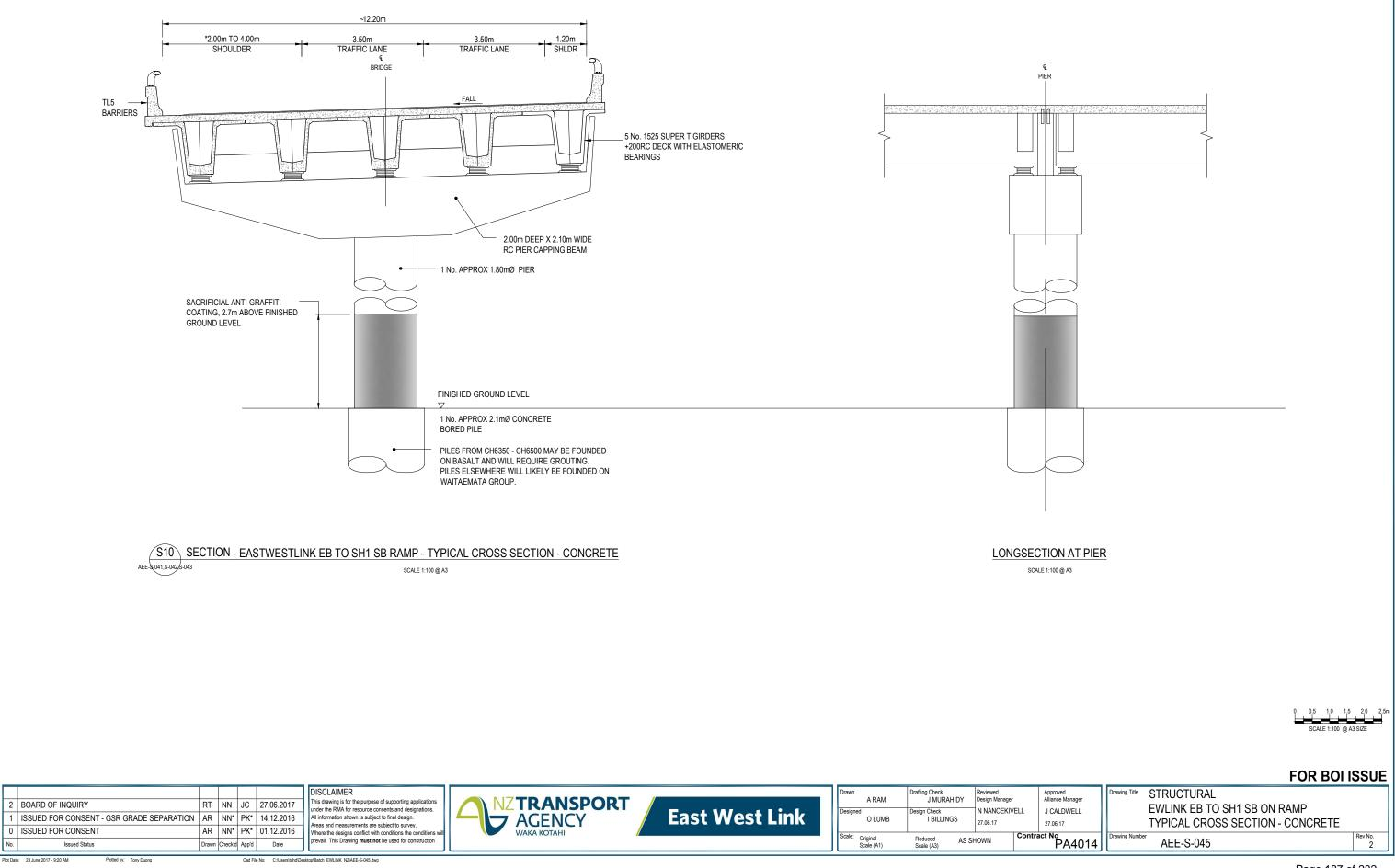
SCALE 1:1000 @ A3

1 ISSUED FOR CONSENT - GSR GRADE SEPARATION AR	NN JC 27.06.2017 NN* PK* 14.12.2016 NN* PK* 01.12.2016	DISCLAIMER This drawing is for the purpose of supporting applications under the RMA for resource consents and designations. All information shown is subject to final design. Areas and measurements are subject to survey. Where the designs conflict with conditions the conditions will conflict The purport on the purport of the conditions will conflict The purport on the purport of the conditions will conflict The purport on the purport of the purport of the conditions will conflict The purport on the purport of the purport of the purport of the purport of the purport of the purport of the purport of the purport of the purport of the purport of the purport of the purport of the purport of the purport of the purport of the purport of the	AGENCY WAKA KOTAHI	est Link	Drafting Check J MURAHIDY Design Manager Design Manager N NANCEKIVELL 27.06.17 Reduced AS SHOWN Co	27.06.17
No. Issued Status Drawn C	Check'd App'd Date	prevail. This Drawing must not be used for construction		Scale (A1)	Scale (A3)	PA40

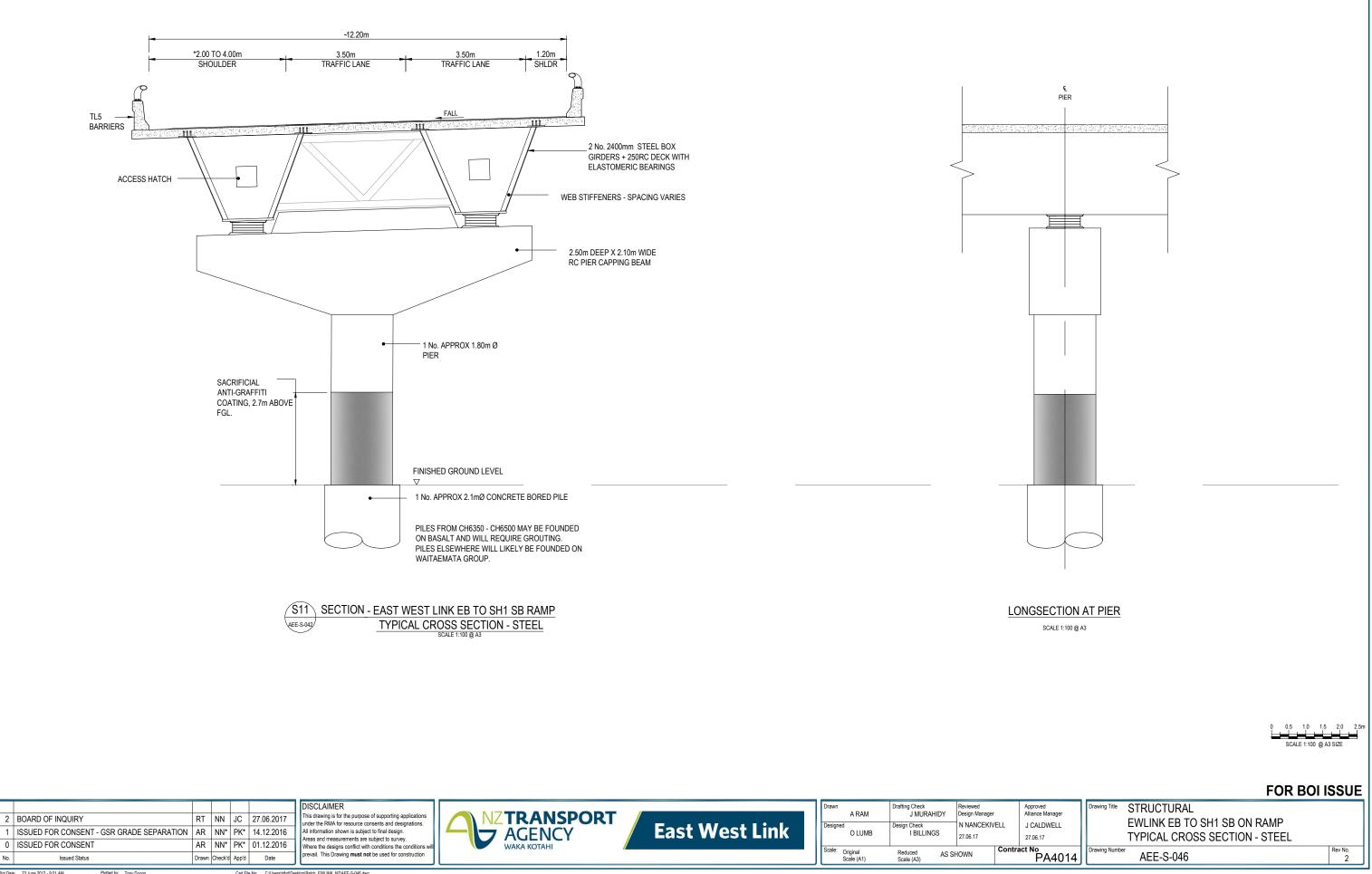


FOR BOI ISSUE

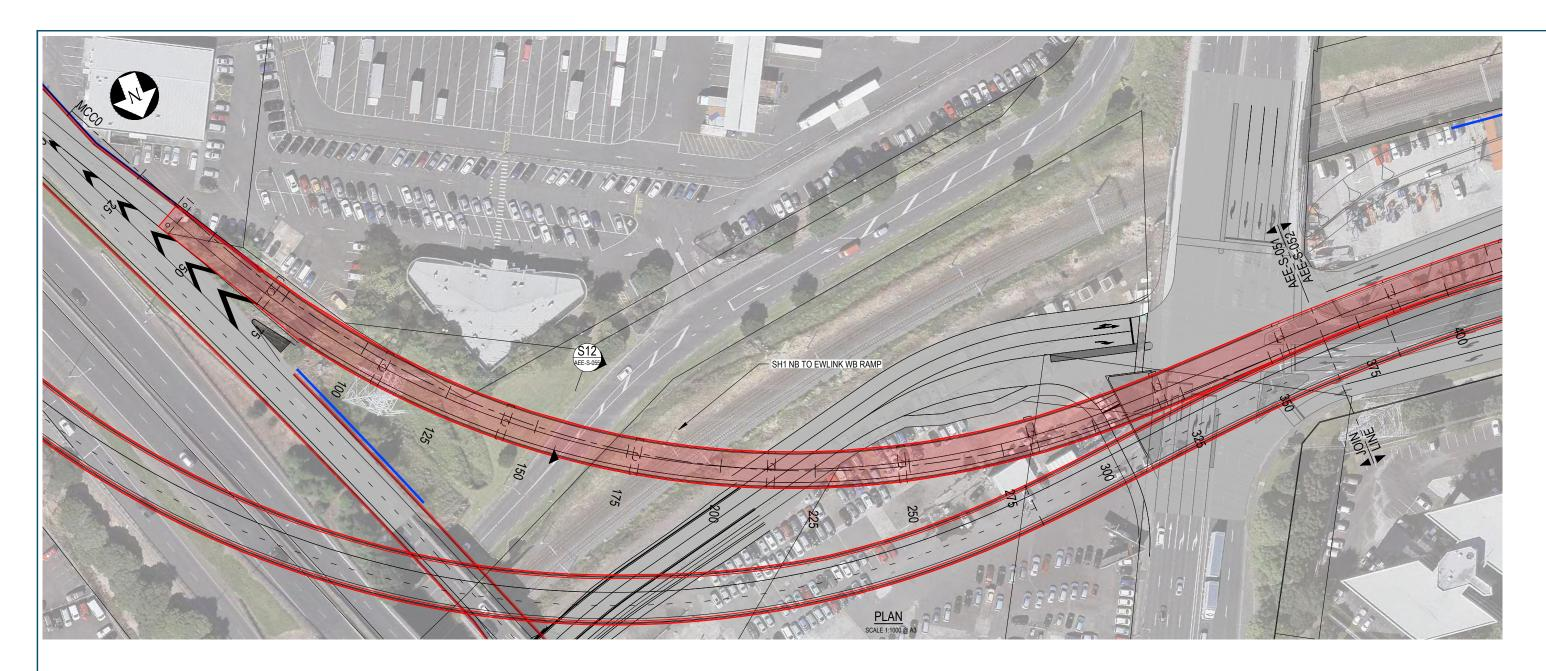
ager	Drawing Title	STRUCTURAL				
ELL		EWLINK EB TO SH1 SB ON RAMP				
PLAN AND LONGSECTION -SHEET 03 OF 03						
4014	Drawing Numbe	AEE-S-043	Rev No. 2			

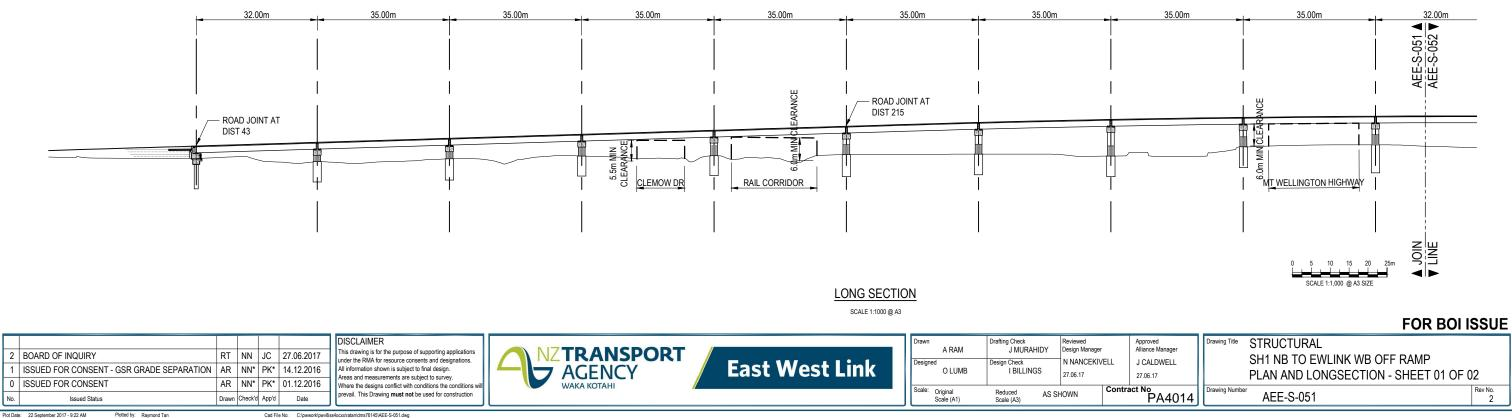


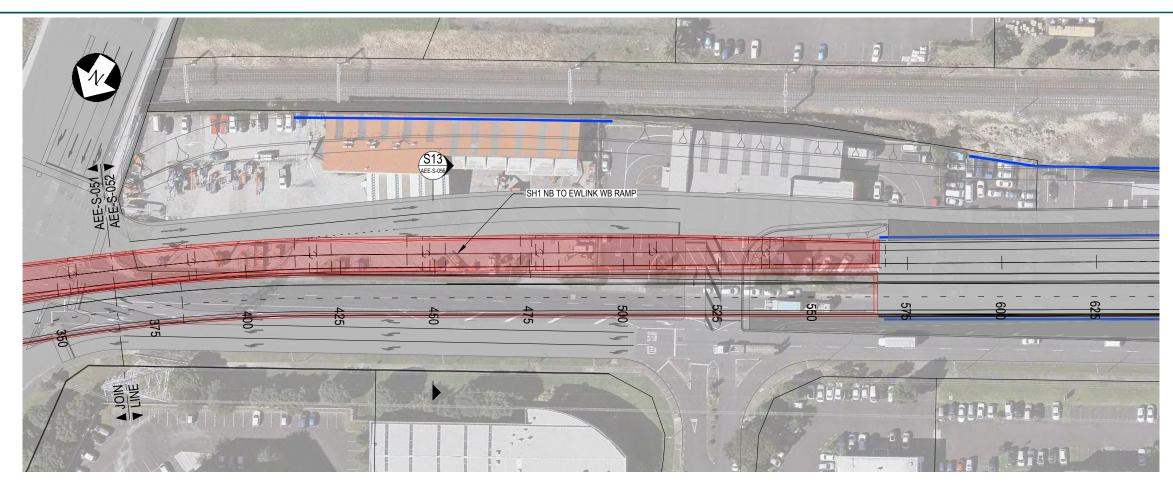
Page 187 of 282

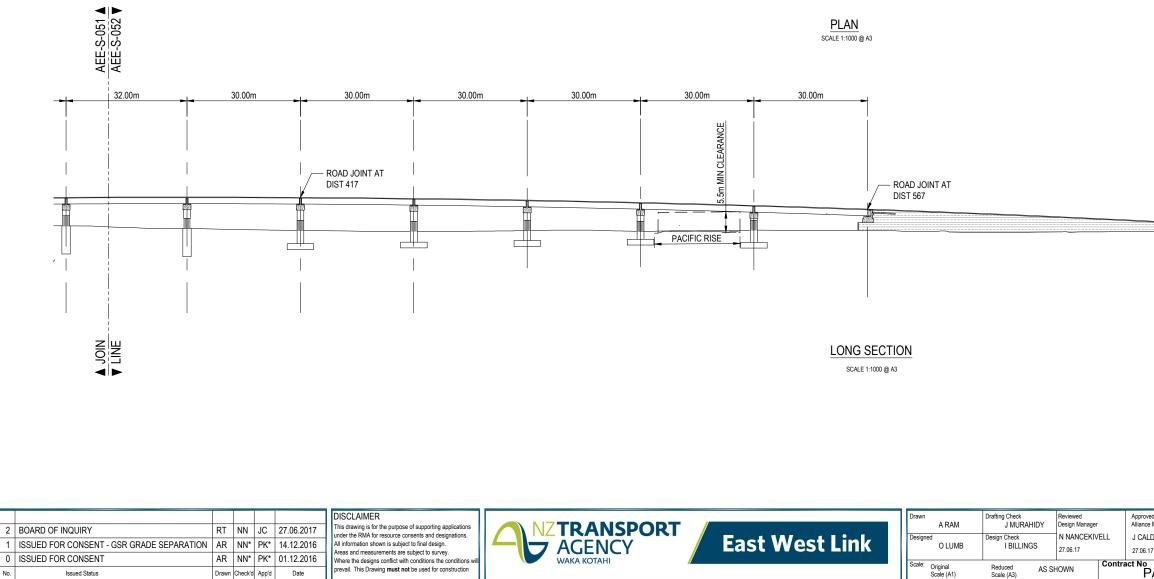


Page 188 of 282



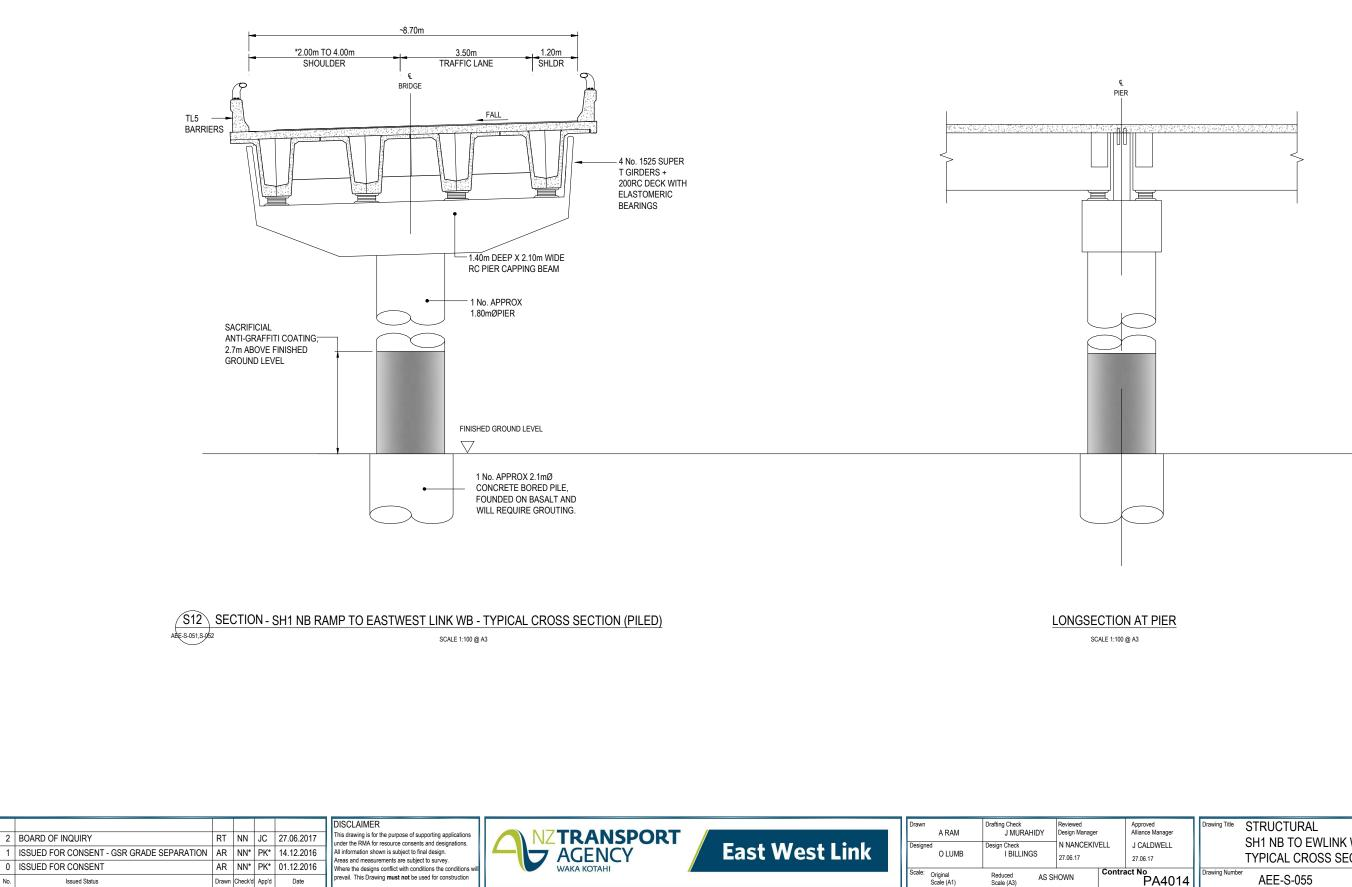






Page 190 of 282

	0 5 10 15 20 25m
	FOR BOI ISSUE
ed Manager	
DWELL	SH1 NB TO EWLINK WB OFF RAMP
7	PLAN AND LONGSECTION - SHEET 01 OF 02
A4014	Drawing Number AEE-S-052 Rev No. 2



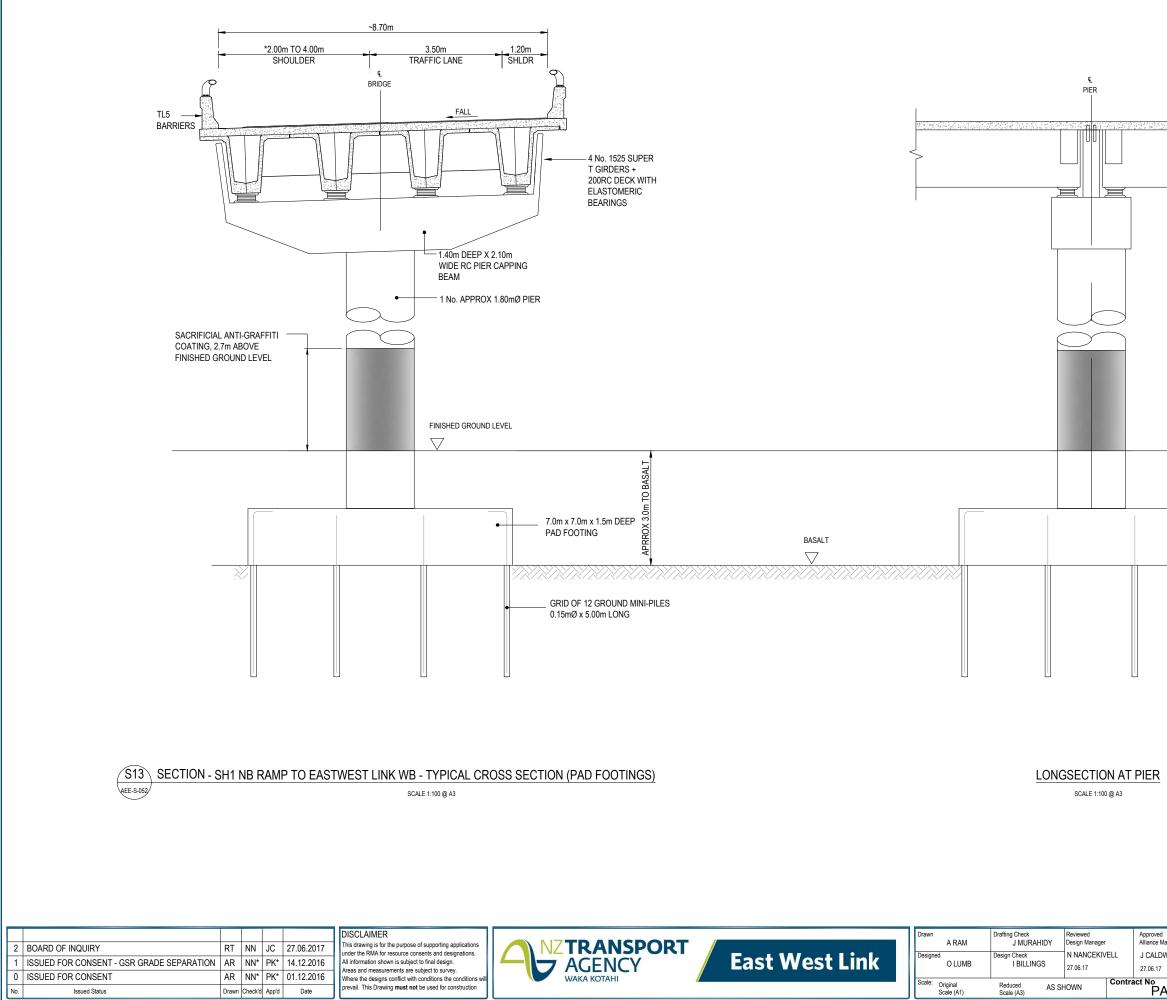
Plot Date:	23 June 2017 - 9:21 AM	Plotted by: Tony Duong	Cad File No:	C:\Users\tdhd\Desktop\Batch_EWLINK_NZ\AEE-S-055.dwg

Drawn Check'd App'd Date

Issued Status

Page 191 of 282

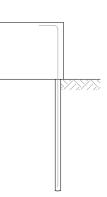
		0 0.5 1.0 1.5 2.0 2.5m SCALE 1:100 @ A3 SIZE	
		FOR BOI ISSUE	
d Manager DWELL 7	Drawing Title	STRUCTURAL SH1 NB TO EWLINK WB OFF RAMP TYPICAL CROSS SECTION - SHEET 01 OF 02	
A4014	Drawing Numbe	AEE-S-055 Rev No. 2	
		Dage 101 of 282	Ī



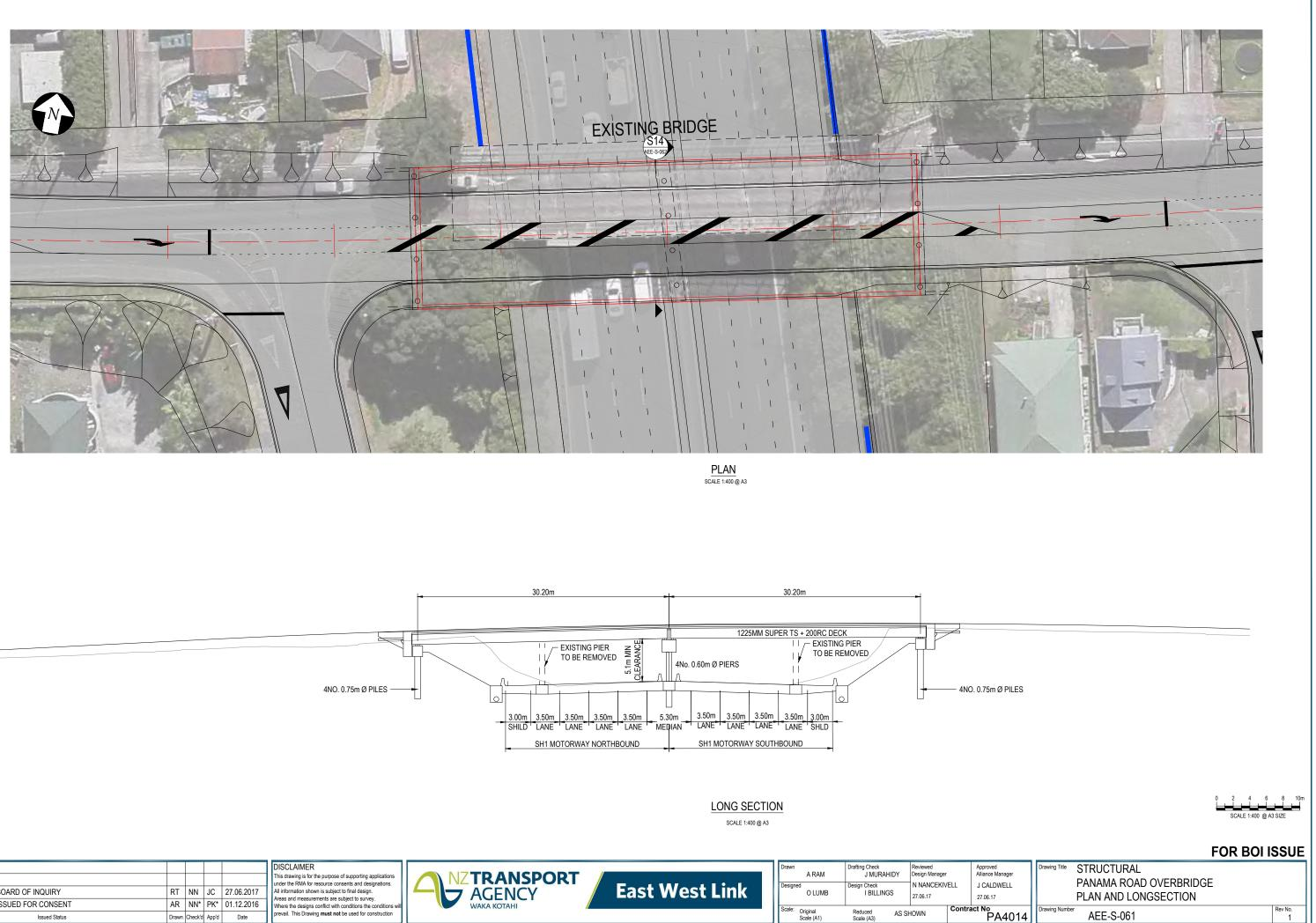
Page	192	of	282
------	-----	----	-----

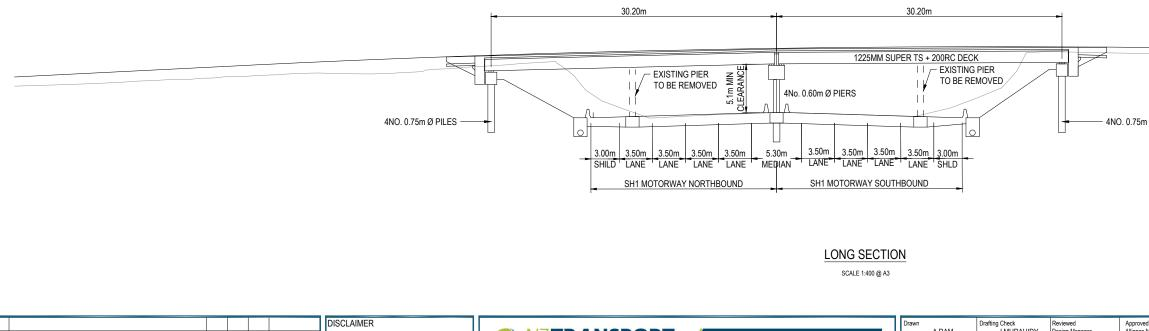
) 0.5 1.0 1.5 2.0 2.4 SCALE 1:100 @ A3 SIZE

	FOR BOI ISSUE
anager	Drawing Title STRUCTURAL
VELL	SH1 NB TO EWLINK WB OFF RAMP
	TYPICAL CROSS SECTION - SHEET 2 OF 02
4014	Drawing Number AEE-S-056 Rev No. 2

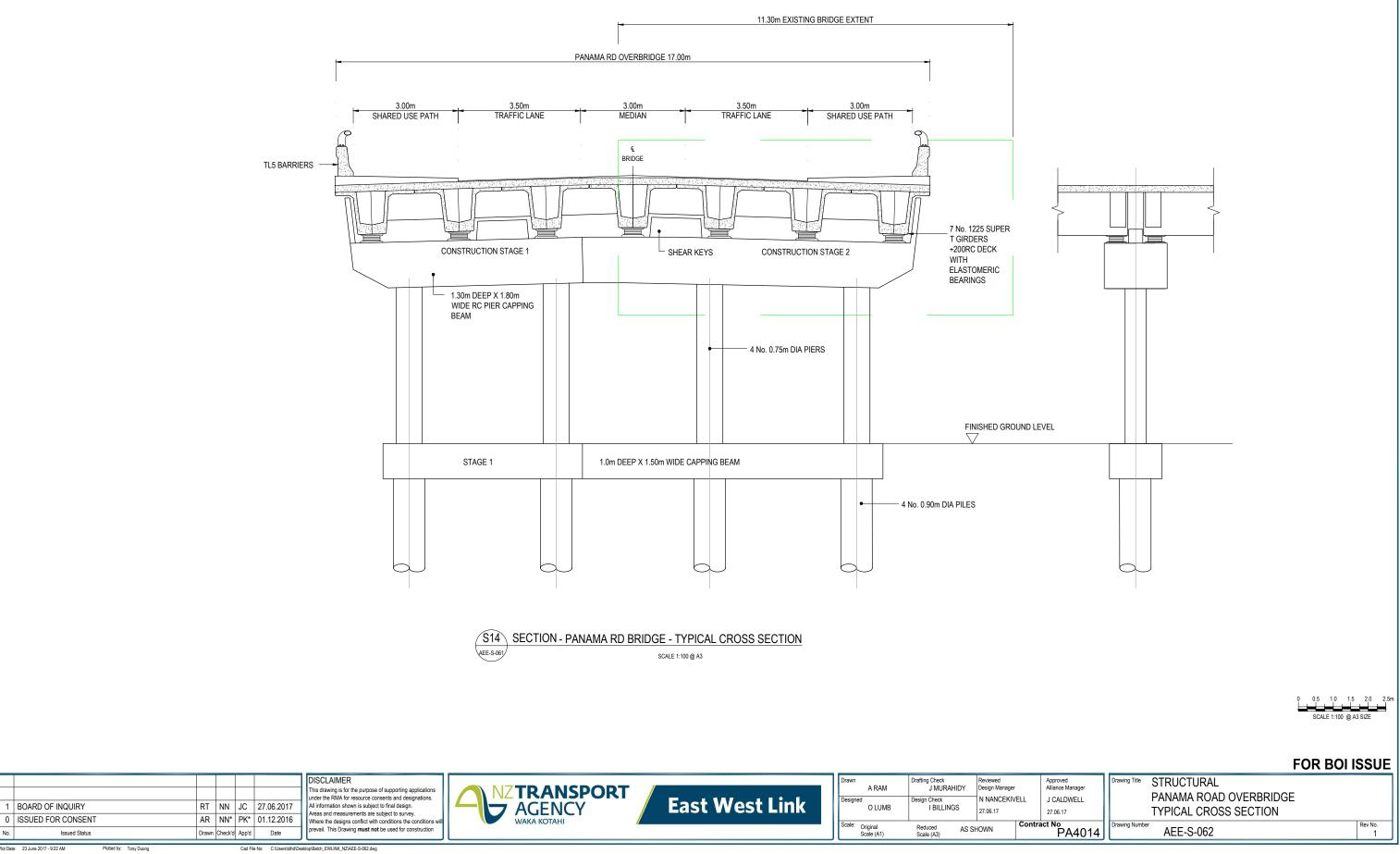






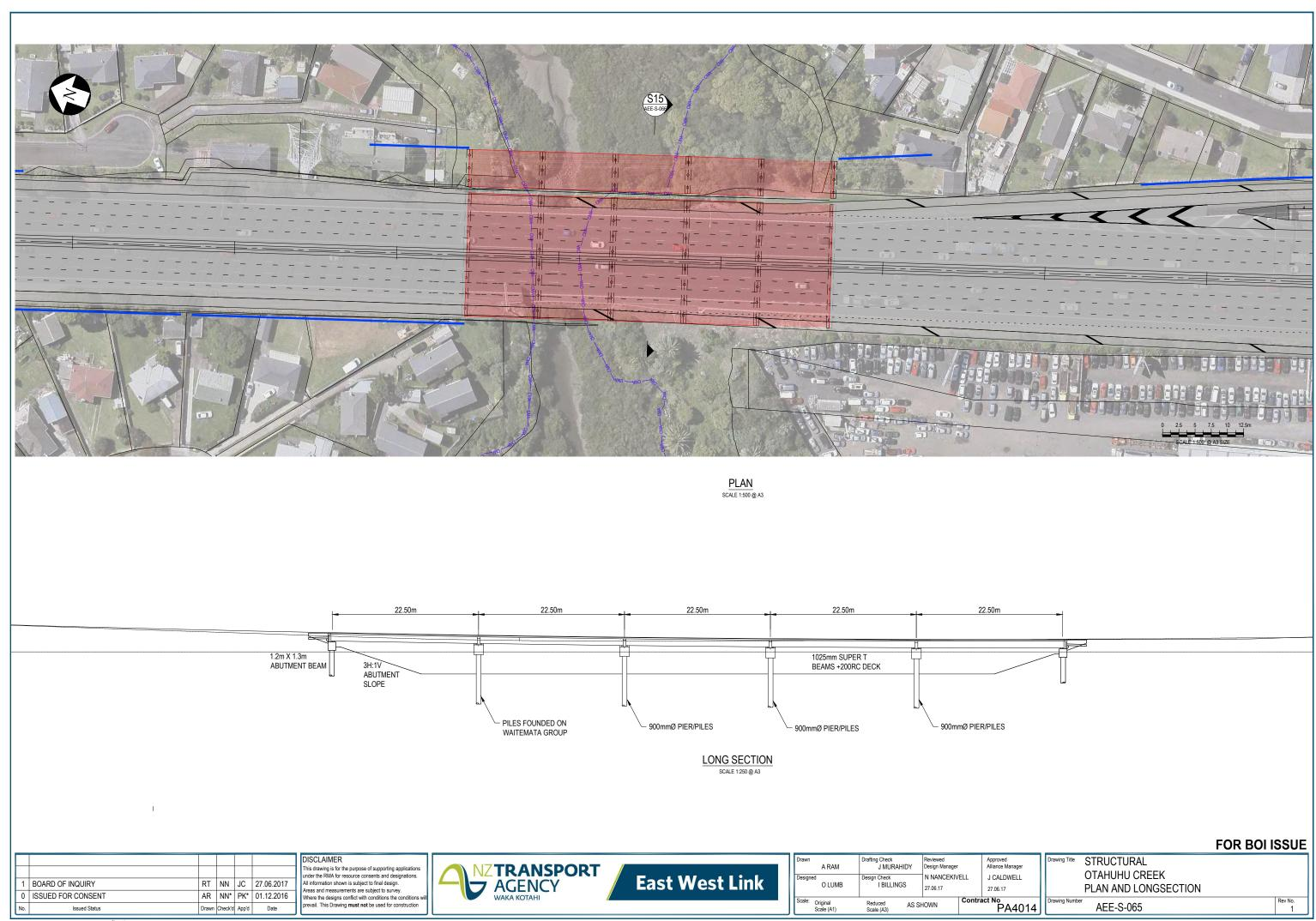


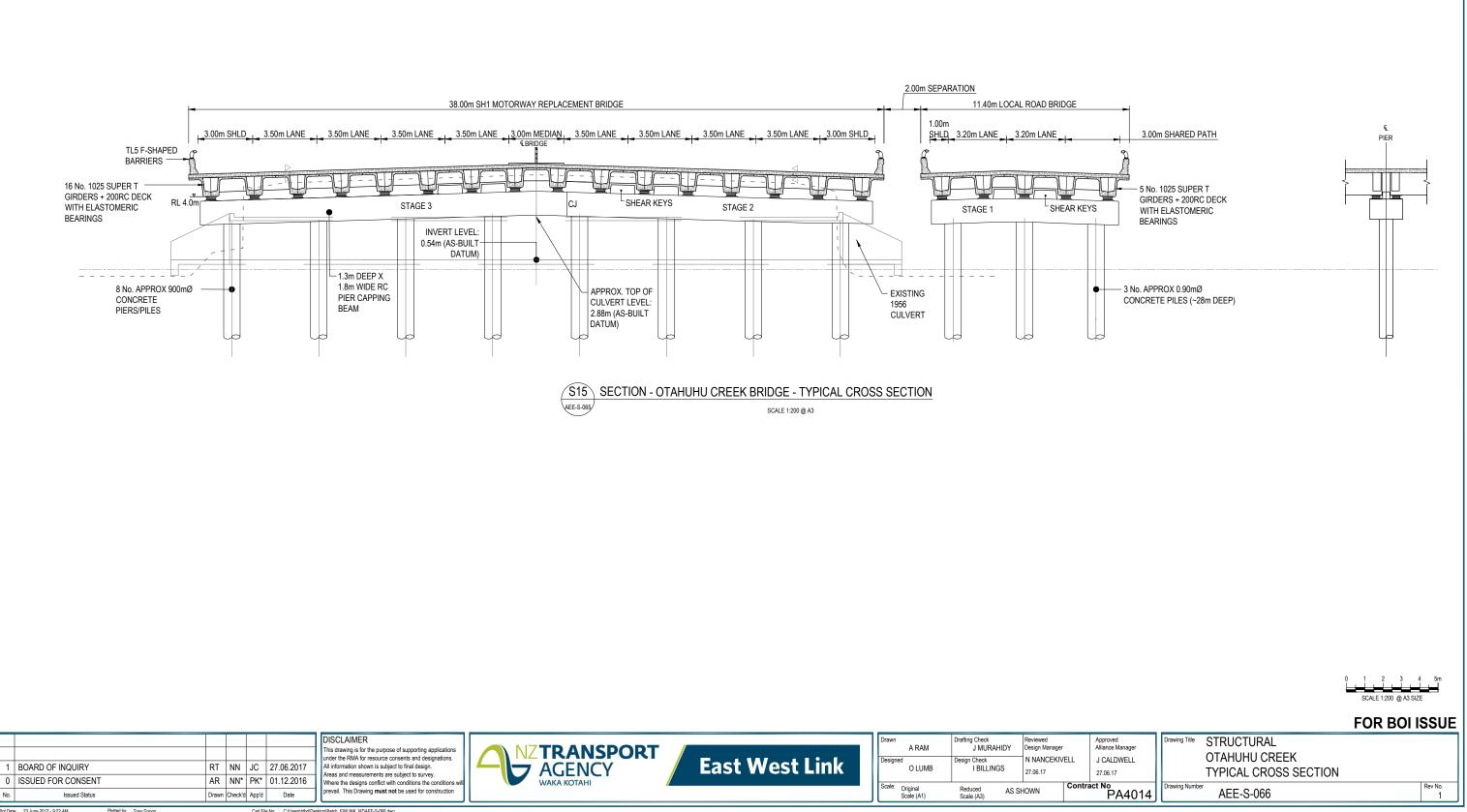
11						DISCLAIMER				Dra		Drafting Check	Reviewed	Appro
						This drawing is for the purpose of supporting applications under the RMA for resource consents and designations.				De	A RAM	J MURAHIDY Design Check	Design Manager N NANCEKIVELL	
1	BOARD OF INQUIRY	RT	NN J	IC	27.06.2017	All information shown is subject to final design. Areas and measurements are subject to survey.	-		East West Link		O LUMB	I BILLINGS	27.06.17	27.0
0	ISSUED FOR CONSENT	AR	NN* F	РК*	01.12.2016	Where the designs conflict with conditions the conditions will		WAKA KOTAHI		Sca	ale: Original			ontract N
No.	Issued Status	Drawn 0	heck'd A	vpp'd	Date	prevail. This Drawing must not be used for construction			Ľ	Scale (A1)	Reduced AS S Scale (A3)	SHOWN		
Plot Da	le: 23 June 2017 - 9:22 AM Plotted by: Tony Duong		(Cad File	No: C:\Users\tdhd\De:	ktop\Batch_EWLINK_NZ\AEE-S-061.dwg				_				

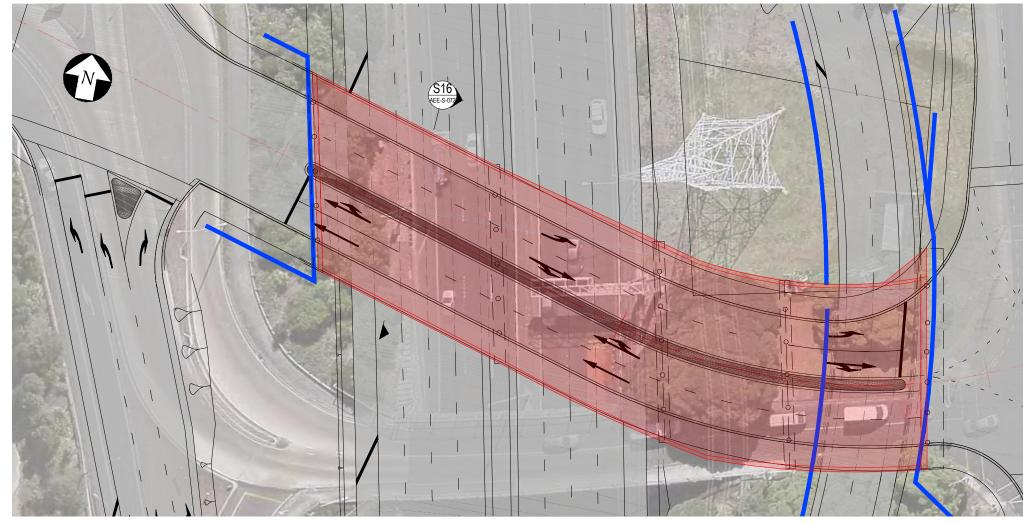


No.	Issued Status		Drawn 0	Check'd	App'd	Date		prevail. This Drawing must not be used for construction	JI	
Plot Date:	23 June 2017 - 9:22 AM	Plotted by: Tony Duong			Cad File N	c:\Users\tdhd	Desk	top\Batch_EWLINK_NZ\AEE-S-062.dwg		

1 BOARD OF INQUIRY





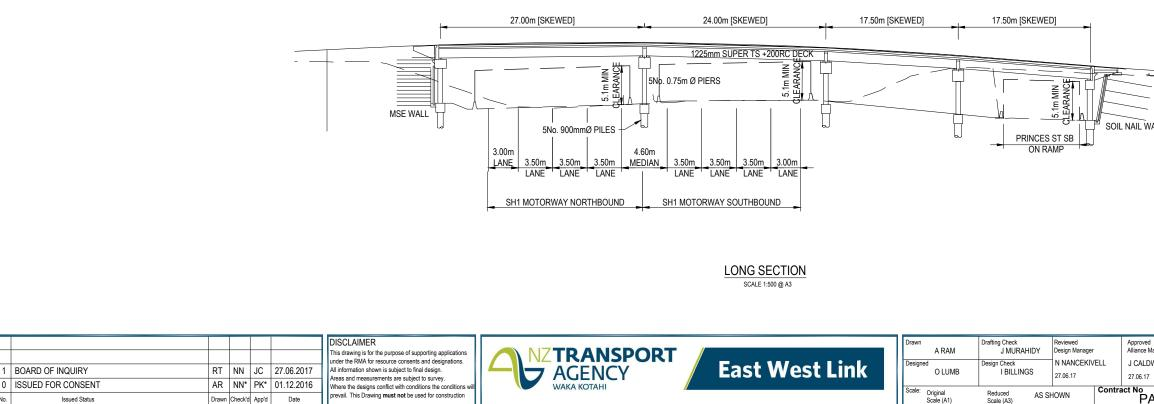


PLAN SCALE 1:500 @ A3

Scale: Original Scale (A1)

Reduced Scale (A3)

AS SHOWN



WAKA KOTAHI

Plot Date:	23 June 2017 - 9:23 AM	Plotted by: Tony Duong	Cad File No:	C:\Users\tdhd\Desktop\Batch_EWLINK_NZ\AEE-S-071.dwg

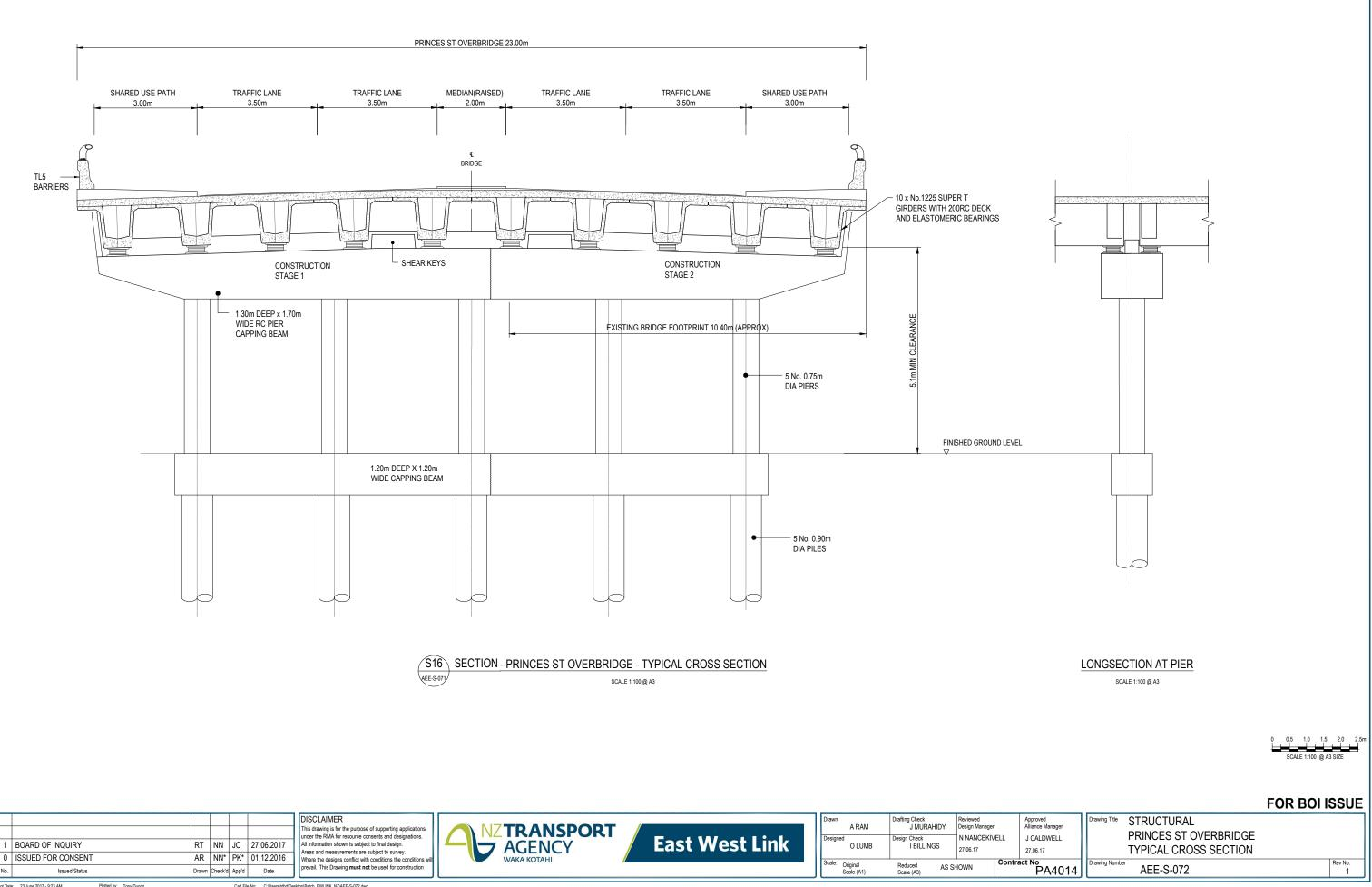
AR NN* PK* 01.12.2016

Drawn Check'd App'd Date

0 ISSUED FOR CONSENT

Issued Status

	9
SOIL NAIL WALL	
	0 2.5 5 7.5 10 12.5m
Approved Aliance Manager Drawing Title STRUCTURAL J CALDWELL PRINCES ST OVERBRIDGE 27.06.17 PLAN AND LONGSECTION	FOR BOI ISSUE
Contract No PA4014	Dago 107 of 282



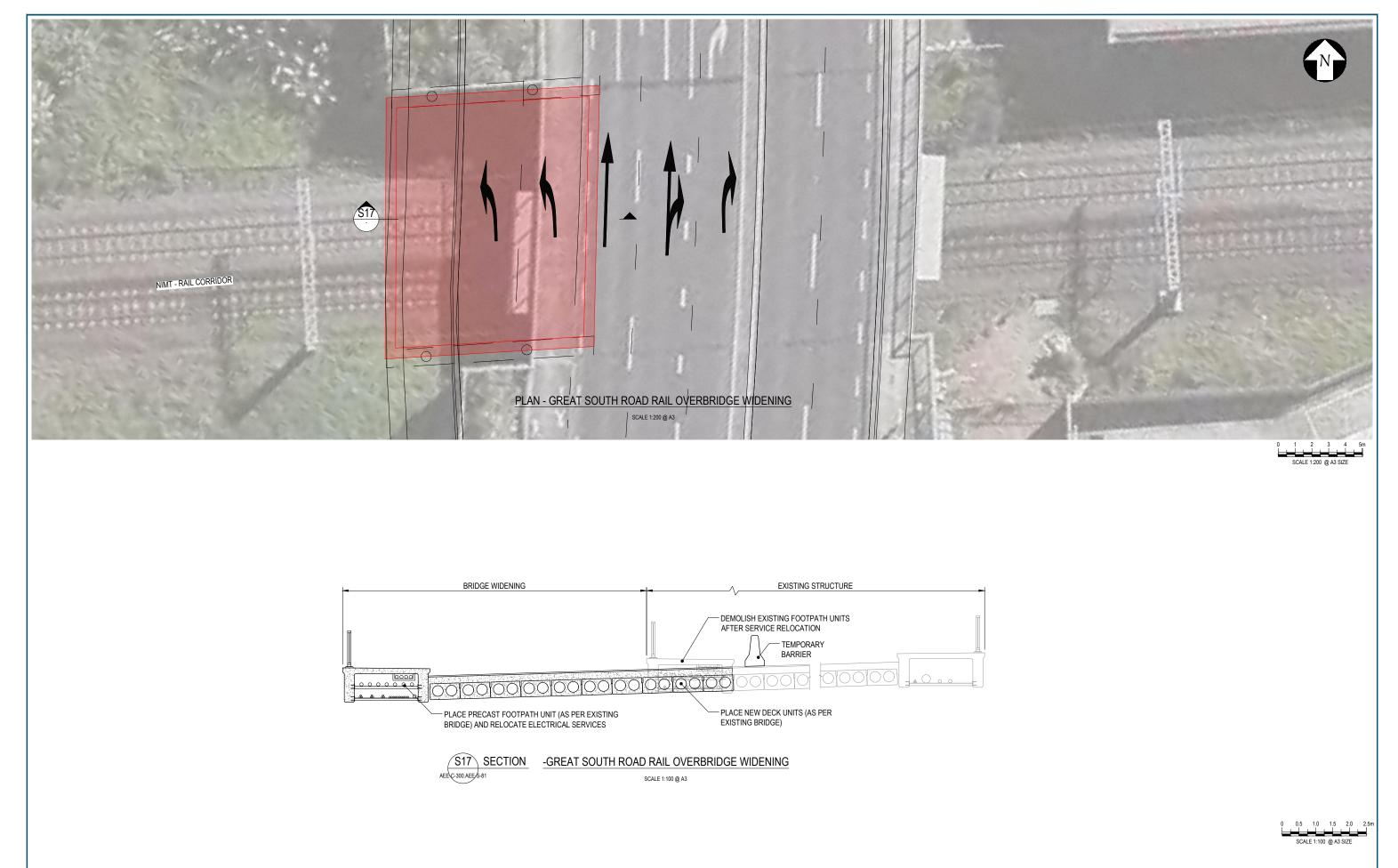


Image: space of supporting applications of the purpose of support of the purpose of the purpose of support of the purpose of support of the purpose of the purp	Drawn Designed Scale: O State: O	A RAM d O LUMB Original	J MURAHIDY Design Check I BILLINGS	Reviewed Design Manager N NANCEKIVELL 27.06.17 HOWN	Approved Alliance Manager J CALDWELL 27.06.17 act No PA4014
---	---	-------------------------------	--	---	--

FOR BOI ISSUE

lanager	
WELL	

awing Title STRUCTURAL GREAT SOUTH ROAD RAIL OVERBRIDGE WIDENING PLAN AND SECTION SECTION

ev No. 2

AEE-S-081

Page 199 of 282