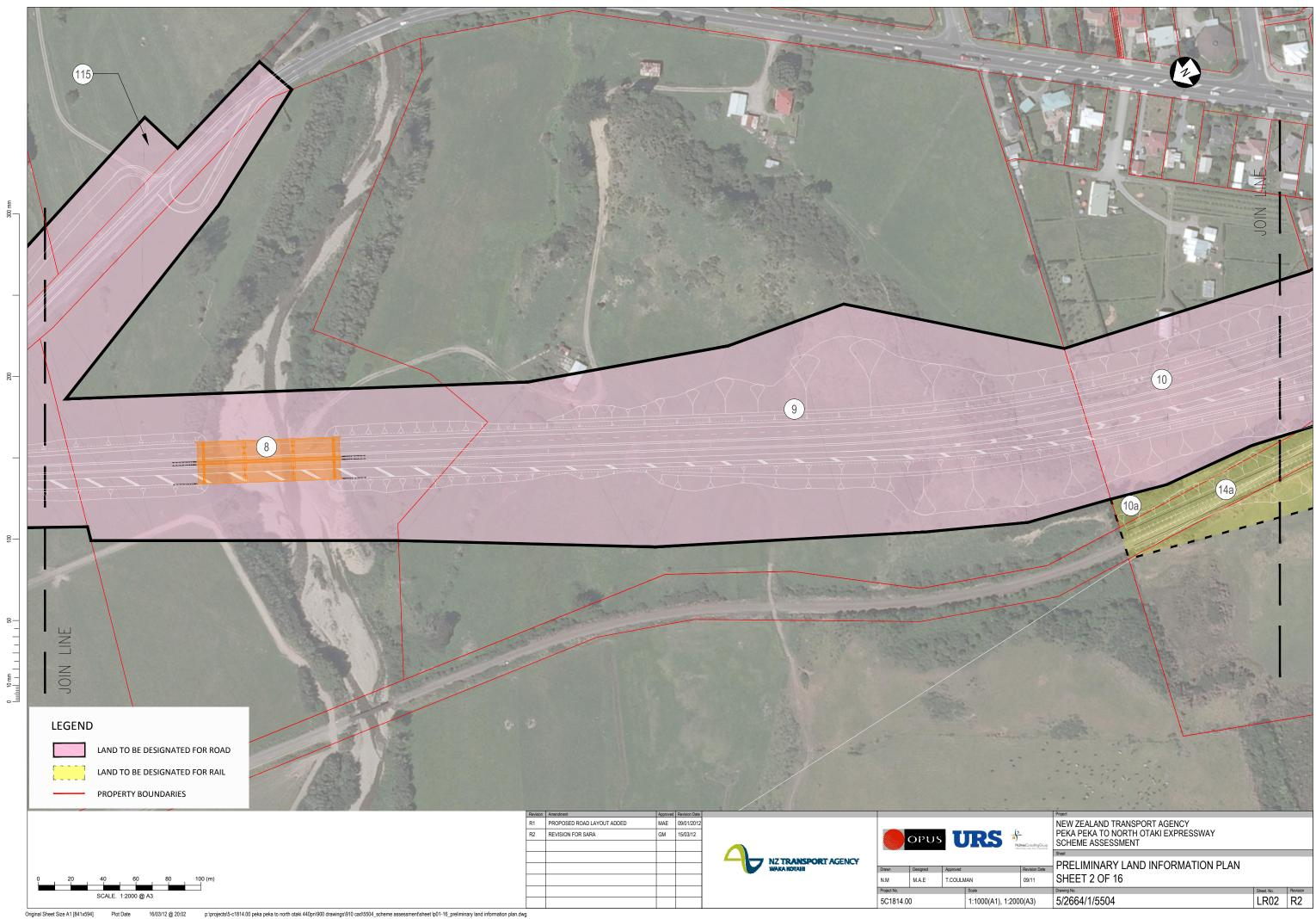
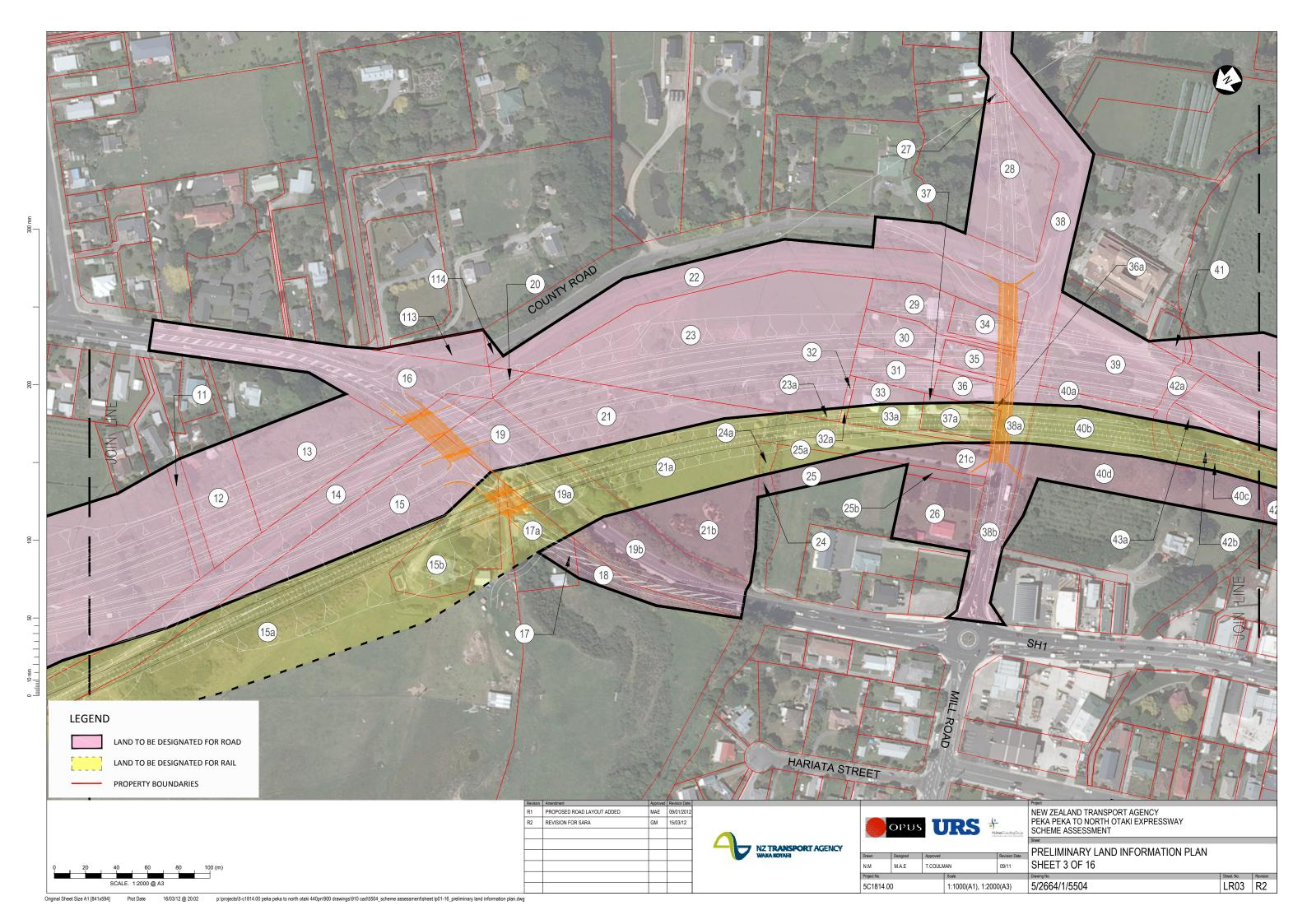
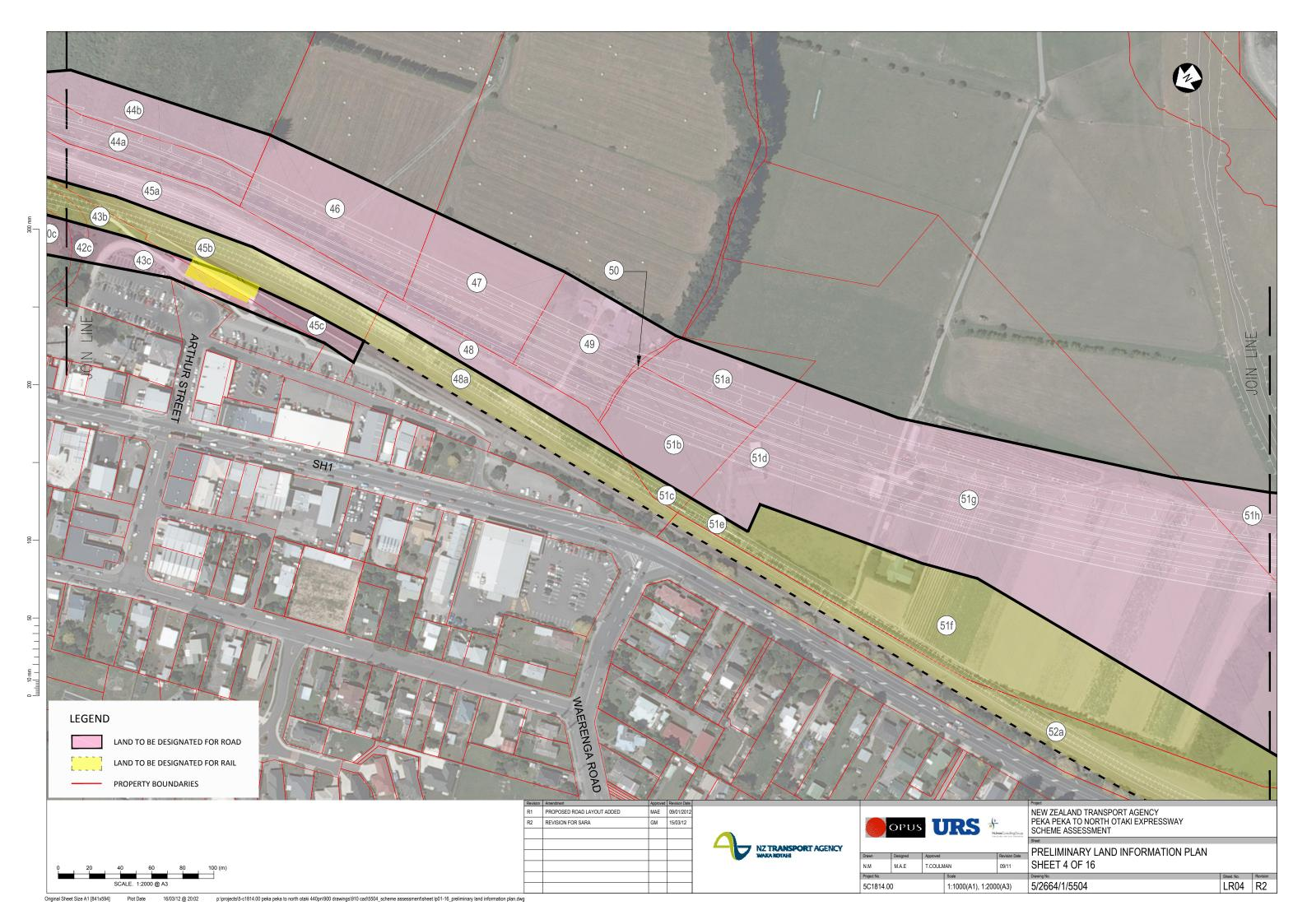
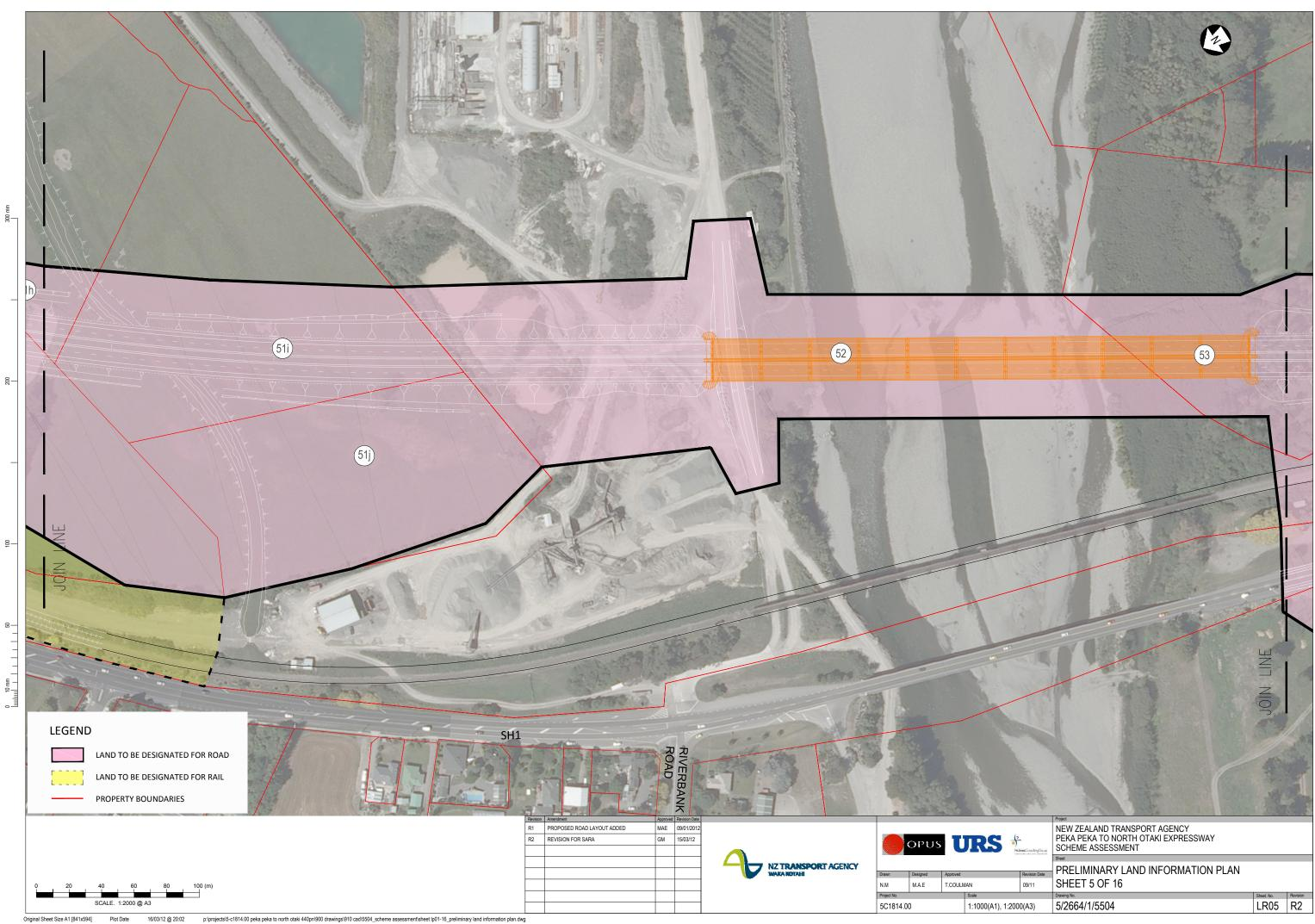


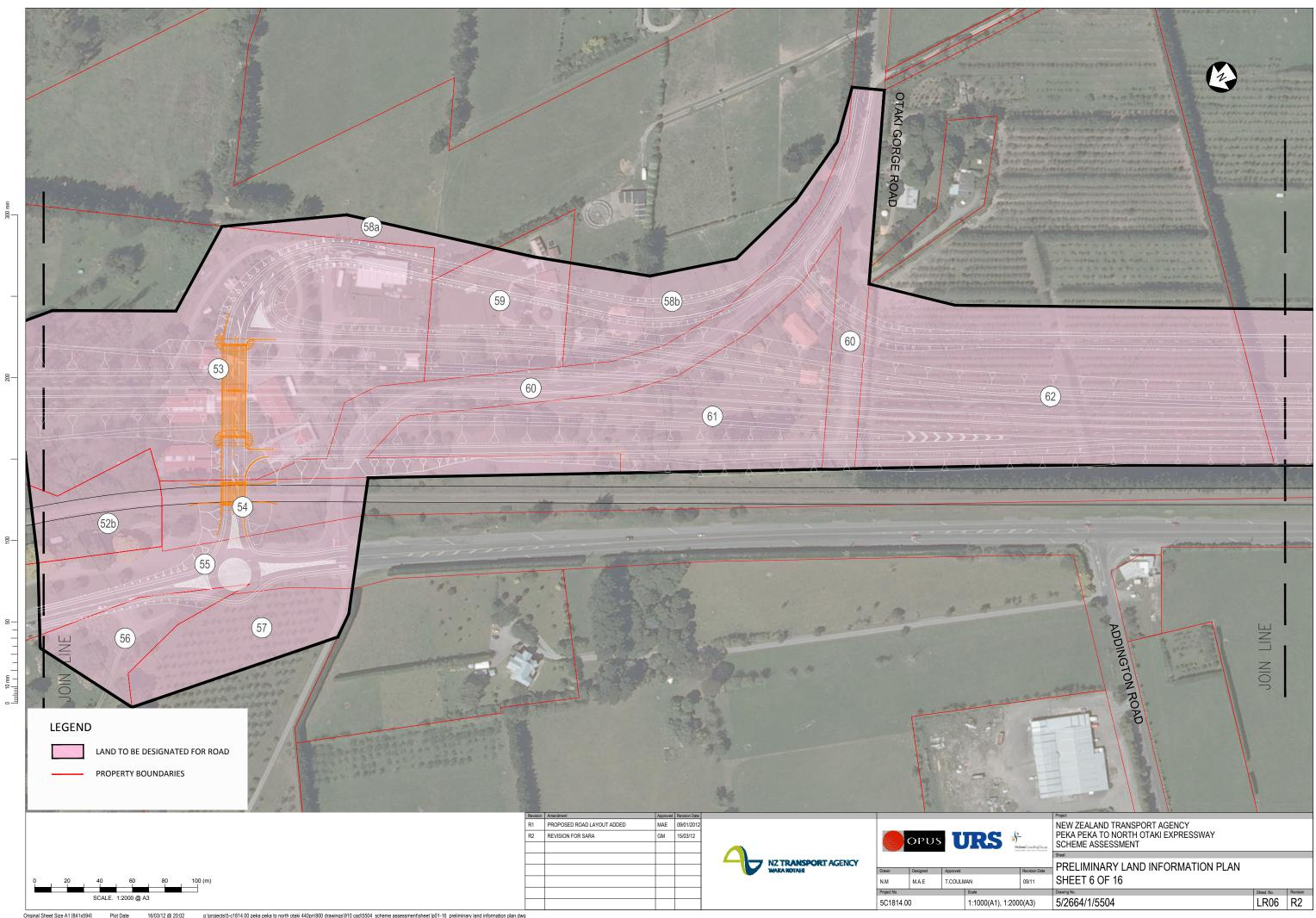
	5		
	6b		
	Image: mage: mage	JOIN LINE	
(2 HutmesCureUngGrup) Institutes and the parameter Revision Date	Project NEW ZEALAND TRANSPORT AGENCY PEKA PEKA TO NORTH OTAKI EXPRESSWAY SCHEME ASSESSMENT Sheet PRELIMINARY LAND INFORMATION PLAN SHEET 1 OF 16		
09/11 2000(A3)	Since 1 1 OF 16 Drawing No. 5/2664/1/5504	Sheet. No.	Revision R2



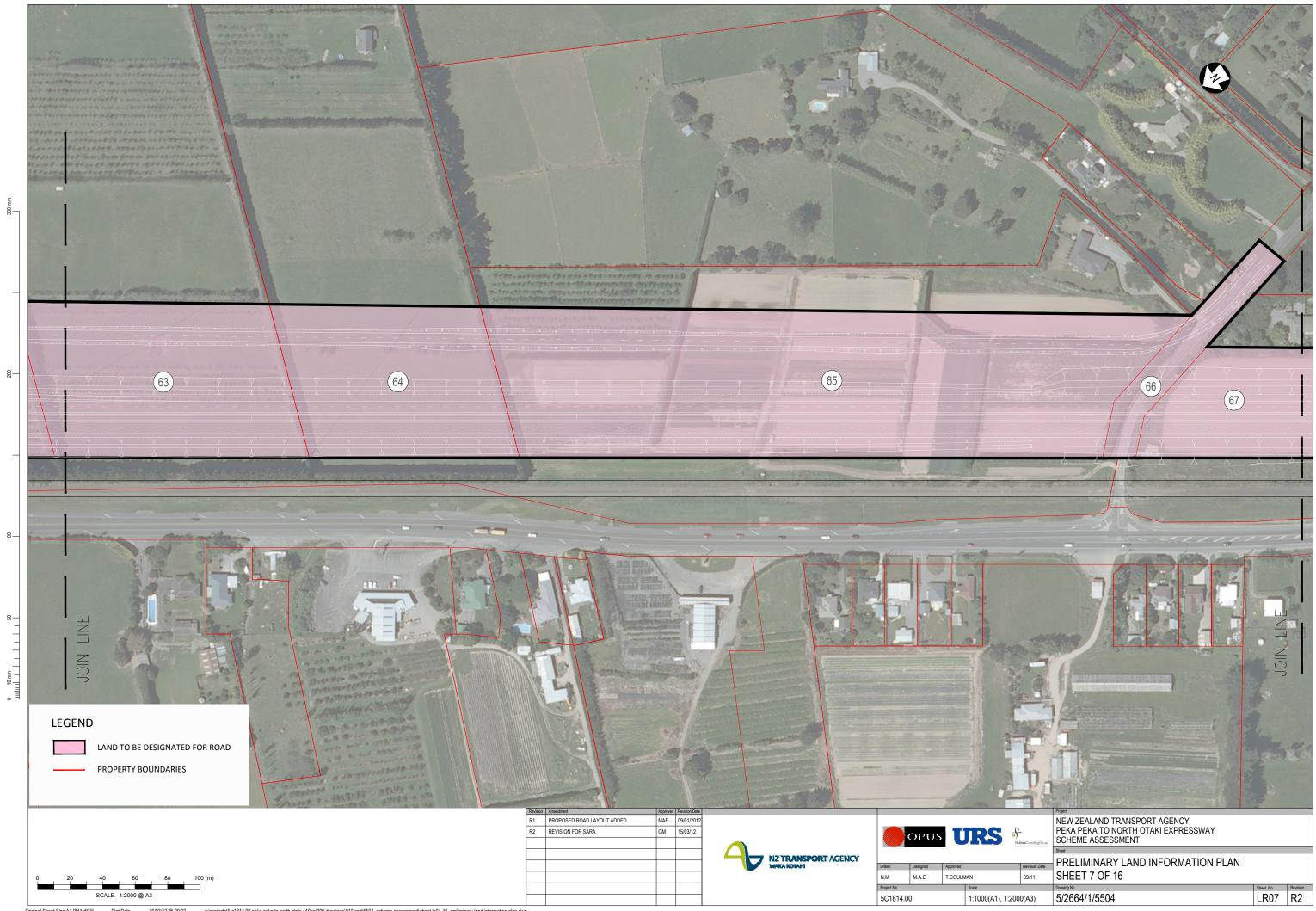




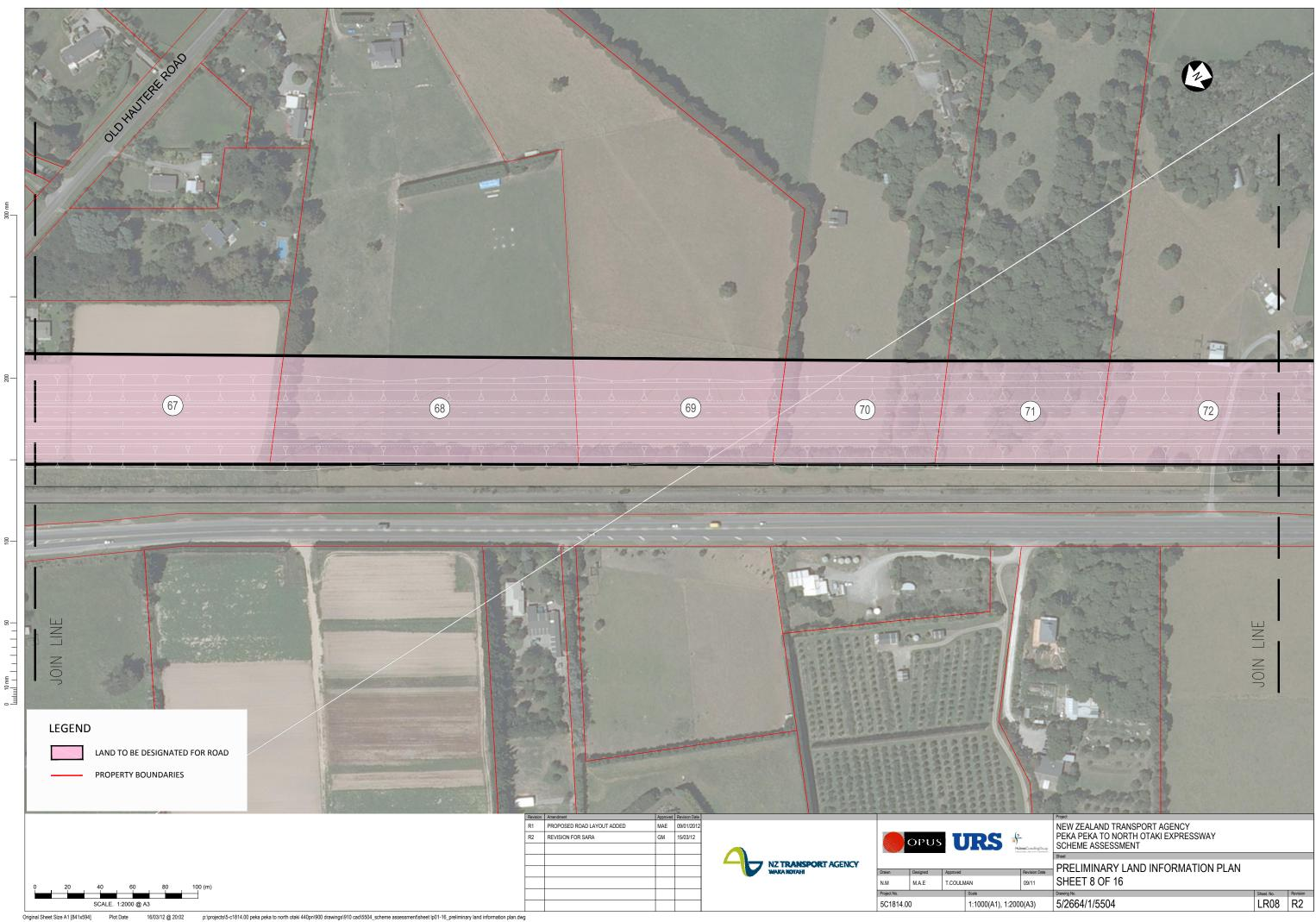




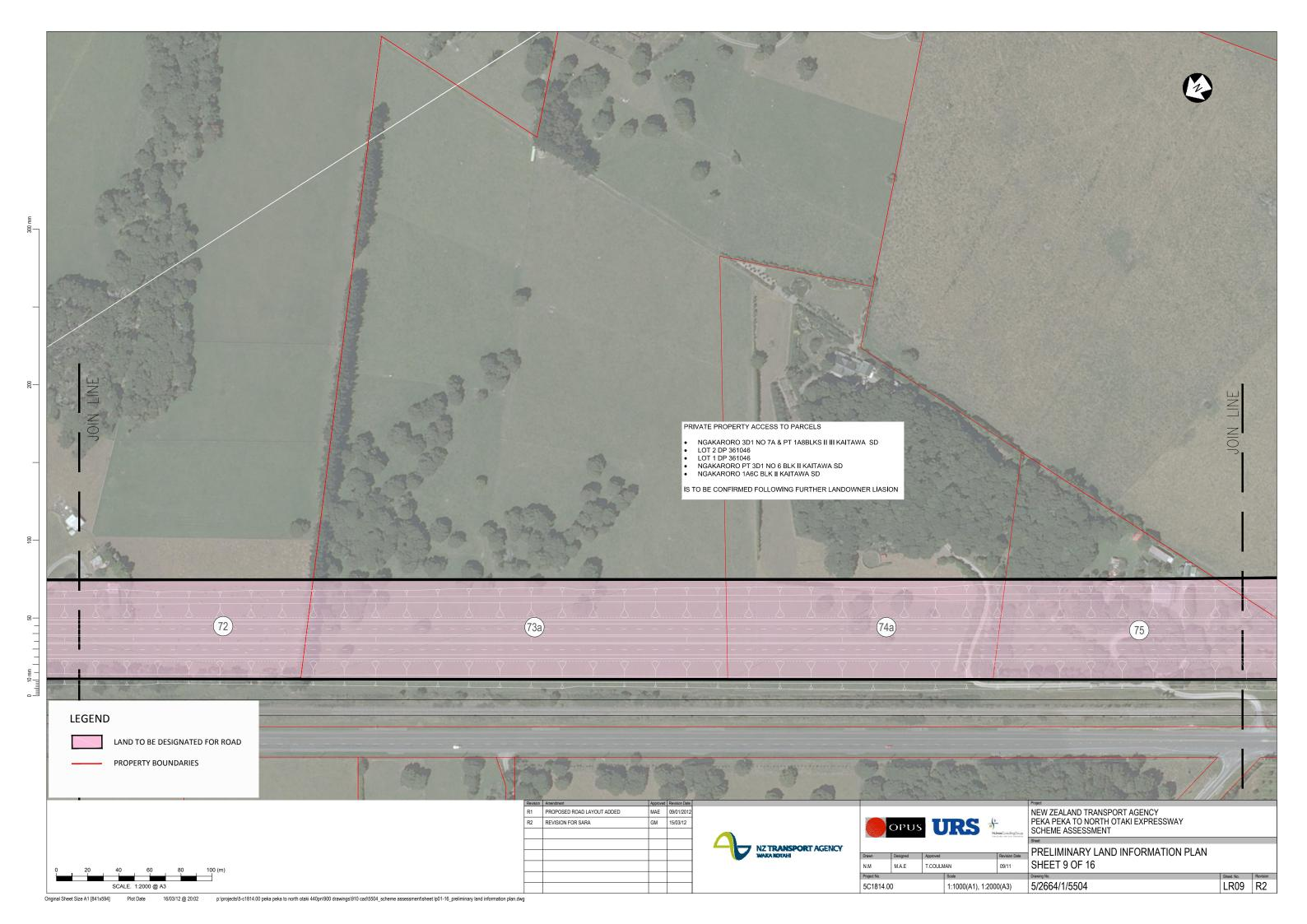
Original Sheet Size A1 [841x594] Plot Date 16/03/12 @ 20:02 p:\projects\5-c1814.00 peka peka to north otaki 440pn\900 drawings\910 cad\5504_scheme assessment\sheet lp01-16_preliminary land information plan.dwg

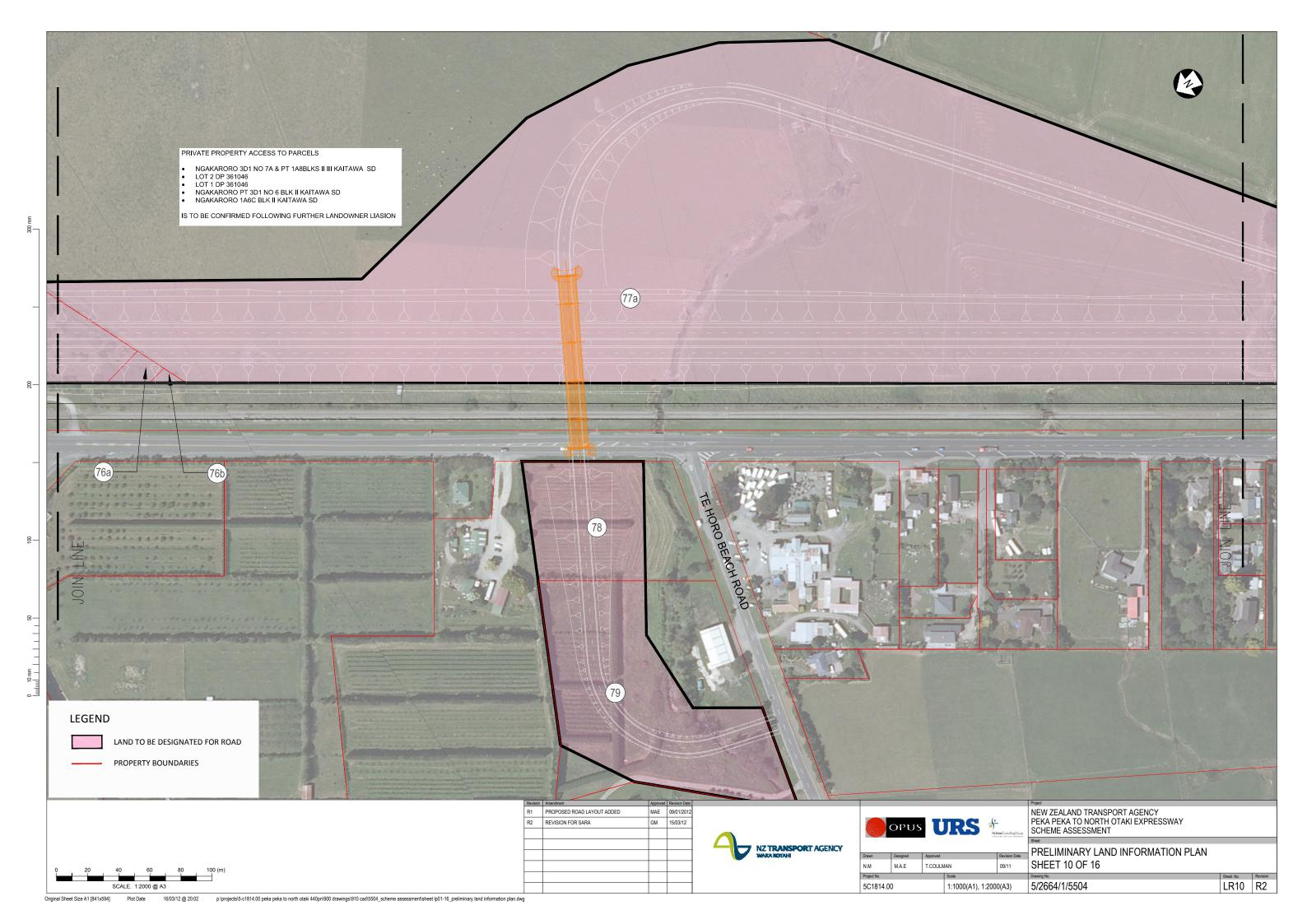


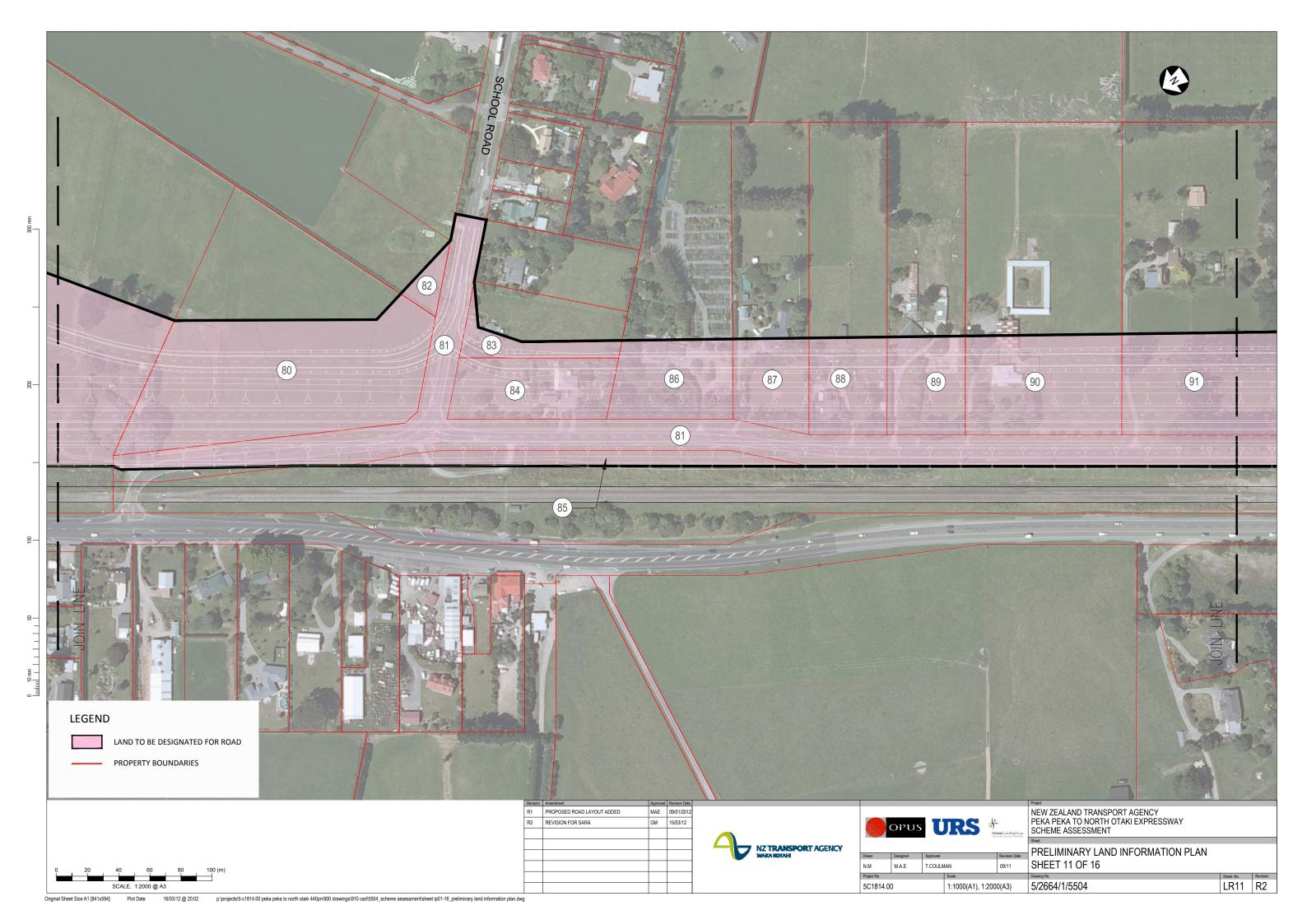
Original Sheet Size A1 [841x594] Plot Date 16/03/12 @ 20:02 p:\projects\5-c1814.00 peka peka to north otaki 440pn\900 drawings\910 cad\5504_scheme assessment\sheet lp01-16_preliminary land information plan.dwg

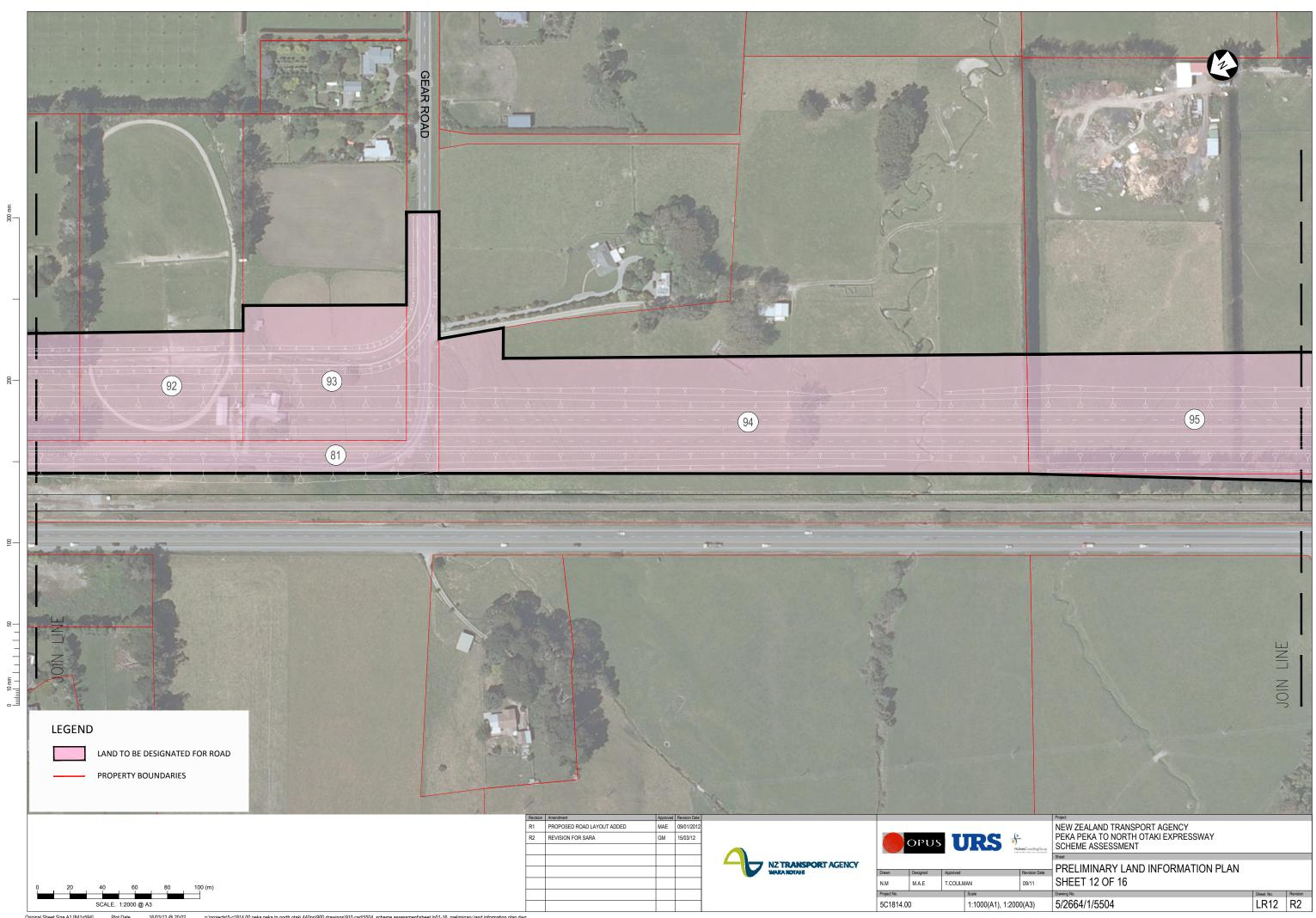


Plot Date 16/03/12 @ 20:02 Original Sheet Size A1 [841x594]

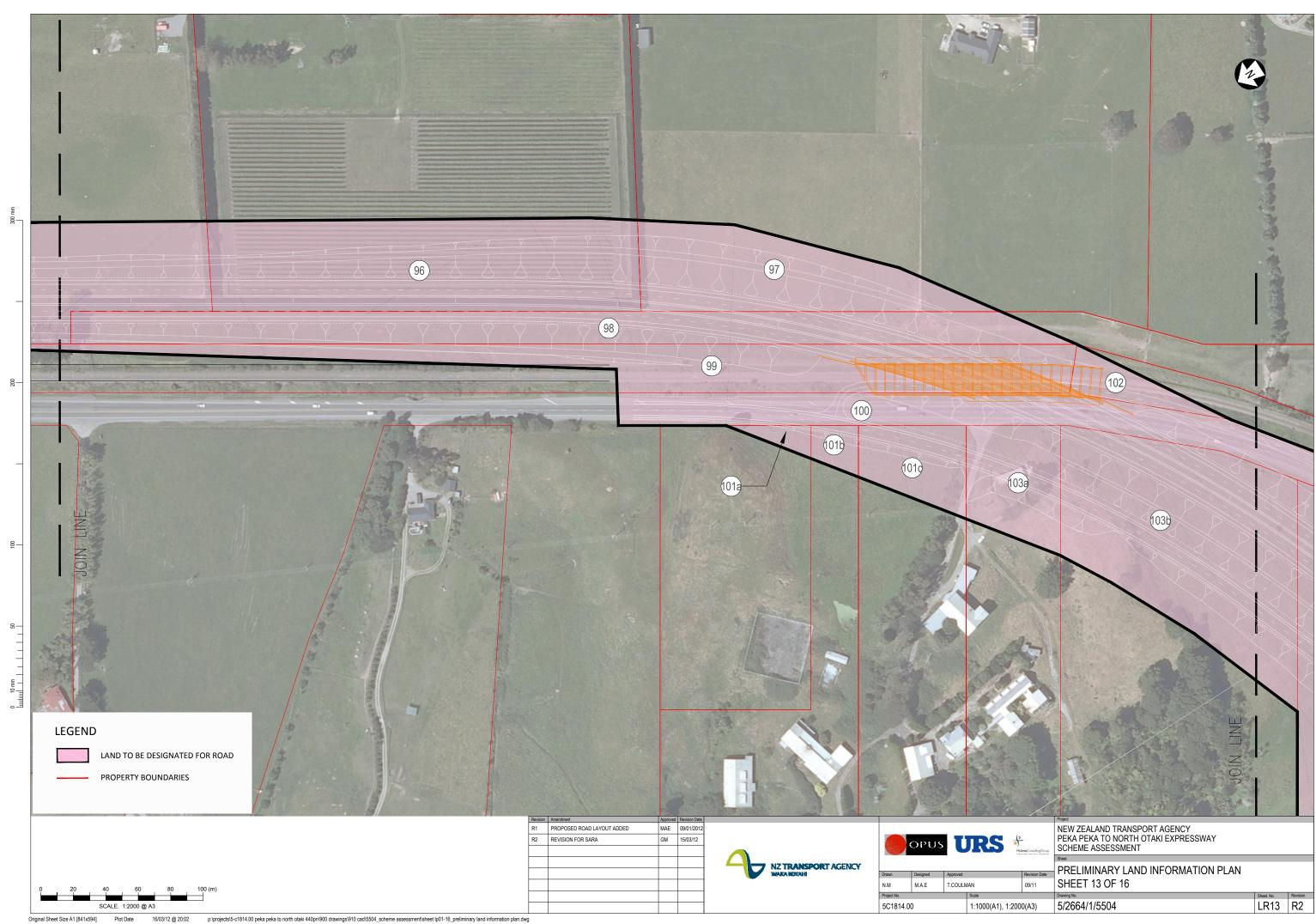


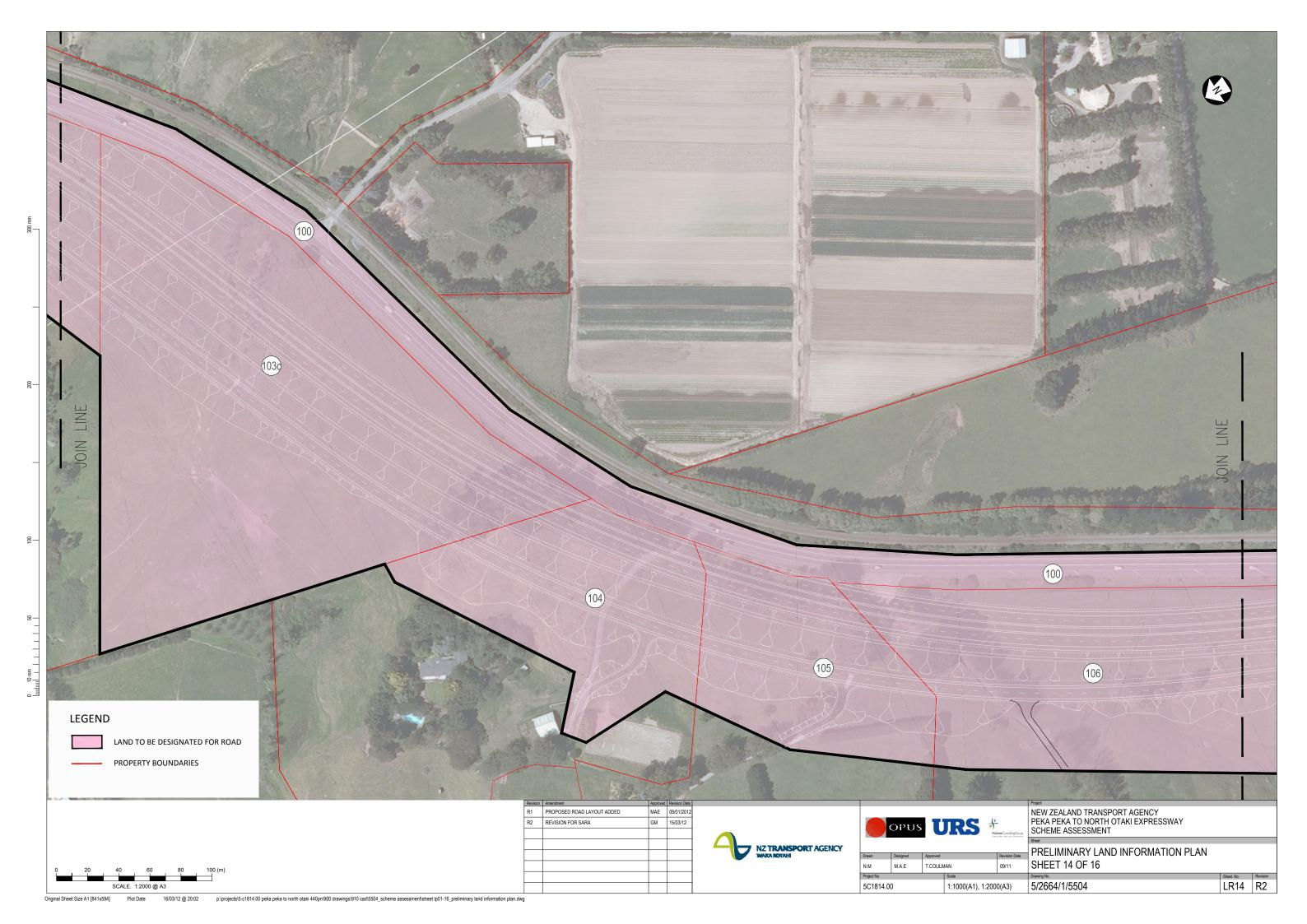


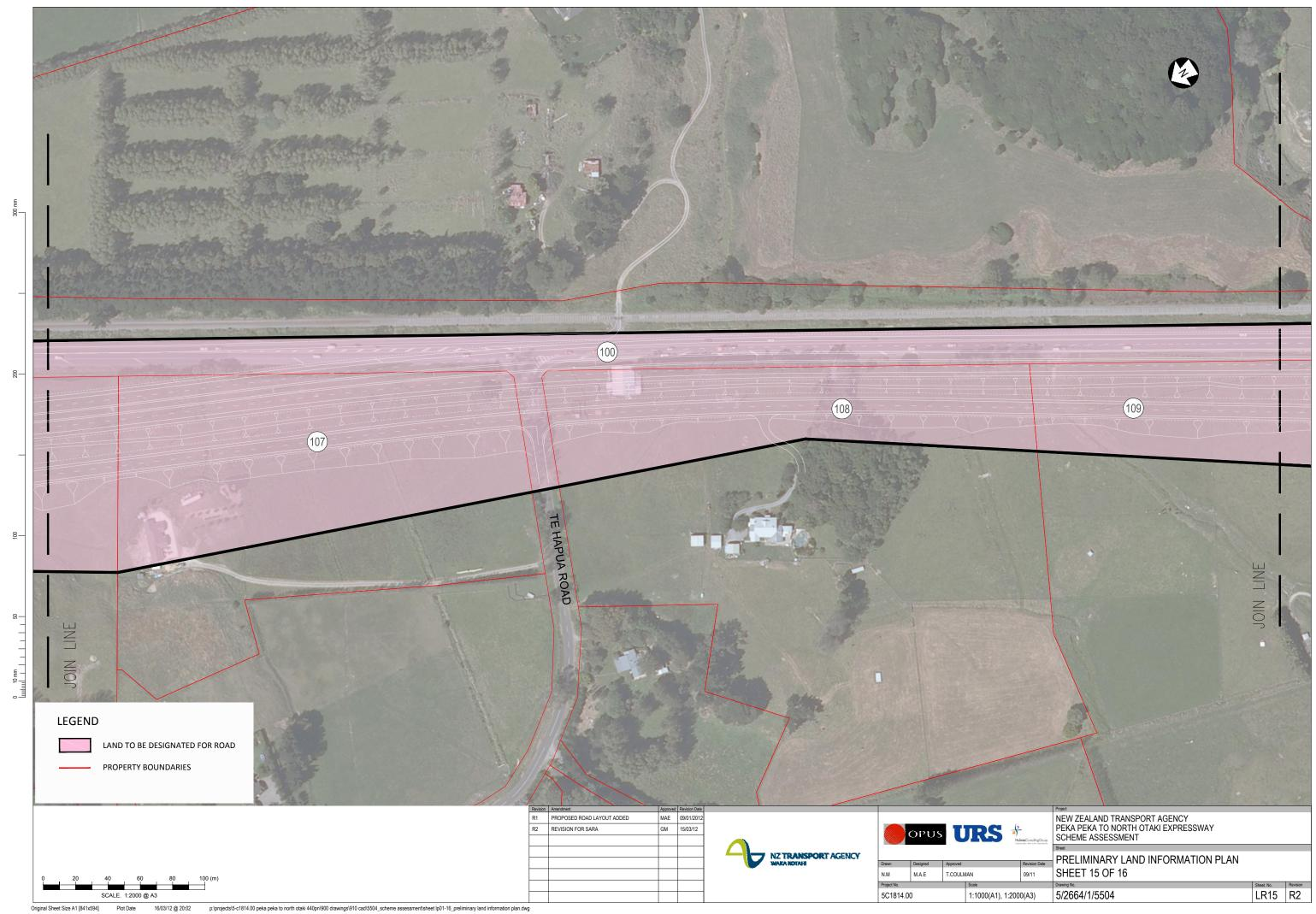




Plot Date 16/03/12 @ 20:02 p:\projects\5-c1814.00 peka peka to north otaki 440pn\900 drawings\910 cad\5504_scheme assessment\sheet lp01-16_preliminary land information plan.dwg Original Sheet Size A1 [841x594]







Original Sheet Size A1 [841x594]



Original Sheet Size A1 [841x594] Plot Date 16/03/12 @ 20:02

PROPERTY		01/01/22/11/2	AREA OF LAND (HA)		
REFERENCE NUMBER	LEGAL DESCRIPTION	OWNERSHIP	LAND TO BE DESIGNATED	TOTAL LAND	
1	Road (SH1/Taylors Road)	HMQ/KCDC	2.010	-	
2	LOT 1 DP 6025 SEC 1 SO 17751	Ratanui Farm Ltd	0.137	57.194	
3	PUKEHOU 5L1A BLK IX WAITOHU SD	Logan Douglas	0.390	39.209	
4	PT LOT 2 DP 59942	Guy T J & Cannon MC	0.036	7.055	
5	LOT 1 DP 59942	J S & W T Begg	0.461	2.206	
6a	ID 3850209 PT PUKEHOU 5L7A WN12C/1232	G MTaua, W T R Cooper, Ors	0.283		
6b	ID 3850209 PT PUKEHOU 5L7A WN12C/1232	G MTaua, WTR Cooper, Ors	1.106	9.864	
7	ID 3793279 WN282/252	Kilpatrick Murray Colin	0.162	0.809	
8	ID 3850218 Pt PUKEHOU 5L2A WN 27C/701	G MTaua, W T R Cooper, Ors	2.619	6.904	
9	Pt Lot 2 DP 7971	0	4.647	13.793	
10	LOT 3 DP 25184	O D & C I Mihaila	1.742		
10a	LOT 3 DP 25184	O D & C I Mihaila	0.105	3.426	
11	ID 3911742 WN42B/426	O D & C I Mihaila	0.076	0.076	
12	LOT 2 DP 49336 C/T 19D/719	R J Hollis	0.247	0.328	
13	ID 3823829 WN 164/49	J M Daysh	0.469	0.723	
14	NIMT	HMQ	0.505	-	
1 4 a	NIMT	HMQ	0.326	-	
15	PT LOT 1 DP 11972	A E Coulson & C A Wahrlich	0.470		
15a	PT LOT 1 DP 11972	A E Coulson & C A Wahrlich	1.251	6.585	
15b	LOT 1 DP 21471	A E Coulson & C A Wahrlich	0.317	0.317	
16	Road (SH1/County Road)	HMQ/KCDC	0.559		
17	ID 4007598 WNC2/462 PAREOMATANGAE B	W Simons & C Evans-Walsh	0.034		
17a	ID 4007598 WNC2/462 PAREOMATANGAE B	W Simons & C Evans-Walsh	0.101	0.202	
18	ID 4035579 PART PAREOMATANGAE BLK	Wakapua Farm Limited	0.094	2.702	
19	Road (SH1)	HMQ	0.181	-	
19a	Road (SH1)	HMQ	0.219	-	
19b	Road (SH1)	HMQ	0.342		
20	NIMT	HMQ	0.023	H-	
21	PAREOMATAN GAE A STATE HWAY - SUBJ TO ROW DP 62970	KCDC	0.462		
21a	PAREOMATAN GAE A STATE HWAY - SUBJ TO ROW DP 62970	KCDC	0.310		
21b	PAREOMATAN GAE A STATE HWAY - SUBJ TO ROW DP 62970	KCDC	0.637	1.522	
21c	PAREOMATAN GAE A STATE HWAY - SUBJ TO ROW DP 62970	KCDC	0.114		
22	NIMT	HMQ	0.691	12	
23	LOT 1 DP 83837 PT AWAHOHONU 3A1	S A Tidman	1.297		
23a	LOT 1 DP 83837 PT AWAHOHONU 3A1	S A Tidman	0.017	1.314	
24	Stream	HMQ	0.013		
24a	Stream	HMQ	0.020	-	
25	ID 3903709 Pt Moutere 8B2 WN50B/508	D A & C E Christie	0.094		
25a	ID 3903709 Pt Moutere 8B2 WN50B/508	D A & C E Christie	0.045	0.517	
25b	ID 3903709 Pt Moutere 8B2 WN50B/508	D A & C E Christie	0.030		
26	LOT 1 DP 83286	N Barone	0.022	0.022	

	LEGAL DESCRIPTION	OWNERSHIP	AREA OF I	AND (HA)
NUMBER			LAND TO BE DESIGNATED	TOTAL LAND
27	PT LOT 60 DP 1429 BLK IX WAITOHU SD CT28D/334	J M Kahui	0.014	0.091
28	PT LOT 60 DP 1429	J M Case	0.417	0.651
29	LOT 7 DP 23328 - INT IN ROW-	L Tyler	0.139	0.139
30	LOT 5 DP 23328	D R & R C Wolff	0.129	0.129
31	LOT 3 DP 23328	W A & G C Lauder	0.131	0.131
32	LOT 1 DP 83837 WN50D/967	HMQ	0.008	0.012
32a	LOT 1 DP 83837 WN50D/967	HMQ	0.004	0.012
33	LOT 2 DP 83837	Scott 2 B Properties Limited	0.061	0.450
33a	LOT 2 DP 83837	Scott 2 B Properties Limited	0.091	0.152
34	LOT 8 DP 23328	M O Raureti & G P C Johnson	0.090	0.090
35	LOT 6 DP 23328	H Shaw	0.074	0.074
36	LOT 4 DP 23328	S A Jacques & A S Prorok	0.067	0.074
36a	LOT 4 DP 23328	S A Jacques & A S Prorok	0.007	0.074
3 <mark>7</mark>	LOT 2 DP 75842	E Douglas	0.009	
37a	LOT 2 DP 75842	E Douglas	0.097	0.106
38	Road (Rahui Road/ County Road)	KCDC	0.804	-
38a	Road (Rahui Road)	KCDC	0.052	<u>U</u> .
38b	Road (Rahui Road)	KCDC	0.245	-
39	NIMT	HMQ	0.398	0.398
40a	LOT 1 DP 28990	H Te Ao	0.063	
40b	LOT 1 DP 28990	H Te Ao	0.208	
40c	LOT 1 DP 28990	H Te Ao	0.018	1.515
40d	LOT 1 DP 28990	H Te Ao	0.427	
41	ID 4061623 WN 63/226	Rahui Enterprise Limited	0.048	0.048
42a	Stream	HMQ	0.054	-
42b	Stream	HMQ	0.101	-
42c	Stream	HMQ	0.024	-
43a	LOT 1 DP 88386 -SUBJ TO ROW	HMQ/ KCDC	0.031	
43b	LOT 1 DP 88386 -SUBJ TO ROW	HMQ/ KCDC	0.114	0.725
43c	LOT 1 DP 88386 -SUBJ TO ROW	HMQ/ KCDC	0.188	
44a	Lot 3 DP 4014	Ling Soo Young	0.348	0.351
44b	Lot 2 DP 4014	Ling Soo Young	0.378	2.572
45a	ID 3948568 WN55D/456	NIMT/HMQ	0.590	
45b	ID 3948568 WN55D/456	NIMT / HMQ	0.393	1.149
45c	ID 3948568 WN55D/456	NIMT / HMQ	0.127	
46	LOT 2 DP 48663 BLK IX WAITOHU SD	Otaki Pharmacy Limited	0.653	4.571
47	LOT 1 DP 48663	Otaki Pharmacy Limited	0.555	4.997
48	NIMT	HMQ	0.266	-
48a	NIMT	HMQ	0.426	<u>12</u> .
49	PART TOTARANUI 1 SECTIONS 11D1A 11D1B 11D2 11E	G A & S R Watson	0.465	0.465
50	Access/Road	KCDC	0.016	-
1		 Project		

Amendment	Approved	Revision Date							Project		
PARCEL BOUNDARY UPDATED	MAE	09/01/12							NEW ZEALAND TRANSPORT AGENCY		
REVISION FOR SARA	GM	15/03/12			ODHS		DC 🗄				
					5105				SCHEME ASSESSMENT		
									Sheet		
									PRELIMINARY LAND INFORMATION S	SCHEL	
			WARANDIAHI	Drawn	Designed	Approved		Revision Date			
				N.M	M.A.E	T.COUL	MAN	09/2011	SHEET 1 OF 2		
				Project No.			Scale		Drawing No.	Sheet. No.	Revision
				5C1814.	00				5/2664/1/5504	LR17	R2
P	ARCEL BOUNDARY UPDATED	ARCEL BOUNDARY UPDATED MAE	ARCEL BOUNDARY UPDATED MAE 09/01/12	ARCEL BOUNDARY UPDATED MAE 09/01/12	ARCEL BOUNDARY UPDATED MAE 09/01/12 EVISION FOR SARA GM 15/03/12 U U U UPDATED MAE 09/01/12 EVISION FOR SARA GM 15/03/12 NZ TRANSPORT AGENCY MAKA NOTANI Drawn N.M Project No.	ARCEL BOUNDARY UPDATED MAE 09/01/12 EVISION FOR SARA GM 15/03/12 A A A A A A A A A A A A A A A A A A A	ARCEL BOUNDARY UPDATED MAE 09/01/12 EVISION FOR SARA GM 15/03/12 A APPOVED NZ TRANSPORT AGENCY	ARCEL BOUNDARY UPDATED MAE 09/01/1/2 EVISION FOR SARA GM 15/03/12 ARCEL BOUNDARY UPDATED MAE 09/01/1/2 ARCEL BOUNDARY	ARCEL BOUNDARY UPDATED MAE 09/01/12 EVISION FOR SARA GM 15/03/12 EVISION FOR SARA GM 15/03/12 Image: Comparison of the strength of the strengt of the strength of the strength of the strength of the	ARCEL BOUNDARY UPDATED MAE 09/01/12 EVISION FOR SARA GM 15/03/12 A ADDRESS ARA GM 15/03/12 A ADD	ARCEL BOUNDARY UPDATED MAE 0901/12 EVISION FOR SARA GM 15/03/12 A A A A A A A A A A A A A A A A A A A

8

.

PROPERTY		OWNERSHIP	AREA OF LAND (HA)		
NUMBER	LEGAL DESCRIPTION	OWNERSHIP	LAND TO BE DESIGNATED	TOTAL LAND	
51a	ID 3898574 WN 19B/857 Pt Totaranui 1 11D1B	J L Andrews Limited	0.270	0.336	
51b	ID 4014130 WN 19B/857 Pt Totaranui 1 11C	J L Andrews Limited	0.456	0.407	
51c	ID 4014130 WN 19B/857 Pt Totaranui 1 11C	J L Andrews Limited	0.041	0.497	
51d	ID 3830382 WN19B/857 Pt Kaingaraki 6	J L Andrews Limited	0.261	0.222	
51e	ID 3830382 WN19B/857 Pt Kaingaraki 6	J L Andrews Limited	0.054	0.332	
51f	ID 3896811 WN19B/857 Pt Kaingaraki 3	J L Andrews Limited	1.654	7 5 40	
51g	ID 3896811 WN19B/857 Pt Kaingaraki 3	J L Andrews Limited	4.224	7.549	
51h	ID 3959193 WN 19B/857 Pt Kaingaraki 4 & 5	J L Andrews Limited	0.270	9.564	
51i	ID 3993505 WN 19B/857 Pt Kaingaraki 10	J L Andrews Limited	1.756	2.941	
51 j	ID 3759455 WN19B/857 Pt Kaingaraki 2	J L Andrews Limited	2.014	2.014	
52	ID 52194 PT LOT 1 DP 3527 PT LOT 1 DP 16503	Land information NZ	3.996		
52a	ID 52194 PT LOT 1 DP 3527 PT LOT 1 DP 16503	Land information NZ	1.329	51.022	
52b	ID 52194 PT LOT 1 DP 3527 PT LOT 1 DP 16503	Land information NZ	0.385		
53	LOT 3 DP 56978 BLK IX WAITOHU SD	HJ&MTLange	3.463	5.117	
54	NIMT	HMQ	0.414	-	
55	Road (SH1)	HMQ	0.678	H	
56	PART SEC 1 SO 36824 - BAL AT 14861/410 & PT 15110/353/1	GWRC	0.336	132.406	
57	LOT 2 DP 50635 BLK IX WAITOHU SD	G W Lauchlan	0.522	16.228	
58a	LOT 2 DP 75822 CT 43A/410	P A & T J Guthrie	0.172		
58b	LOT 2 DP 75822 CT 43A/410	P A & T J Guthrie	0.634	5.871	
59	LOT 1 DP 75822 BLK IX SD WAIHOHU SD	I M & P C Chadburn, B K Cunningham	0.591	0.669	
60	Road (Otaki Gorge Road)	KCDC	1.511	-	
61	LOT 2 DP 56978 BLK IX WAITOHU SD	E E & V Matthews	1.498	1.498	
62	LOT 1 DP 56271 BLK IX WAITOHU SD	Kilbirnie Animal Health Ltd	2.399	5.531	
63	LOT 2 DP 56271 BLK IX WAITOHU SD SUBJ TO EASEMENT	Middlemarch Orchard Ltd	1.493	5.598	
64	PT LOT 3 DP 56271 - SUBJ TO & INT IN ROW & WATER EASEMENTS	P Lorax & G W Elliott	1.213	5.058	
65	LOT 1 DP 27257 BLK IX WAITOHU SD BLK I I I KAITAWA SD	F R & P V Bertelsen Ltd	3.540	4.856	
66	Road (Old Hautere Road)	KCDC	0.323		
67	LOT 1 DP 59543 BLK III KAITAWA SD	G & E B Joe	1.581	2.238	
68	LOT 1 DP 81093	S C Lonsdale, L M Lonsdale	1.209	4.148	
69	LOT 2 DP 81093	W & M Stevens Family Trust	0.806	4.189	
70	LOT 1 DP 60575 BLKIII KAITAWA SD	A G Moss	0.634	5.234	
71	NGAKARORO 3D1 NO 5B2 BLK III KAITAWA SD	C R & R E Gibson	0.631	3.109	
72	NGAKARORO 3D1 NO 7A & PT 1A8 BLKS II III KAITAWA SD	W & M Stevens Family Trust	1.621	37.301	
73a	LOT 2 DP 361046	Killeymoon Farm Limited	1.730	12.460	
74a	LOT 1 DP 361046	J P Allan & R P White	1.126	4.052	
75	NGAKARORO PT 3D1 NO 6 BLK II KAITAWA SD	J & H Wineera	1.171	1.724	
76a	Road	HMQ	0.041	0.041	
76b	ID 4002273 Pt Ngakaroro 3A	HMQ	0.041	0.041	
700 77a	NGAKARORO 1A6C BLOCK II KAITAWA SD	Walker K Family Trust	11.509	27.539	
78	PT LOT 1 DP 54936 PT LOT 1 DP 66247	Windsor Park Limited	0.565	5.292	

PROPERTY		01/01/25/112	AREA OF L	AND (HA)
REFERENCE NUMBER	LEGAL DESCRIPTION	OWNERSHIP	LAND TO BE DESIGNATED	TOTAL LAND
79	LOT 2 DP 60763	D J & S A Summers	1.290	1.800
80	ID 3869075 WN319/116 Pt Ngakaroro 1A6B	Maori Trustee	1.384	2.090
81	Road (School Road/Gear Road)	KCDC	2.444	-
82	LOT 2 DP 73144	G H Joe	0.062	5.608
83	Lot 2 DP 2576	D F Styles	0.143	0.405
84	LOT 1 DP 2576 BLK II KAITAWA SD	M G & J E Power	0.405	0.405
85	NIMT	HMQ	0.244	-
86	LOT 1 DP 9377 BLK II KAITAWA SD	Dancing Barefoot Limited	0.390	1.182
87	LOT 2 DP 9377 BLK II KAITAWA SD CT 409/72	LK&TJHoare	0.278	0.969
88	PART LOT 16 DP 2576 BLK II KAITA WA SD CT 742/2	P G D & J A Hobbs	0.314	1.012
89	PART LOT 16 DP 2576 BLK II KAITAWA SD	K G & G N Hobbs	0.319	1.012
90	LOT 17 DP 2576 BLK II KAITAWA SD	J K & V McCall	0.647	2.023
91	LOT 18 DP 2576 BLK II KAITAWA SD	B Jarvis	0.661	2.023
92	LOT 19 DP 2576	HMQ	0.674	2.023
93	PT LOT 20 DP 2576	J A & A W Shearman	0.838	1.719
94	LOT 3 DP 62843 BLK II KAITAWA SD	L J Schmidt	2.671	6.441
95	LOT 4 DP 52786 BLK II KAITAWA SD	M E & J Coolen	1.772	6.559
96	LOT 2 DP 83731 BLK II KAITAWA SD	Avatar Estate Ltd	1.499	5.639
97	LOT 3 DP 83024 - SUBJ TO & INT IN R/W & EASEMENTS DP 305572	A J & M J Lynch	0.815	6.235
98	PT LOT 1 DP 53392 - BAL AT 14881/43300	DJ Sando & G Williams	1.199	6.369
99	NIMT	HMQ	1.242	17
100	Road (SH1/Te Hapua Rd/Te Kowhai Road))	HMQ/KCDC	6.174	-
101a	ID 3939752 NGAKARORO 2F1A	VV&CFGreenwich	0.053	1.628
101b	ID 4036637 NGA KARORO 2F3A	VV&CFGreenwich	0.076	4.821
101c	ID 3800493 NGAKARORO 2F4	VV&CFGreenwich	0.296	3.506
102	NIMT	HMQ	0.150	-
103a	ID 3854790 NGAKARORO 2F5	VV&CFGreenwich	0.400	1.404
103b	ID 4051421 NGAKARORO 2F6	VV&CFGreenwich	1.632	6.711
103c	ID 3999129 NGAKARORO 2F8	VV&CFGreenwich	5.559	5.559
104	LOT 1 DP 315352	Kotuku Consulting Co Ltd	1.734	5.098
105	LOT 4 DP 331270 LOT 10 DP 66614	Mortimer Family Trust	1.442	3.664
106	LOT 3 DP 69084	BP&DAFaith	3.071	7.151
107	LOT 2 DP 347782	MD&MCSEnnis	2.472	3.854
108	LOT 7 DP 59415 BLKS II VI KAITAWA SD	Millhaven Limited	1.623	6.635
109	LOT 8 DP 59415 BLKS II VI KAITAWA SD	l Graham	2.043	21.656
110	LOT 3 DP 304598	R D H Culleton & T King	0.714	1.819
111	LOT 1 DP 304598	M P Trotter & N C Goldie	0.058	4.772
112	Pt Lot 2 DP 2392	M P Trotter & N C Goldie	4.113	53.648
113	ID 7295961 Maori Land Plan 437080	R Higgott	0.087	0.087
114	Road (SH1/County Road)	HMQ/KCDC	0.012	H
115	LOT 3 DP 62503	Eric Allen Gorrie	0.264	8.654

	Revision	Amendment	Approved	Revision Date						
	R1	PARCEL BOUNDARY UPDATED	MAE	09/01/12						
	R2	REVISION FOR SARA	GM	15/03/12				ODHS		IRS
								0103		
Ī						NZ TRANSPORT AGENCY				
						WARANDTAHL	Drawn	Designed	Approved	
Ī					_		N.M	M.A.E	T.COUI	LMAN
ſ							Project No.	1		Scale
t							5C1814	.00		
_										

		Project		
HumesCanadingGroup		NEW ZEALAND TRANSPORT AGENCY PEKA PEKA TO NORTH OTAKI EXPRESSWAY SCHEME ASSESSMENT		
		Sheet		
		PRELIMINARY LAND INFORMATION	SCHEE	
	Revision Date			
	09/2011	SHEET 2 OF 2		
		Drawing No.	Sheet, No.	Revision
		5/2664/1/5504	LR18	R2