NOTES:

Smithfield Road New Alignment
 Site Access of existing entranceway

DETAILS:

- The TM for this site will be established to Level 1 CoPTTM requirements
 Final pavement works to tie into Ngarara Road will be carried out under discrete daytime TM

Α	TRAFFIC STAGING FOR TOC PHASE	BB				16-05-13
0	TRAFFIC STAGING FOR CONSENTING	NRN				15-03-12
No.	Revision	By	Chk	Chk.V	Appd	Date





SH1 MACKAYS TO PEKA PEKA EXPRESSWAY RP 1012/0.00 TO 1023/5.00

SMITHFIELD ROAD TIE-IN

CV-CM-326

FOR TOC NOT FOR CONSTRUCTION

NOTES:

Expressway constructed either side of Peka Peka Road

New road connections north of Peka Peka Road completed

North Roundabout and OFF-Ramp completed south of Peka Peka Road

Tie-in to Peka Peka Road on the approach to the roundabout completed under discrete TM moving the traffic away from work activities, following the establishment of the temporary access to SHI from the southern round-a-bout, refer drawing M2PP-AEE-DWG-CV-CM-325

The three areas which cross the existing Peka Peka Road to be constructed with traffic diverted onto the OFF-Ramp "C" and

constructed with traffic diverted onto the OFF-Ramp "C" and using the temporary intersection from the southern round-a-bout to access SH1

DETAILS:

All site access off Peka Peka Road at the nominated locations with internal access roads to each construction zone area from these access points

- All signage to Level Two CoPTTM requirements

FOR TOC NOT FOR CONSTRUCTION

Α	TRAFFIC STAGING FOR TOC PHASE	BB				16-05-13
0	TRAFFIC STAGING FOR CONSENTING	NRN				15-03-12
No.	Revision	By	Chk	Chk.V	Appd	Date

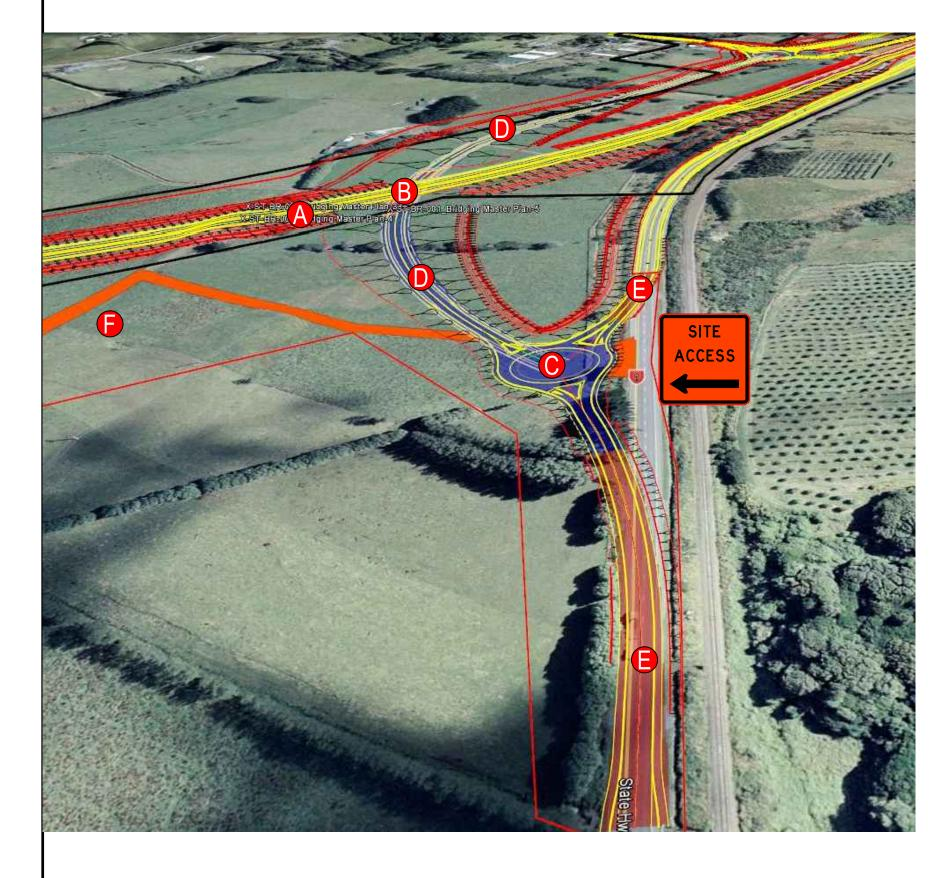
ı	Original	Design			Approved For Construction*		
ı	Scale (A1)	Drawn	BB	16-05-13	Construction		
ı	Reduced	Dsg Verifier					
ı	Scale (A3)	Dwg Check			Date		
ı		* Refer to Revision 1 for Original Signature					

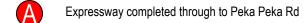


SH1 MACKAYS TO PEKA PEKA **EXPRESSWAY** RP 1012/0.00 TO 1023/5.00

PEKA PEKA RD INTERCHANGE STAGE 1

CV-CM-327





New bridge constructed over expressway, Access from Peka Peka Rd

South Roundabout and approach ramps completed outside of State Highway 1 lanes and shoulders with access off the State Highway

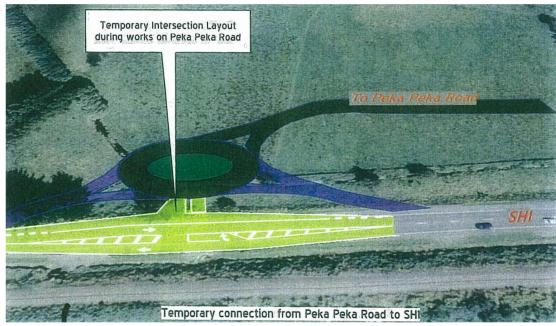
Construction of road between roundabouts either side of the new overbridge completed with access from Peka Peka Road and the State Highway

Final Tie-in to State Highway 1 after expressway is opened staged to ensure access is maintained for traffic on the old road.

State Highway 1 access point to be used to construction of the Paetana Bridge

Details:

- All site access of Peka Peka Road at teh nominated locations or from State Highway 1 as shown.
- TL-3 barriers to be used on the State Highway to separate the work area from live lanes.
- All traffic management on State Highway 1 to be undertaken to COPTTM Level 2 standards.
- All traffic management on Peka Peka Road to be undertaken to COPTTM Level 1 standards.
- The temporary intersection layout for the State Highway 1 site access point will be as per the drawing below



FOR TOC
NOT FOR CONSTRUCTION



SH1 MACKAYS TO PEKA PEKA EXPRESSWAY RP 1012/0.00 TO 1023/5.00 PEKA PEKA RD INTERCHANGE STAGE 2

CV-CM-328

-328 0