SECTOR 3 OTAIHANGA

NZS 6806 - Assessment matrix

Impact key	Potential effects of noise mitigation option
+++	significant positive effects
+ +	moderate positive effects
+	minor positive effects
0	insignificant (no effects)
-	minor adverse effects
	moderate adverse effects
	significant adverse effects

A brief description of the basis for each rating should be added in the spaces below the ratings.

Assessment Criteria	Responsible	Option 1	Option 2	Option 3	Issues/Risks
Compliance with NZS 6806 noise criteria, and requirement for building-modification measures	Acoustics	+3	+1	+1	
		All in Cat A	All in Cat B, though I would rate this as - in this instance	Half and half in Cat A and B, though I would rate this as - in this instance	
Effect of changes to the existing noise environment	Acoustics	-2	-1	-2	
		Average increase of 9 dB, highest 10 dB	Increase of 12 dB for all PPF	Average increase of 11 dB, up to 15 dB	
Achievement of the NZS 6806	Acoustics	+1	-1	+1	
structural mitigation performance standards		4 dB average structural mitigation	2 dB average structural mitigation	4 dB average structural mitigation	
Value for money, including	Acoustics	-2	-2	-2	428m of TL4/5 carrying

Assessment Criteria	Responsible	Option 1	Option 2	Option 3	Issues/Risks
maintenance costs and consideration of benefit cost analysis		BCR 0.3	BCR 0.2	BCR 0.3	on from Otaihanga bridge, plus additional barriers for MO1 and 2
Difference in cost compared to	Acoustics	-3	N/A	-1	
Transit's Guidelines (criteria for NZTA internal monitoring purposes)		184% compared with Transit Guidelines		19% compared with Transit Guidelines	
Compliance with relevant safety	Roading	0	0	0	
standards and guidelines		Ok for safety.	Ok for safety.	Ok for safety.	
	Structures	0	0	0	
Constructability/technical feasibility	Roading	0	0	0	
		Buildable.	Buildable.	Buildable.	
	Structures	0	0	0	
	Construction	0	0	0	
Availability of sufficient land for construction and maintenance and the extent to which NZTA would need to acquire land, or interests in land	NZTA	0	0	0	
Potential effects on known heritage or cultural values	Cultural	0	0	0	

Assessment Criteria	Responsible	Option 1	Option 2	Option 3	Issues/Risks
The extent to which the mitigation option promotes integration and establishes visual coherence and continuity in form, scale and appearance of structures and landscape proposals along the route	Visual / landscape	0	0	0	
Road users' views to the surrounding landscape and key features/ locations in particular	Visual / landscape	0	0	0	
Maintenance or enhancement of visual amenity for surrounding residents	Visual / landscape	0	0	0	
Utilisation of materials that reflect the character of the location	Visual / landscape	0	0	0	
Maintenance or enhancement of the convenience and attractiveness of pedestrian and cycle networks	Urban design	0	0	0	
Maintenance or enhancement of safe routes to school	Urban design	0	0	0	
Impacts (land take, amenity and usability) on community facilities (reserve, school, playground, playing field, etc)	Urban design	0	0	0	
Public access to the coastal marine area, rivers, or lakes	Urban design	0	0	0	

Assessment Criteria	Responsible	Option 1	Option 2	Option 3	Issues/Risks
Public safety and security	Urban design	0	0	0	
Potential effects on areas of significant indigenous vegetation and significant habitats of indigenous fauna	Ecology	0	0	0	
Natural character of the coastal environment, wetlands, lakes, rivers, and their margins	Ecology	0	0	0	
	Visual / landscape	0	0	0	
Potential effects on coastal processes	Hydrology	0	0	0	
Potential flooding effects	Hydrology	0	0	0	
Resource efficiency (including avoidance of waste)	Sustainability	0	0	0	
Potential effects on greenhouse gas emissions	Sustainability	0	0	0	
Other:		0	0	0	

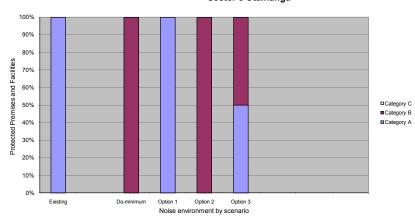
Final Comments: Option 3 preferred just retaining 1.1 on west side.

Suggestion made to build up peat on one side of wall to make it visually integrate into rural environment.

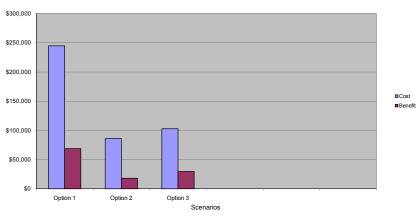
Project M2PP						
Sector 3 Ota	ihanga					
Protected Premis	ses and Facilities					
	Existing	Do-minimum	Option 1	Option 2	Option 3	
Category A	4	0	4	0	2	
Category B		4		4	2	
Category C	0	0	0	0	0	
Total	4	4	4	4	4	
Benefit-Cost Rat	io					
			Option 1	Option 2	Option 3	
		Cost	\$244,800	\$86,160	\$102,720	
		Benefit	\$68,914	\$18,090	\$29,719	
		BCR	0.28	0.21	0.29	
		Transit	184%	0%	19%	
		Structural	4.0 dB	2.1 dB	3.5 dB	

Graphs

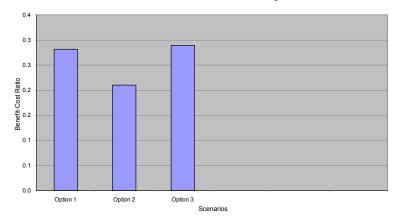
Sector 3 Otaihanga



Sector 3 Otaihanga



Sector 3 Otaihanga



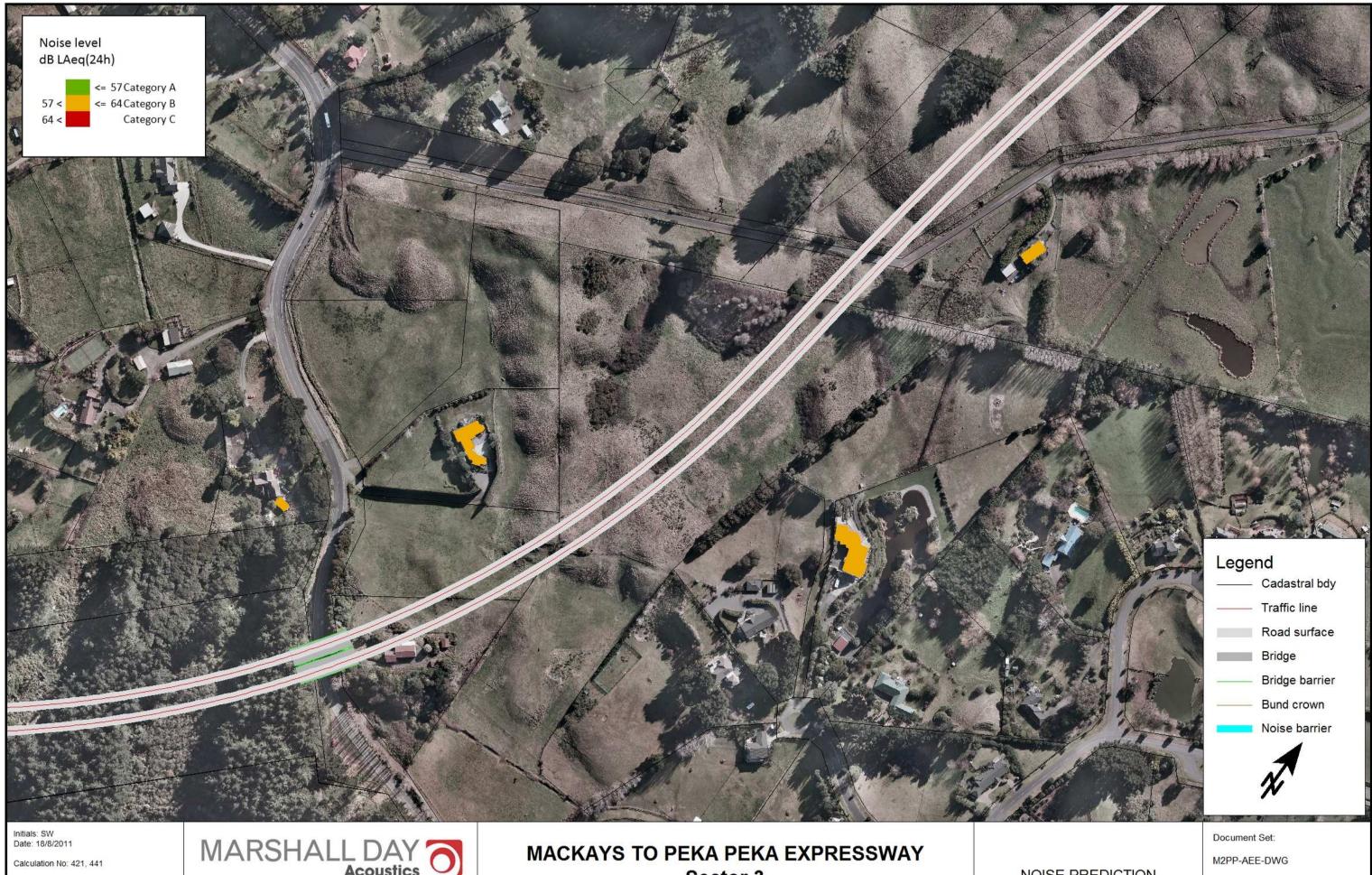
Project: Area: M2PP Sector 3 Otaihanga

AADT: **2**,000 to 75,000 vehicles per day

More than 75,000 vehicles per day

Option 2 (option to comply with Transit's Guidelines) Transit:

			New				Preferred
		Reformat	Altered				Mitigation Option
Protected Premises and	Facilities	New or	Existing	Do-minimum	Option 1	Option 2	Option 3
Street address	Floor	Altered	L _{Aeq(24h)} dB	L _{Aeq(24h)} dB	$L_{Aeq(24h)} dB$	L _{Aeq(24h)} dB	L _{Aeq(24h)} dB
Otaihanga Rd 150	1. Floor	New	Altered	59	56	59	56
Otaihanga Rd 155	1. Floor	New	Altered	59	56	59	56
Grand Poppa Way 20	2. Floor	New	Altered	59	55	59	59
Otaihanga Rd 121	1. Floor	New	Altered	62	57	58	62



A3 Scale 1:2500

0 12.5 25 50 75 100 m



NZ TRANSPORT Mackays to Peka Peka

Sector 3 **Otaihanga Road Area Do-minimum Scenario**

NOISE PREDICTION **SCENARIOS SHEET 47 OF 75**

Drawing No.:



A3 Scale 1:2500

NZ TRANSPORT 0 12.5 25 50 75 100 m

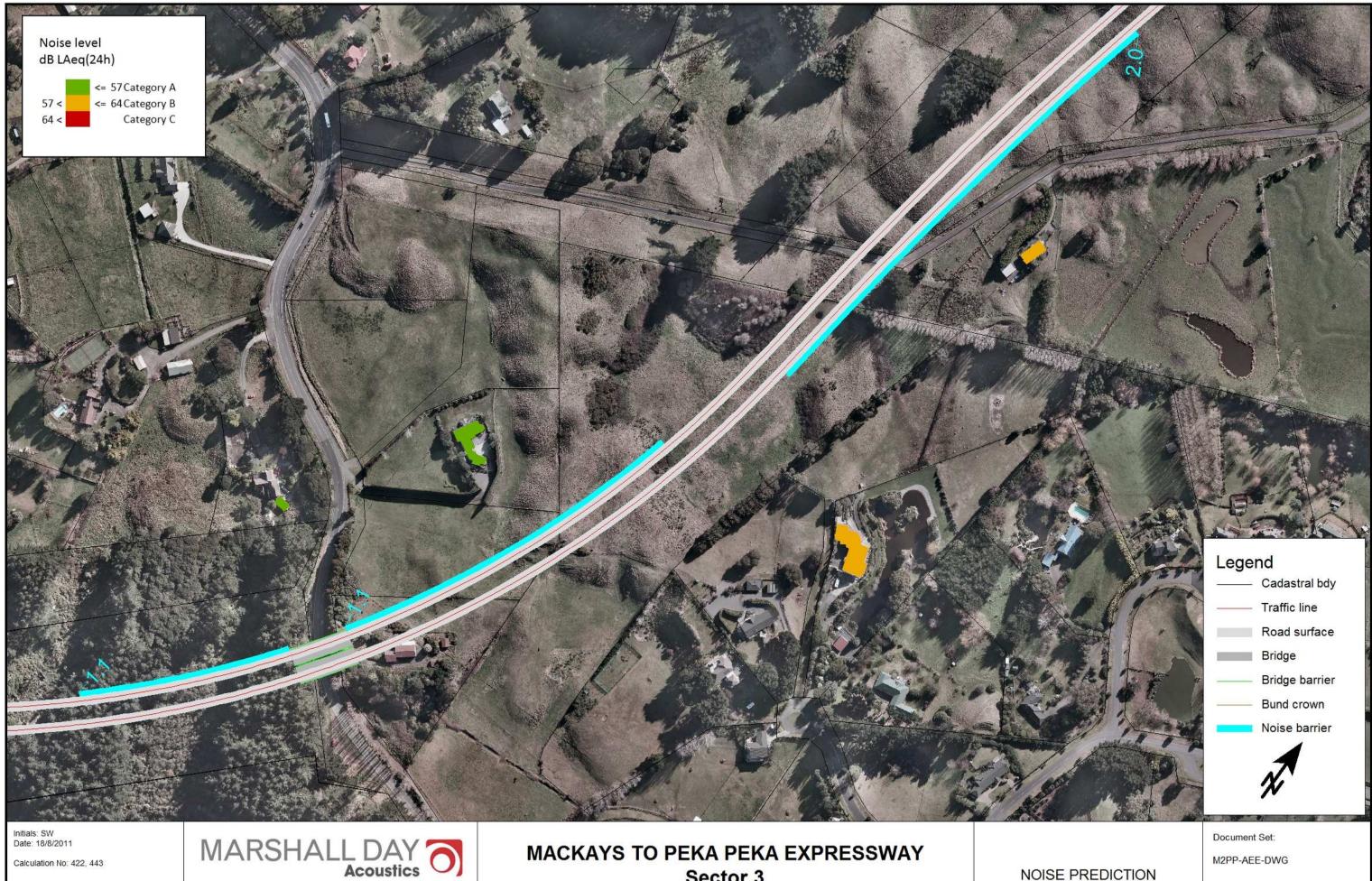
MARSHALL DAY O

Mackays to Peka Peka

Sector 3 Otaihanga Road Area **Mitigation Option 1**

SCENARIOS SHEET 48 OF 75

Drawing No.:



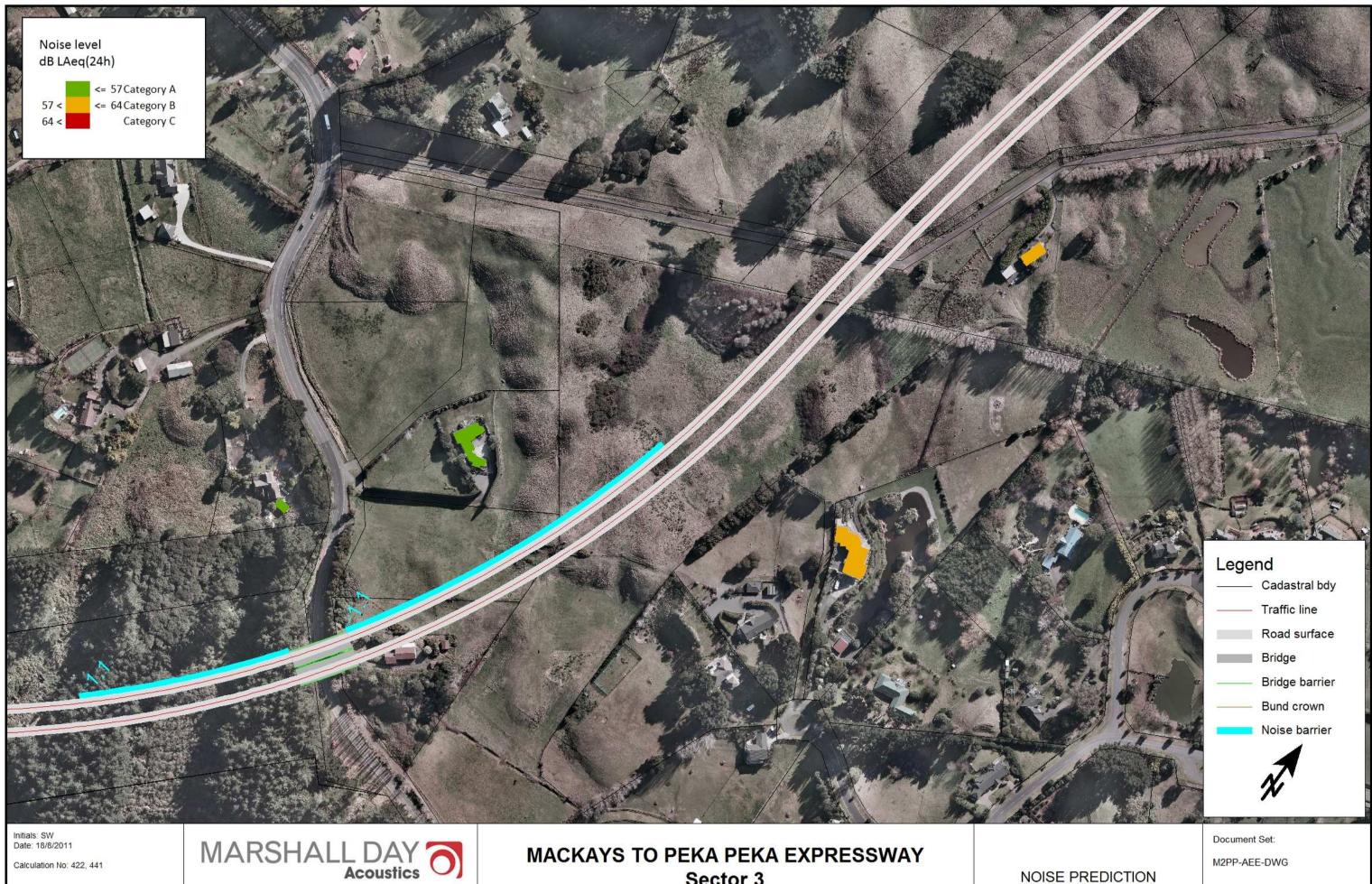
A3 Scale 1:2500

NZ TRANSPORT Mackays to Peka Peka 0 12.5 25 50 75 100 m

Sector 3 **Otaihanga Road Area** Mitigation Option 2 (Noise Guidelines)

SCENARIOS SHEET 49 OF 75

Drawing No.:



A3 Scale 1:2500 0 12.5 25 50 75 100 NZ TRANSPORT AGENCY MACHINE

Mackays to Peka Peka

MACKAYS TO PEKA PEKA EXPRESSWAY
Sector 3
Otaihanga Road Area
Mitigation Option 3

NOISE PREDICTION SCENARIOS SHEET 50 OF 75

Drawing No.: