# Tonkin+Taylor



















**Exceptional thinking together** 

www.tonkintaylor.co.nz

## WAKA KOTAHI NZ TRANSPORT AGENCY PEKA PEKA TO ŌTAKI SH1 REVOCATION PRELIMINARY DESIGN

## Client Review Issue

DRAWING	Rev Title
GENERAL	
• 85920.0040-GE-0001	1 DRAWING LIST
• 85920.0040-GE-0002	1 LOCALITY PLAN
• 85920.0040-GE-0010	1 LEGEND AND NOTES
• 85920.0040-GE-0020	1 OVERALL LAYOUT PLAN
GENERAL PLANS	
• 85920.0040-GE-0201	1 PROPOSED LAYOUT - SHEET 1 OF 24
• 85920.0040-GE-0202	1 PROPOSED LAYOUT - SHEET 2 OF 24
• 85920.0040-GE-0203	1 PROPOSED LAYOUT - SHEET 3 OF 24
• 85920.0040-GE-0204	1 PROPOSED LAYOUT - SHEET 4 OF 24
• 85920.0040-GE-0205	1 PROPOSED LAYOUT - SHEET 5 OF 24
• 85920.0040-GE-0206	1 PROPOSED LAYOUT - SHEET 6 OF 24
• 85920.0040-GE-0207	1 PROPOSED LAYOUT - SHEET 7 OF 24
• 85920.0040-GE-0208	1 PROPOSED LAYOUT - SHEET 8 OF 24
• 85920.0040-GE-0209	1 PROPOSED LAYOUT - SHEET 9 OF 24
• 85920.0040-GE-0210	1 PROPOSED LAYOUT - SHEET 10 OF 24
• 85920.0040-GE-0211	1 PROPOSED LAYOUT - SHEET 11 OF 24
• 85920.0040-GE-0212	1 PROPOSED LAYOUT - SHEET 12 OF 24
• 85920.0040-GE-0213	1 PROPOSED LAYOUT - SHEET 13 OF 24
• 85920.0040-GE-0214	1 PROPOSED LAYOUT - SHEET 14 OF 24
• 85920.0040-GE-0215	1 PROPOSED LAYOUT - SHEET 15 OF 24
• 85920.0040-GE-0216	1 PROPOSED LAYOUT - SHEET 16 OF 24
• 85920.0040-GE-0217	1 PROPOSED LAYOUT - SHEET 17 OF 24
• 85920.0040-GE-0218	1 PROPOSED LAYOUT - SHEET 18 OF 24
• 85920.0040-GE-0219	1 PROPOSED LAYOUT - SHEET 19 OF 24
• 85920.0040-GE-0220	1 PROPOSED LAYOUT - SHEET 20 OF 24
• 85920.0040-GE-0221	1 PROPOSED LAYOUT - SHEET 21 OF 24
• 85920.0040-GE-0222	1 PROPOSED LAYOUT - SHEET 22 OF 24
• 85920.0040-GE-0223	1 PROPOSED LAYOUT - SHEET 23 OF 24
• 85920.0040-GE-0224	1 PROPOSED LAYOUT - SHEET 24 OF 24
CIVIL	
• 85920.0040-CV-0301	1 TYPICAL ROAD CROSS SECTIONS - SHEET 1 OF 11
• 85920.0040-CV-0302	1 TYPICAL ROAD CROSS SECTIONS - SHEET 2 OF 11
• 85920.0040-CV-0303	1 TYPICAL ROAD CROSS SECTIONS - SHEET 3 OF 11
• 85920.0040-CV-0304	1 TYPICAL ROAD CROSS SECTIONS - SHEET 4 OF 11
• 85920.0040-CV-0305	1 TYPICAL ROAD CROSS SECTIONS - SHEET 5 OF 11
• 85920.0040-CV-0306	1 TYPICAL ROAD CROSS SECTIONS - SHEET 6 OF 11

DRAWING	Rev	Title
• 85920.0040-CV-0307	1	TYPICAL ROAD CROSS SECTIONS - SHEET 7 OF 11
• 85920.0040-CV-0308	1	TYPICAL ROAD CROSS SECTIONS - SHEET 8 OF 11
• 85920.0040-CV-0309	1	TYPICAL ROAD CROSS SECTIONS - SHEET 9 OF 11
• 85920.0040-CV-0310	1	TYPICAL ROAD CROSS SECTIONS - SHEET 10 OF 11
• 85920.0040-CV-0311	1	TYPICAL ROAD CROSS SECTIONS - SHEET 11 OF 11
• 85920.0040-CV-0361	1	STANDARD ROAD DETAILS
DRAINAGE		
• 85920.0040-DR-0401	1	PROPOSED DRAINAGE LAYOUT - SHEET 1 OF 24
• 85920.0040-DR-0402	1	PROPOSED DRAINAGE LAYOUT - SHEET 2 OF 24
• 85920.0040-DR-0403	1	PROPOSED DRAINAGE LAYOUT - SHEET 3 OF 24
• 85920.0040-DR-0404	1	PROPOSED DRAINAGE LAYOUT - SHEET 4 OF 24
• 85920.0040-DR-0405	1	PROPOSED DRAINAGE LAYOUT - SHEET 5 OF 24
• 85920.0040-DR-0406	1	PROPOSED DRAINAGE LAYOUT - SHEET 6 OF 24
• 85920.0040-DR-0407	1	PROPOSED DRAINAGE LAYOUT - SHEET 7 OF 24
• 85920.0040-DR-0408	1	PROPOSED DRAINAGE LAYOUT - SHEET 8 OF 24
• 85920.0040-DR-0409	1	PROPOSED DRAINAGE LAYOUT - SHEET 9 OF 24
• 85920.0040-DR-0410	1	PROPOSED DRAINAGE LAYOUT - SHEET 10 OF 24
• 85920.0040-DR-0411	1	PROPOSED DRAINAGE LAYOUT - SHEET 11 OF 24
• 85920.0040-DR-0412	1	PROPOSED DRAINAGE LAYOUT - SHEET 12 OF 24
• 85920.0040-DR-0413	1	PROPOSED DRAINAGE LAYOUT - SHEET 13 OF 24
• 85920.0040-DR-0414	1	PROPOSED DRAINAGE LAYOUT - SHEET 14 OF 24
• 85920.0040-DR-0415	1	PROPOSED DRAINAGE LAYOUT - SHEET 15 OF 24
• 85920.0040-DR-0416	1	PROPOSED DRAINAGE LAYOUT - SHEET 16 OF 24
• 85920.0040-DR-0417	1	PROPOSED DRAINAGE LAYOUT - SHEET 17 OF 24
• 85920.0040-DR-0418	1	PROPOSED DRAINAGE LAYOUT - SHEET 18 OF 24
• 85920.0040-DR-0419	1	PROPOSED DRAINAGE LAYOUT - SHEET 19 OF 24
• 85920.0040-DR-0420	1	PROPOSED DRAINAGE LAYOUT - SHEET 20 OF 24
• 85920.0040-DR-0421	1	PROPOSED DRAINAGE LAYOUT - SHEET 21 OF 24
• 85920.0040-DR-0422	1	PROPOSED DRAINAGE LAYOUT - SHEET 22 OF 24
• 85920.0040-DR-0423	1	PROPOSED DRAINAGE LAYOUT - SHEET 23 OF 24
• 85920.0040-DR-0424	1	PROPOSED DRAINAGE LAYOUT - SHEET 24 OF 24
TRANSPORT		
• 85920.0040-TR-0501	1	RAHUI RD / MILL RD INTERSECTION PLAN
• 85920.0040-TR-0502	1	ARTHUR ST INTERSECTION PLAN
• 85920.0040-TR-0503	1	WAERENGA RD INTERSECTION PLAN
• 85920.0040-TR-0504	1	RIVERBANK RD INTERSECTION PLAN
• 85920.0040-TR-0505	1	TE HORO BEACH RD INTERSECTION PLAN
STRUCTURES		
• 85920.0040-ST-0661	1	STANDARD DETAILS
		ORIGINAL IN COLOUR

• Denotes drawing this issue: 26/11/2021











RWD 26/11/21

DRAWING CHECKED MROH NOT FOR CONSTRUCTION

DSW Oct.21 RWD 5/10/21 **DRAWING STATUS CLIENT REVIEW ISSUE** PROJECT PHASE

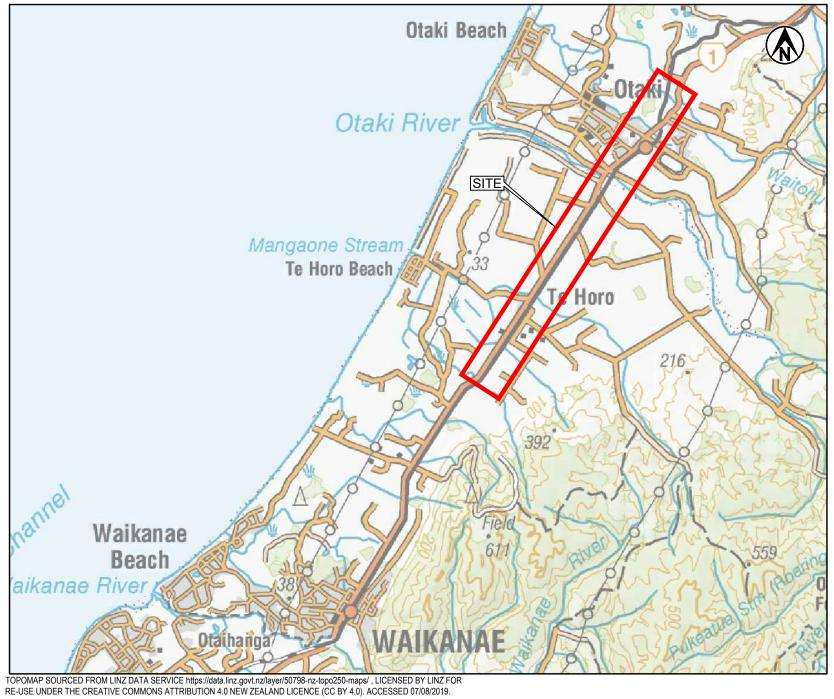
PRELIMINARY DESIGN

THIS DRAWING IS NOT TO BE USED FOR CONSTRUCTION PURPOSES UNLESS SIGNED AS APPROVED

**CLIENT WAKA KOTAHI NZ TRANSPORT AGENCY** PROJECT PEKA PEKA TO ŌTAKI SH1 REVOCATION

TITLE GENERAL DRAWING LIST

DWG No. 85920.0040-GE-0001



LOCALITY PLAN SCALE 1:100,000





1	FOR CLIENT REVIEW

REVIEW	DSW	RWD	26
NI .	CAD	CHIK	

DE			
DRA			
NC	26/11/21	RWD	W

RWD 26/11/21 AWING CHECKED MROH 5/10/21 OT FOR CONSTRUCTION

DRAWING STATUS **CLIENT REVIEW ISSUE** PROJECT PHASE PRELIMINARY DESIGN

THIS DRAWING IS NOT TO BE USED FOR CONSTRUCTION PURPOSES UNLESS SIGNED AS APPROVED


**CLIENT WAKA KOTAHI NZ TRANSPORT AGENCY** PROJECT PEKA PEKA TO ŌTAKI SH1 REVOCATION

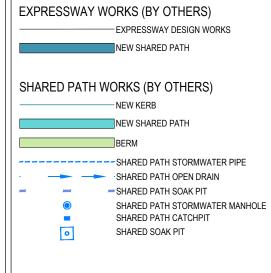
TITLE GENERAL

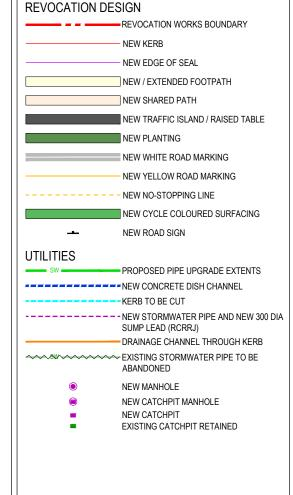
LOCALITY PLAN SCALE (A3) 1:100,000

DWG No. 85920.0040-GE-0002

### **LEGENDS**







#### GENERAL NOTES:

- ALL DIMENSIONS IN METRES UNLESS NOTED OTHERWISE.
- AERIAL PHOTO SOURCED FROM LINZ DATA SERVICE <a href="https://data.linz.govt.nz/layer/95526-kapiti-coast-010m-urban-aerial-photos-2017/">https://data.linz.govt.nz/layer/95526-kapiti-coast-010m-urban-aerial-photos-2017/>, LICENSED BY LINZ FOR RE-USE UNDER THE CREATIVE COMMONS ATTRIBUTION 4.0 NEW ZEALAND LICENCE (CC BY 4.0). ACCESSED 21/10/2020
- PROPERTY BOUNDARIES SOURCED FROM LINZ DATA SERVICE <a href="https://data.linz.govt.nz/layer/50772-nz-primary-parcels/">https://data.linz.govt.nz/layer/50772-nz-primary-parcels/</a>, LICENSED BY LINZ FOR RE-USE UNDER THE CREATIVE COMMONS ATTRIBUTION 4.0 NEW ZEALAND LICENCE (CC BY 4.0). ACCESSED 04/11/2020.
- EXISTING STATE HIGHWAY FEATURES AND ROAD MARKINGS SUPPLIED BY REVEAL, DATED 4/26/2021.
- AS BUILT UTILITIES AND PP2O REFERENCE DRAWINGS SUPPLIED BY WAKA KOTAHI. RECEIVED 05/10/2020
- REVOCATION SHARED PATH SUPPLIED BY WSP, REFERENCE FILE: 5-C3399.21(1) C1-C12\_C31-C43\_11-08-2020.dwg. RECEIVED 12/08/2020 FOR SHARED PATH DESIGN DETAILS REFER TO WSP DOCUMENTATION
- FOR LANDSCAPE DESIGN REFER TO STUDIO PACIFIC LANDSCAPE DOCUMENTATION.

#### UTILITIES NOTES

- I. FOR TYPICAL ROAD CROSS SECTION REFER TO DRAWING 85920.0040-CV-0300 SERIES DRAWINGS. 2. FOR SHARED PATH DESIGN REFER TO WSP DRAWINGS 5-C3399.21(1) C1 TO C43.
- 3. FOR LANDSCAPE DESIGN REFER TO STUDIO PACIFIC LANDSCAPE DOCUMENTATION.
- 4. NEW DRAINAGE TO BE IN ACCORDANCE WITH THE FOLLOWING KCDC STANDARD DETAILS:
  - KCDC-SW-001 STANDARD SINGLE SUMP
  - KCDC-CM-001 EMBEDMENT AND TRENCHFILL
  - KCDC-CM-004 STANDARD MANHOLE DETAILS
  - KCDC-CM-008 MANHOLE DETAILS KCDC-RD-001 KERB AND CHANNEL DETAILS
  - KCDC-SW-002 STANDARD DOUBLE SUMPS
  - EXISTING UTILITIES GREYED OUT FOR CLARITY. EXISTING AND PROPOSED STORMWATER DRAINGE SHOWN IN COLOUR.
- EXPRESSWAY WORKS GREYED OUT FOR CLARITY.
- UTILITIES CLASH DETECTION AND SERVICE RELOCATIONS CARRIED OUT BY REVEAL. REFER TO 'RVL008420 PP20
- REVOCATION CLASH DETECTION MAPSHEETS 1 TO 33' AND SUPPORTING TABLES.
- NEW CATCHPIT GRATES IN CARRIAGEWAY TO BE CLASS D CYCLE FRIENDLY (HYNDS 675 x 450 STORMWATER HYDRO GRATE AND FRAME OR SIMILAR APPROVED). NEW DISH CHANNEL GRATES IN FOOTPATH TO BE CLASS A PEDESTRIAN FRIENDLY (HYNDS 675 x 450 GALVANIZED HEELPROOF GRATE AND FRAME OR SIMILAR APPROVED)











DSW RWD 26/11/21

**DESIGN CHECKED** DRAWING CHECKED NOT FOR CONSTRUCTION

JASZ Oct.21 DSW Oct.21 RWD MROH 5/10/21

26/11/21

**DRAWING STATUS** CLIENT REVIEW ISSUE

PRELIMINARY DESIGN

THIS DRAWING IS NOT TO BE USED FOR CONSTRUCTION PURPOSES UNLESS SIGNED AS APPROVED

**CLIENT WAKA KOTAHI NZ TRANSPORT AGENCY** PROJECT PEKA PEKA TO ŌTAKI SH1 REVOCATION

TITLE GENERAL

LEGEND AND NOTES

DWG No. 85920.0040-GE-0010

Kapiti Coast
DISTRICT COUNCIL
Hard Whakamuri, Ka Titiro Whakamua SCALE (A3) 1:1000 DWG No. 85920.0040-GE-0201 REV 1 Exceptional thinking together





FOR CLIENT REVIEW


RWD 26/11/21 DSW

NOT FOR CONSTRUCTION

THIS DRAWING IS NOT TO BE USED FOR CONSTRUCTION PURPOSES UNLESS SIGNED AS APPROVED

PROPOSED LAYOUT - SHEET 2 OF 24

SCALE (A3) 1:1000 DWG No. 85920.0040-GE-0202



FOR CLIENT REVIEW

NOT FOR CONSTRUCTION RWD 26/11/21

DSW

THIS DRAWING IS NOT TO BE USED FOR CONSTRUCTION PURPOSES UNLESS SIGNED AS APPROVED

SCALE (A3) 1:1000

PROPOSED LAYOUT - SHEET 3 OF 24

DWG No. 85920.0040-GE-0203



CONSENT FOR REDEVELOPMENT OF TWO LOTS. REVOCATION DESIGN WILL REQUIRE CONSIDERATION OF POTENTIAL NEW

> NEW SHARED PATH (IN REVOCATION WORKS)

> > Kāpiti Coast
> > DISTRICT COUNCIL
> > La Guid Maharamuri, Ka Titiro Whakamus

FOR CLIENT REVIEW DSW NOT FOR CONSTRUCTION

RWD 26/11/21

THIS DRAWING IS NOT TO BE USED FOR CONSTRUCTION PURPOSES UNLESS SIGNED AS APPROVED SCALE (A3) 1:1000

PROPOSED LAYOUT - SHEET 5 OF 24

DWG No. 85920.0040-GE-0205



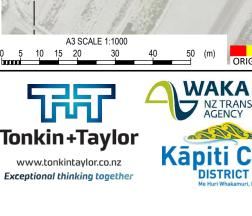


FOR CLIENT REVIEW DSW RWD 26/11/21

SCALE (A3) 1:1000

PROPOSED LAYOUT - SHEET 6 OF 24

DWG No. 85920.0040-GE-0206





N CA	AD CHK
REVIEW DS	SW RWD

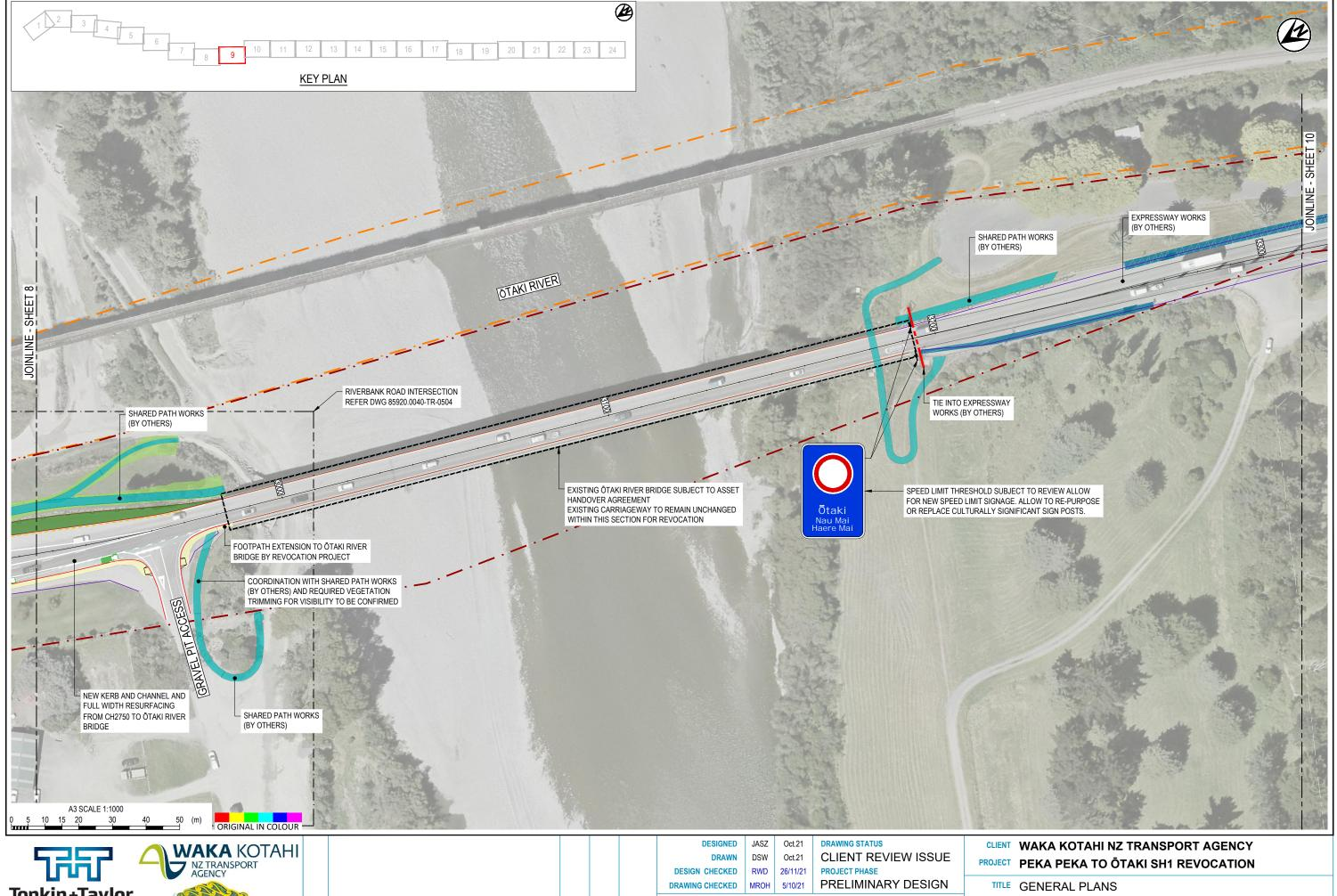
THIS DRAWING IS NOT TO BE USED FOR CONSTRUCTION PURPOSES UNLESS SIGNED AS APPROVED

SCALE (A3) 1:1000 DWG No. 85920.0040-GE-0207

SCALE (A3) 1:1000

DWG No. 85920.0040-GE-0208







COPYRIGHT ON THIS DRAWING IS RESERVED DO NOT SCALE FROM THIS DRAWING - IF IN DOUBT, ASK



FOR CLIENT REVIEW


DSW RWD 26/11/21

NOT FOR CONSTRUCTION


THIS DRAWING IS NOT TO BE USED FOR CONSTRUCTION PURPOSES UNLESS SIGNED AS APPROVED

PROPOSED LAYOUT - SHEET 9 OF 24

SCALE (A3) 1:1000 DWG No. 85920.0040-GE-0209 REV 1



DWG No. 85920.0040-GE-0219



Kapiti Coast
DISTRICT COUNCIL
HUTI WHAKAMUTI, KA TITUTO WHAKAMUJA SCALE (A3) 1:1000 Exceptional thinking together

LIWA

SCALE (A3) 1:100

REV 1

DWG No. 85920.0040-CV-0304

www.tonkintaylor.co.nz

Exceptional thinking together


FOR CLIENT REVIEW

Exceptional thinking together

SCALE (A3) 1:20

REV 1

DWG No. 85920.0040-CV-0361





FOR CLIENT REVIEW LIWA

RWD 26/11/21

DRAWING CHECKED MROH 5/10/21

NOT FOR CONSTRUCTION

PRELIMINARY DESIGN

THIS DRAWING IS NOT TO BE USED FOR CONSTRUCTION PURPOSES UNLESS SIGNED AS APPROVED

TITLE DRAINAGE

SCALE (A3) 1:1000

PROPOSED DRAINAGE LAYOUT - SHEET 1 OF 24

DWG No. 85920.0040-DR-0401





FOR CLIENT REVIEW

LIWA RWD 26/11/21

RWD DRAWING CHECKED MROH 5/10/21

NOT FOR CONSTRUCTION

PRELIMINARY DESIGN

THIS DRAWING IS NOT TO BE USED FOR CONSTRUCTION PURPOSES UNLESS SIGNED AS APPROVED

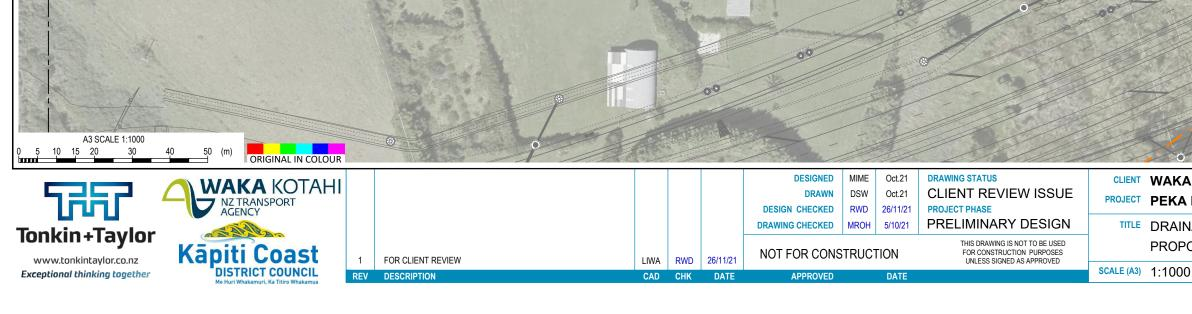
TITLE DRAINAGE

SCALE (A3) 1:1000

PROPOSED DRAINAGE LAYOUT - SHEET 2 OF 24

DWG No. 85920.0040-DR-0402

DWG No. 85920.0040-DR-0403



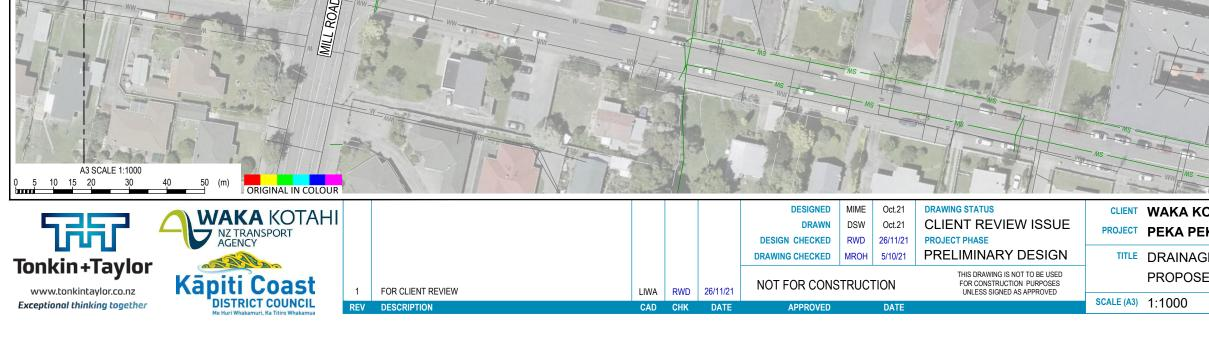




LIWA

SCALE (A3) 1:1000 DWG No. 85920.0040-DR-0404 REV 1

DWG No. 85920.0040-DR-0405







LIWA

SCALE (A3) 1:1000 DWG No. 85920.0040-DR-0408 REV 1







FOR CLIENT REVIEW LIWA

RWD 26/11/21

NOT FOR CONSTRUCTION

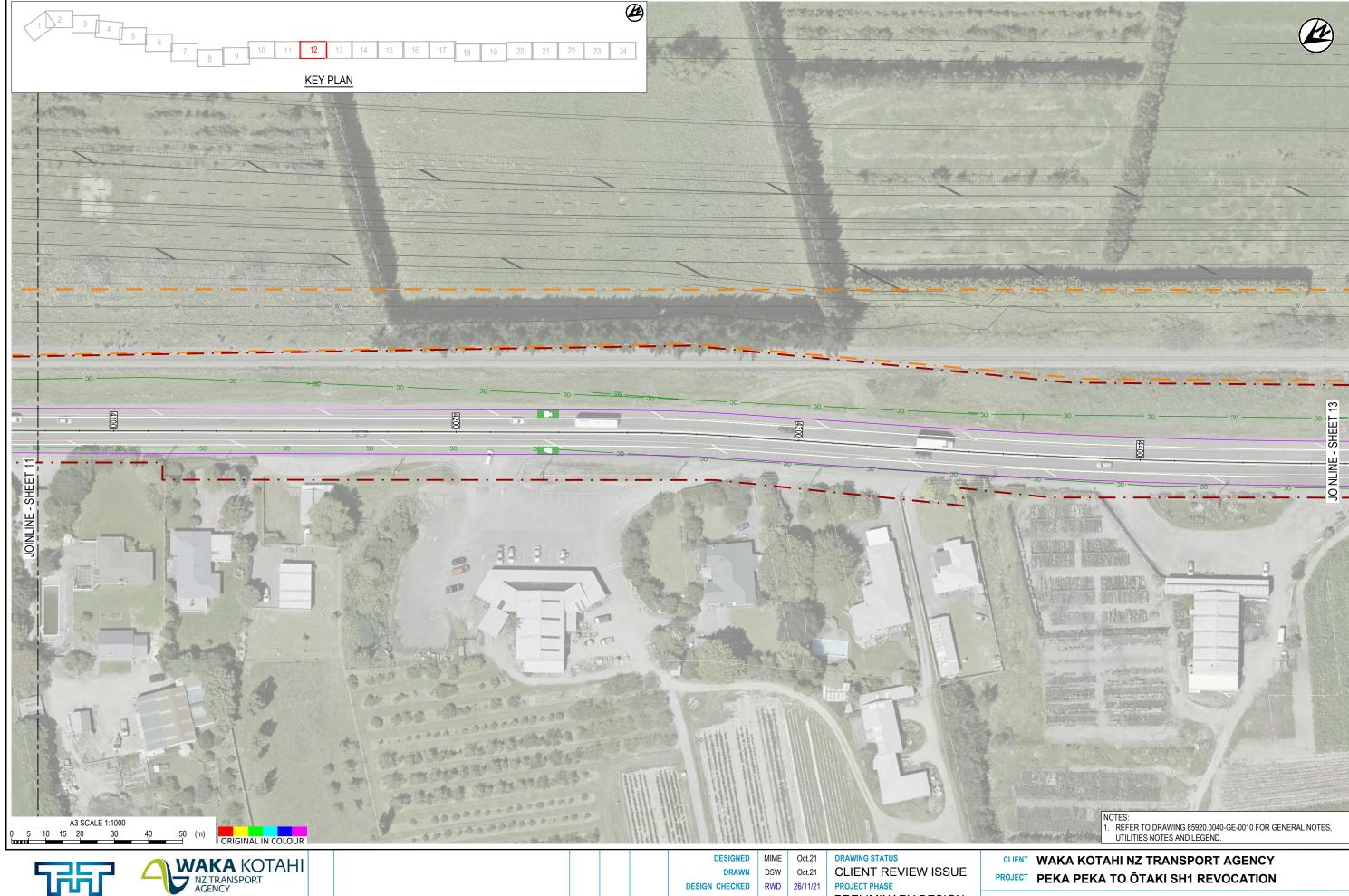
THIS DRAWING IS NOT TO BE USED FOR CONSTRUCTION PURPOSES UNLESS SIGNED AS APPROVED

PROPOSED DRAINAGE LAYOUT - SHEET 9 OF 24

REV 1

SCALE (A3) 1:1000 DWG No. 85920.0040-DR-0409

THIS DRAWING IS NOT TO BE USED FOR CONSTRUCTION PURPOSES UNLESS SIGNED AS APPROVED Kāpiti Coast SCALE (A3) 1:1000 DWG No. 85920.0040-DR-0411 REV 1 Exceptional thinking together





COPYRIGHT ON THIS DRAWING IS RESERVED DO NOT SCALE FROM THIS DRAWING - IF IN DOUBT, ASK



FOR CLIENT REVIEW

LIWA

RWD 26/11/21

DRAWING CHECKED MROH 5/10/21 NOT FOR CONSTRUCTION

PRELIMINARY DESIGN

THIS DRAWING IS NOT TO BE USED FOR CONSTRUCTION PURPOSES UNLESS SIGNED AS APPROVED

TITLE DRAINAGE

PROPOSED DRAINAGE LAYOUT - SHEET 12 OF 24

SCALE (A3) 1:1000 DWG No. 85920.0040-DR-0412 REV 1

Exceptional thinking together





FOR CLIENT REVIEW

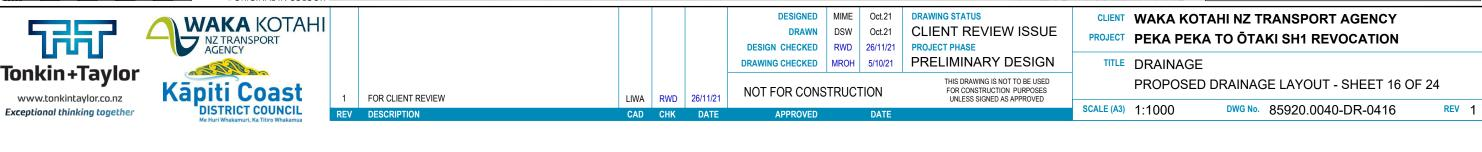
RWD 26/11/21 LIWA

NOT FOR CONSTRUCTION

THIS DRAWING IS NOT TO BE USED FOR CONSTRUCTION PURPOSES UNLESS SIGNED AS APPROVED

PROPOSED DRAINAGE LAYOUT - SHEET 15 OF 24

SCALE (A3) 1:1000 DWG No. 85920.0040-DR-0415 REV 1





Exceptional thinking together



Kāpiti Coast
DISTRICT COUNCIL
Me Huri Whakamuri (& Titir) Whakamuri SCALE (A3) 1:500 DWG No. 85920.0040-TR-0503 REV 1 Exceptional thinking together





SCALE (A3) 1:500 DWG No. 85920.0040-TR-0504 REV 1