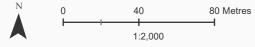
Peka Peka to Ōtaki Revocation Corridor Boundaries - Page 1 of 17

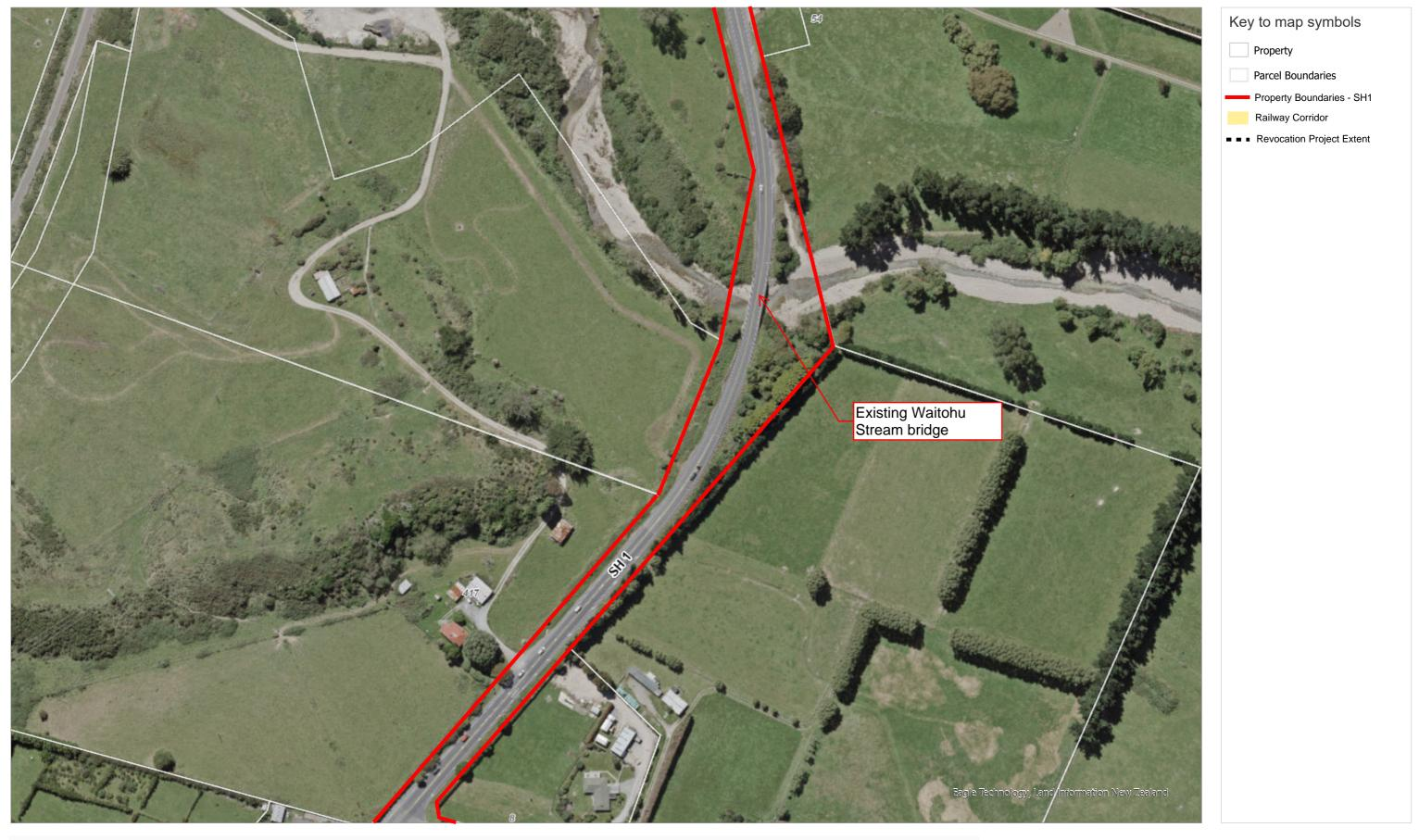






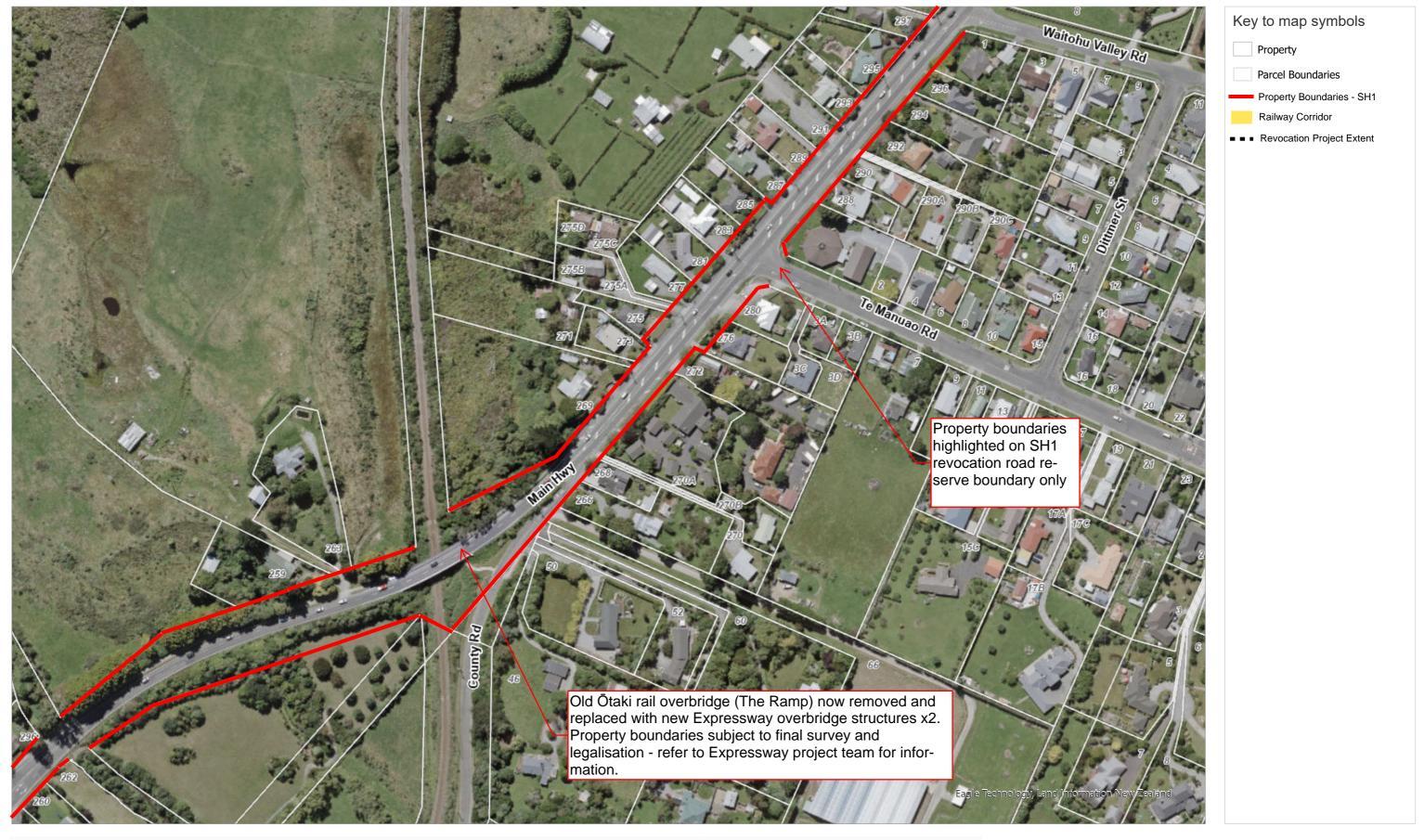
Peka Peka to Ōtaki Revocation Corridor Boundaries - Page 2 of 17





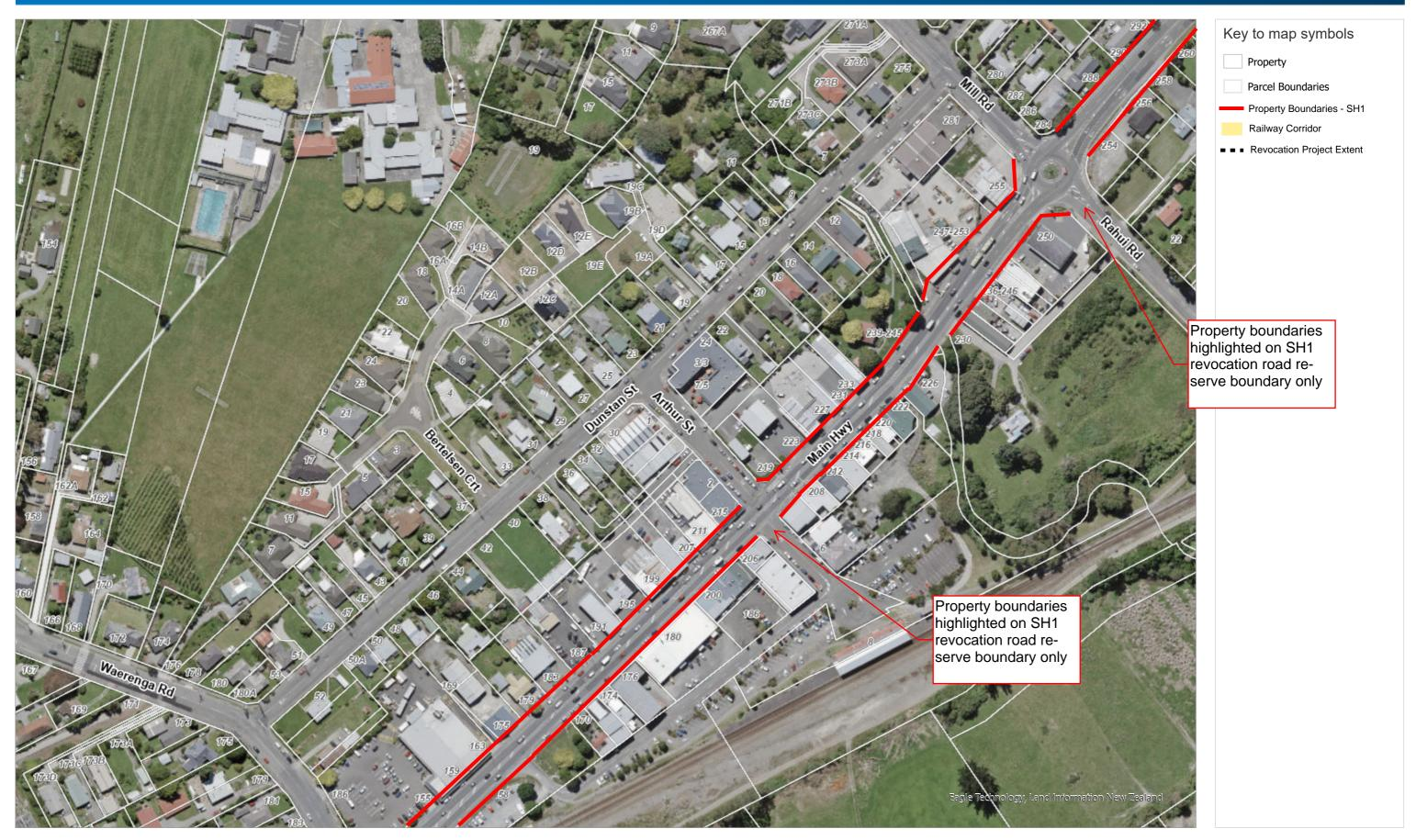
Peka Peka to Ōtaki Revocation Corridor Boundaries - Page 3 of 17

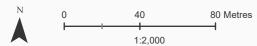




Peka Peka to Ōtaki Revocation Corridor Boundaries - Page 4 of 17

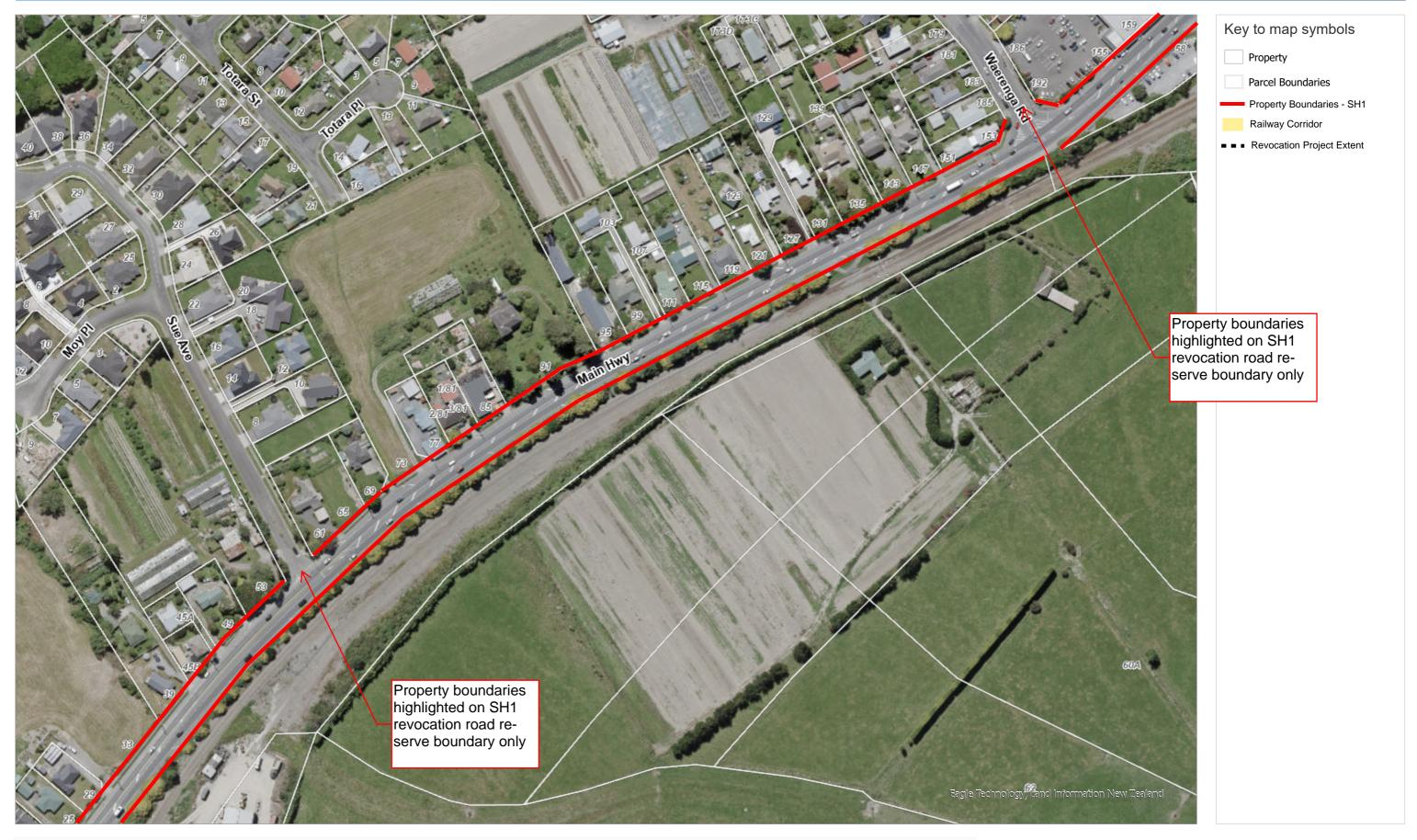


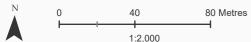




Peka Peka to Ōtaki Revocation Corridor Boundaries - Page 5 of 17

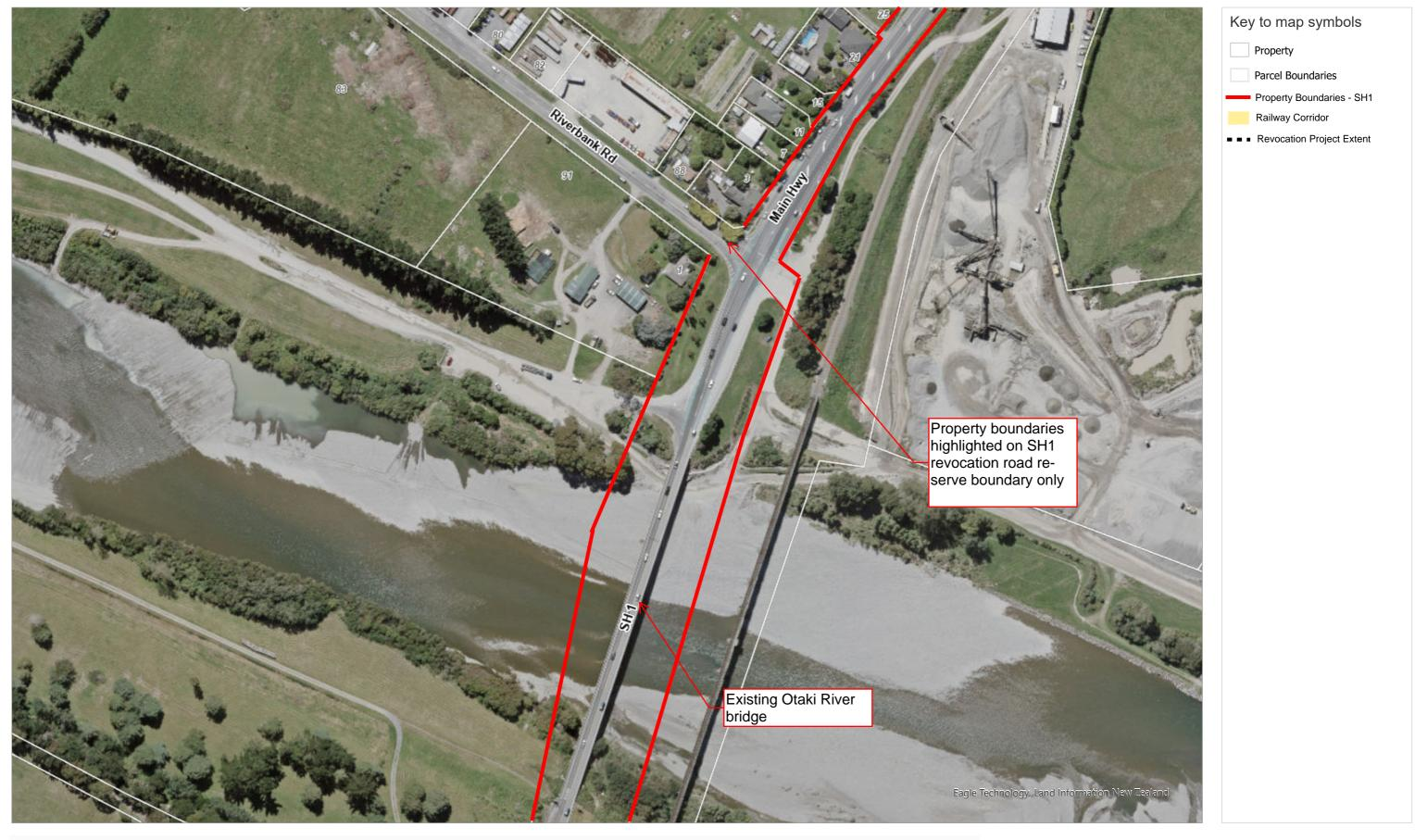


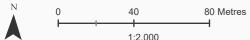




Peka Peka to Ōtaki Revocation Corridor Boundaries - Page 6 of 17

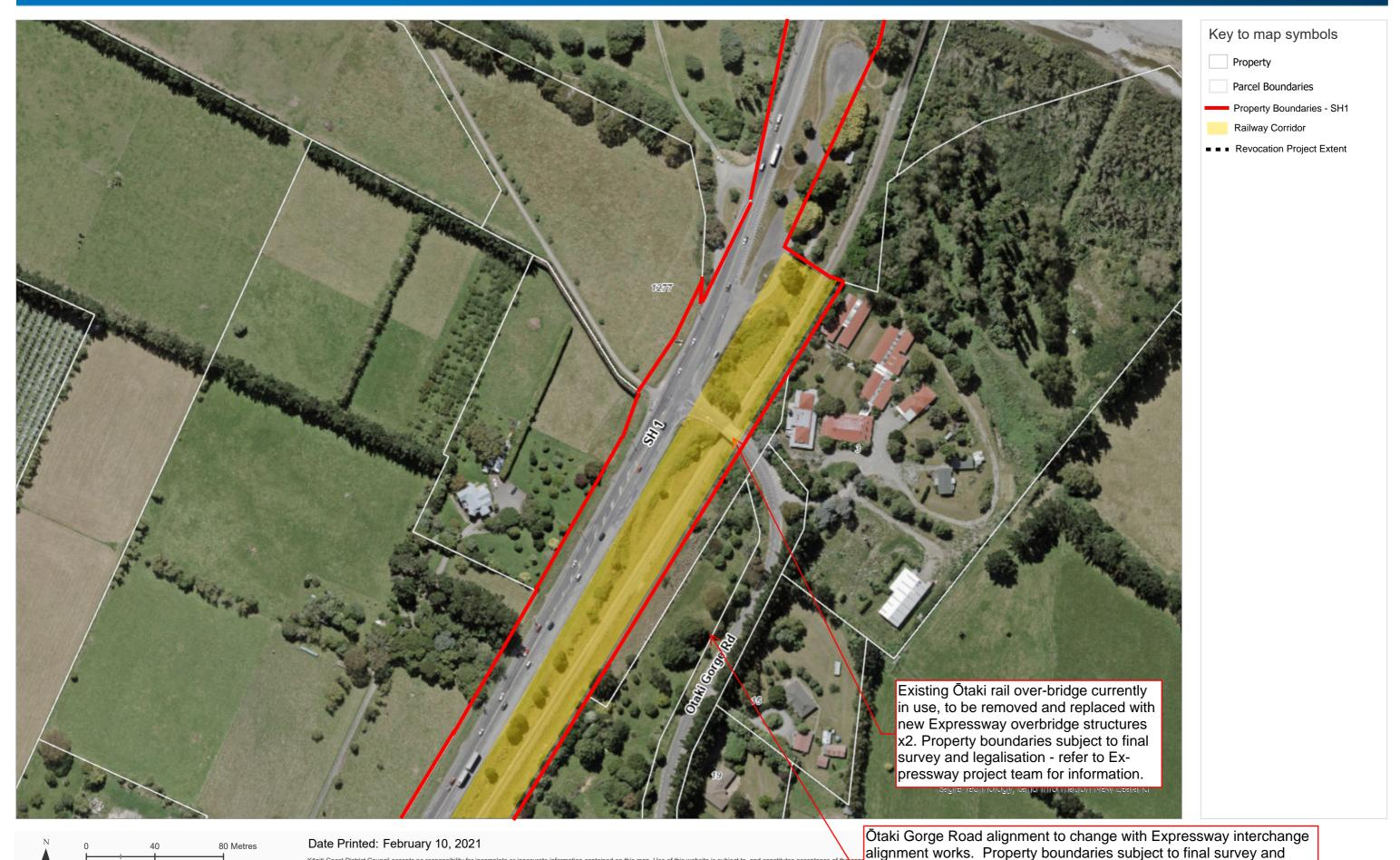






Peka Peka to Ōtaki Revocation Corridor Boundaries - Page 7 of 17





Kāpiti Coast District Council accepts no responsibility for incomplete or inaccurate information contained on this map. Use of this website is subject to, and constitutes acceptance of the contained on this map. Use of this website is subject to, and constitutes acceptance of the contained on this map. Use of this website is subject to, and constitutes acceptance of the contained on this map. Use of this website is subject to, and constitutes acceptance of the contained on this map. Use of this website is subject to, and constitutes acceptance of the contained on this map. Use of this website is subject to, and constitutes acceptance of the contained on this map. Use of this website is subject to, and constitutes acceptance of the contained on this map. Use of this website is subject to, and constitutes acceptance of the contained on this map. Use of this website is subject to, and constitutes acceptance of the contained on this map. Use of this website is subject to, and constitutes acceptance of the contained on this map. Use of this website is subject to, and constitutes acceptance of the contained on this map. Use of this website is subject to, and constitutes acceptance of the contained on this map. Use of this website is subject to, and constitutes acceptance of the contained on this map. Use of this website is subject to, and constitutes acceptance of the contained on this map. Use of this website is subject to, and constitutes acceptance of the contained on this map. Use of this website is subject to, and constitutes acceptance of the contained on this map. Use of this website is subject to, and constitutes acceptance of the contained on this map. Use of this website is subject to, and constitutes acceptance of the contained on this map. Use of this website is subject to, and constitutes acceptance of the contained on this map. Use of this website is subject to, and constitutes acceptance of the contained on the contain

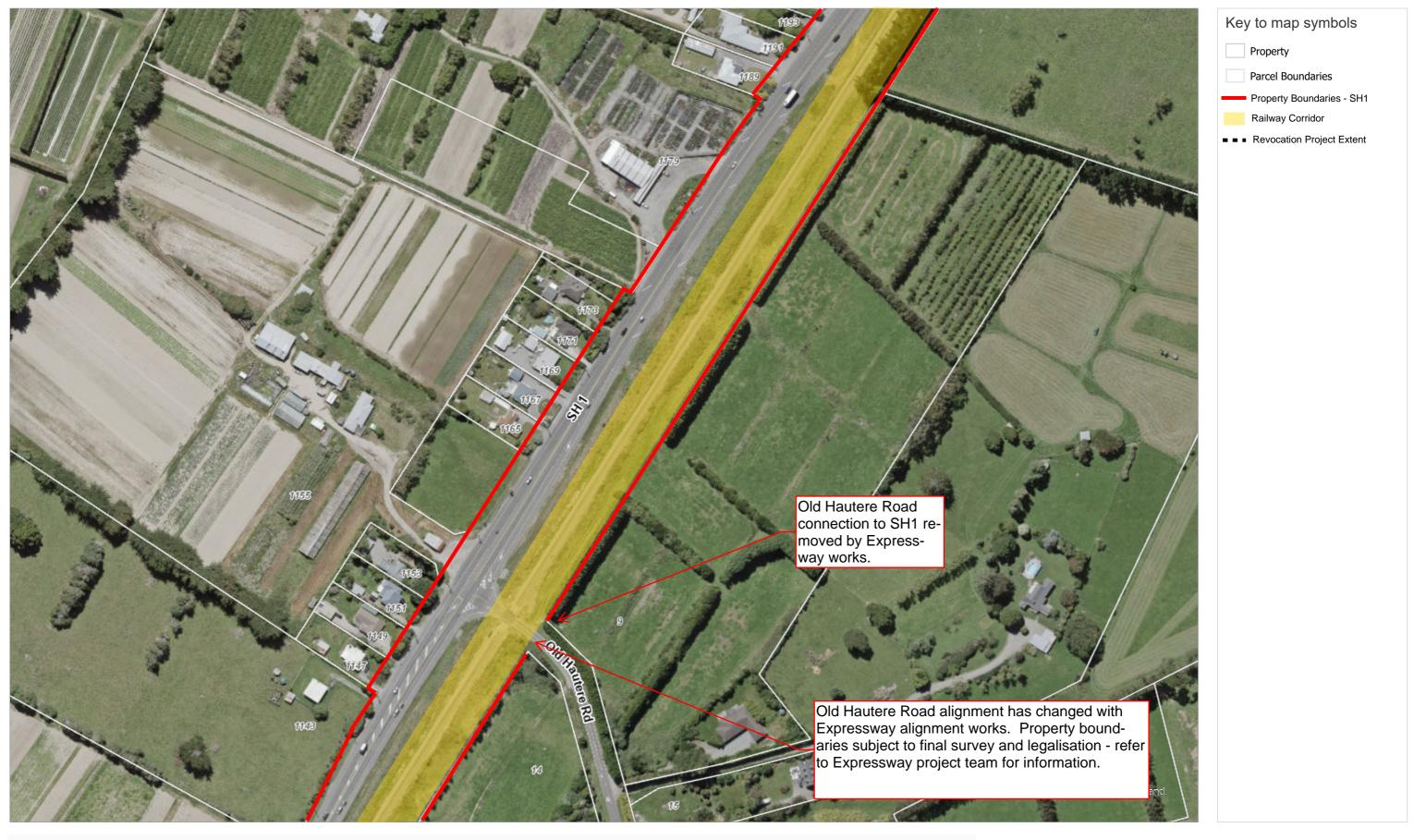
Peka Peka to Ōtaki Revocation Corridor Boundaries - Page 8 of 17

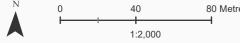




Peka Peka to Ōtaki Revocation Corridor Boundaries - Page 9 of 17







Peka Peka to Ōtaki Revocation Corridor Boundaries - Page 10 of 17





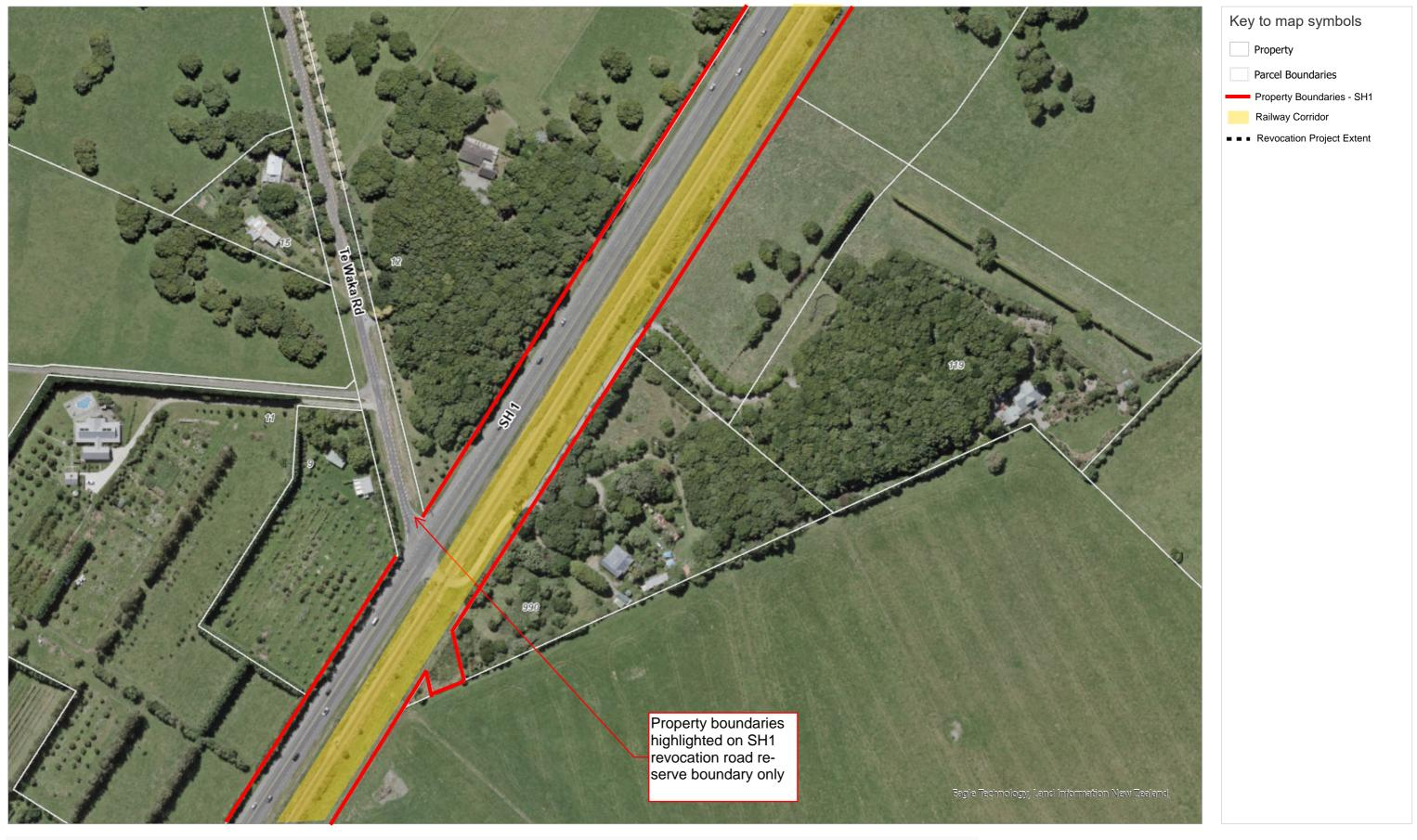
Peka Peka to Ōtaki Revocation Corridor Boundaries - Page 11 of 17

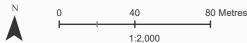




Peka Peka to Ōtaki Revocation Corridor Boundaries - Page 12 of 17







Peka Peka to Ōtaki Revocation Corridor Boundaries - Page 13 of 17

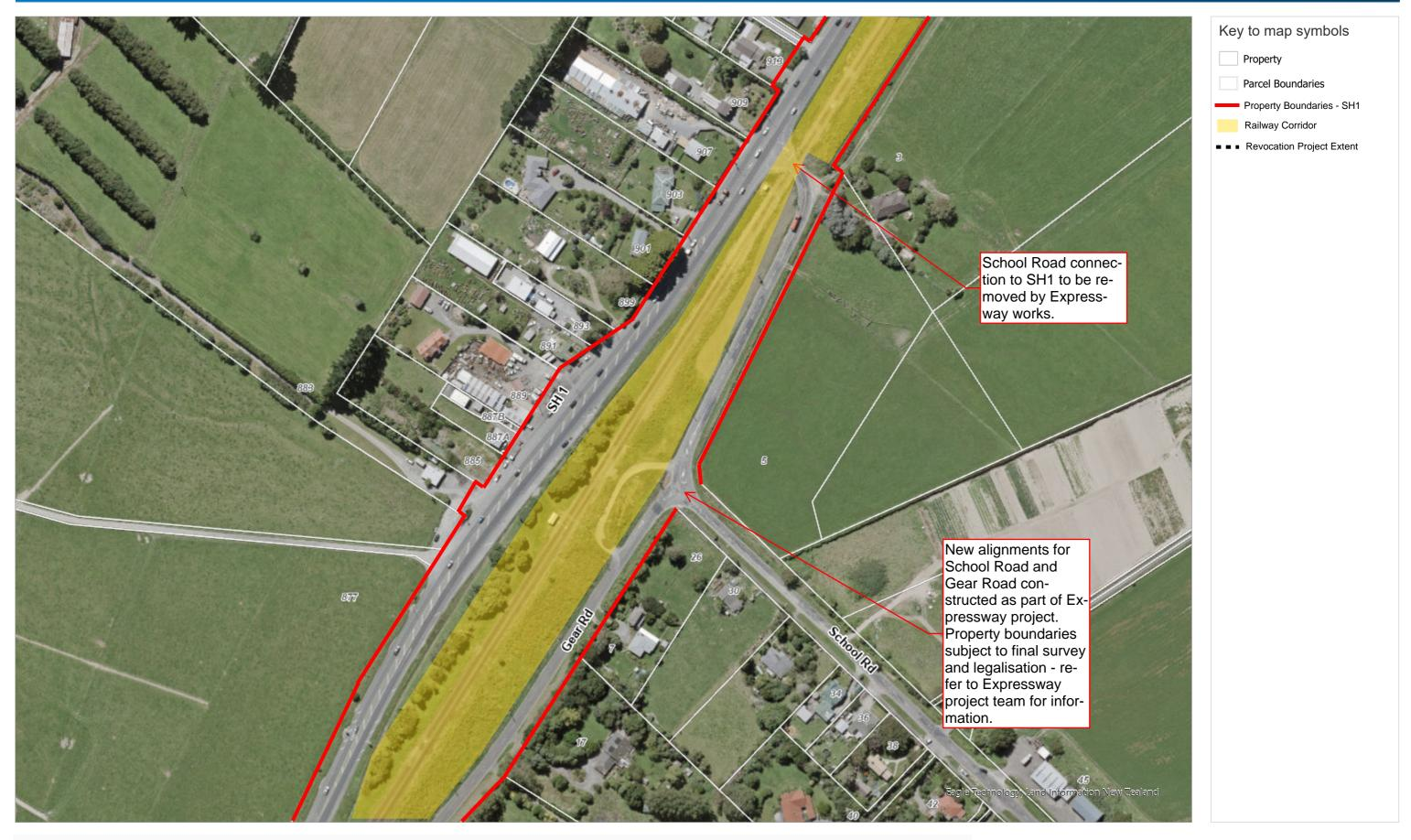




80 Metres

Peka Peka to Ōtaki Revocation Corridor Boundaries - Page 14 of 17





Peka Peka to Ōtaki Revocation Corridor Boundaries - Page 15 of 17





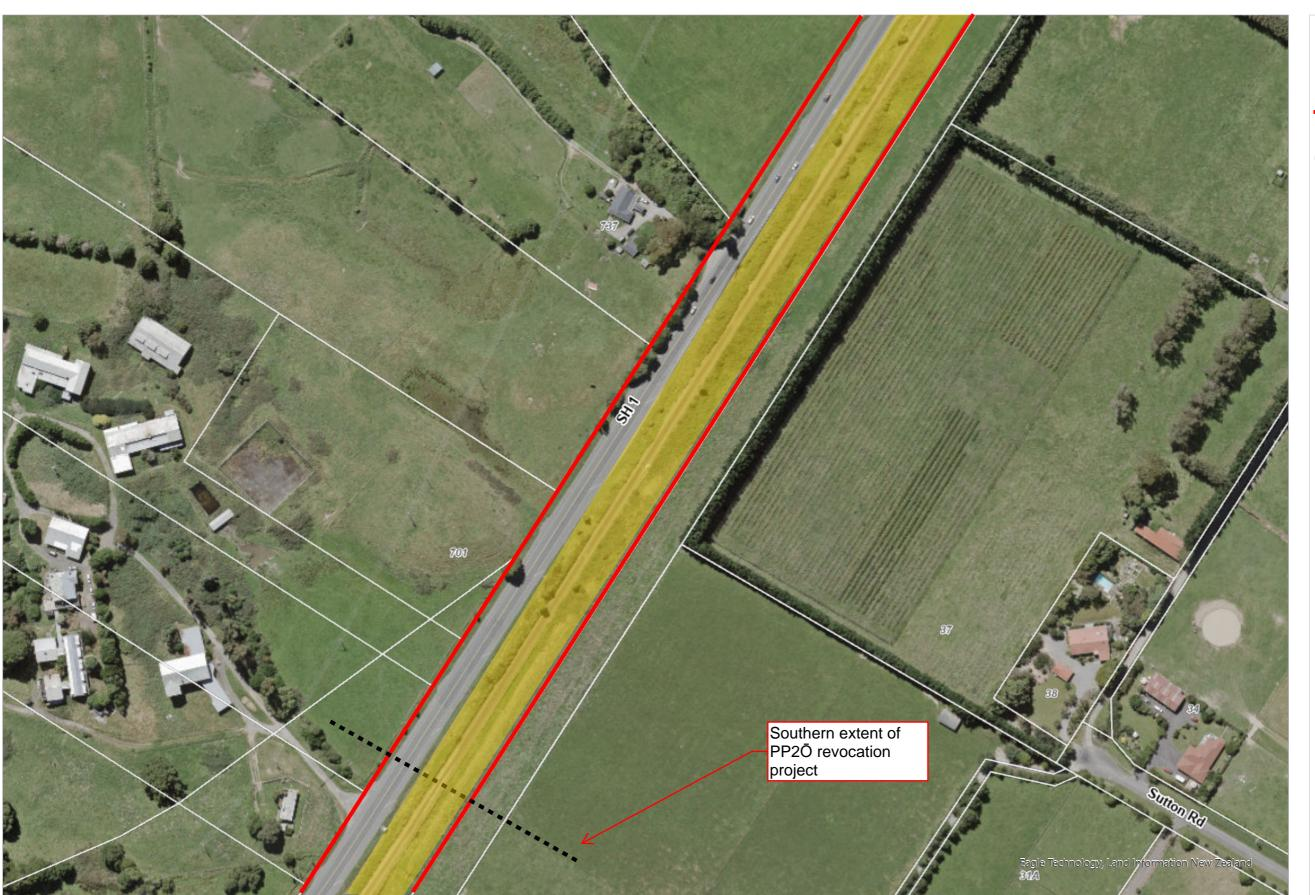
Peka Peka to Ōtaki Revocation Corridor Boundaries - Page 16 of 17





Peka Peka to Ōtaki Revocation Corridor Boundaries - Page 17 of 17





Key to map symbols

Property

Parcel Boundaries

Property Boundaries - SH1

Railway Corridor

■ ■ ■ Revocation Project Extent

Note: PP2Ō Expressway project extends south of this revocation extent. The new Local Access Road has been constructed and is open to traffic between this revocation extent and south of Te Hapua Road. The Expressway alignment construction will remove the section of what is currently SH1 south of this revocation extent. Property boundaries for the Expressway project are subject to final survey and legalisation - refer to Expressway project team for information.